ERY AS YOU'VE NEVER SEEN IT BEFORE

DK



Senior Editor Jenny Sich Senior Art Editor Stefan Podhorodecki Editors Kelsie Besaw, Annie Moss, Vicky Richards, Anna Streiffert Limerick Art Editors Mik Gates, Renata Latipova, Gregory McCarthy, Lynne Moulding, Rob Perry Jacket Design Development Manager Sophia MTT Jacket Designer Tanya Mehrotra Production Editor Robert Dunn Production Controller Sian Cheung Managing Editor Francesca Baines Managing Art Editor Philip Letsu Publisher Andrew Macintyre Associate Publishing Director Liz Wheeler Art Director Karen Self Publishing Director Jonathan Metcalf

Written by Derek Harvey, Nicola Temple, John Woodward Consultants Derek Harvey, Professor Dorrik Stow

Illustrators Andrew Beckett @ Illustration Ltd, Adam Benton, Peter Bull, Barry Croucher / The Art Agency, Jean-Michel Girard / The Art Agency, Gary Hanna, Jason Harding, Jon @ KJA, Arran Lewis, Peter Minister, Sofian Moumene, Stuart Jackson-Carter – SJC Illustration, Simon Tegg

> First published in Great Britain in 2020 by Dorling Kindersley Limited DK, One Embassy Gardens, 8 Viaduct Gardens, London SW11 7BW

> Copyright © 2020 Dorling Kindersley Limited A Penguin Random House Company 10 9 8 7 6 5 4 3 2 1 001 - 316688 - Aug/2020

All rights reserved. No part of this publication may be reproduced, stored in or introduced into a retrieval system, or transmitted, in any form, or by any means (electronic, mechanical, photocopying, recording, or otherwise), without the prior written permission of the copyright owner.

> A CIP catalogue record for this book is available from the British Library. ISBN: 978-0-2414-1288-6

> > Printed and bound in Dubai

FOR THE CURIOUS www.dk.com

# EX KNOWLEDGE ENCYCLOPEDIA OCCEFA



# CONTENTS

# **OCEAN SCIENCE**

# 🗿 OCEAN WATERS

	-
How Earth's oceans formed	10
How ocean life evolved	14
The ocean floor	16
Volcanic islands	18
The Seychelles	20
Ocean currents	22
Waves	24
Tropical cyclone	26
Tides	28

8

# **OPEN OCEAN**

THE OPEN OCEAN	32
Food chains	34
A drop in the ocean	36
Giant manta ray	38
Purple-striped jellyfish	40
Soft-bodied animals	42
Box jellyfish	44
Great barracuda	46
Fish of the open ocean	48
Short-beaked common dolphin	50
Cetaceans	52
Wandering albatross	54
Sargasso Sea	56
Twilight zone	58
Giants of the deep	60
Midnight zone	62
Hydrothermal vents	64
Exploring the ocean	66
Migration	68

# **SHALLOW SEAS**

0	SUNLIT SEAS Kelp forest Seagrass meadow Common cuttlefish Molluscs	<b>72</b> 74 76 78 80
		the second
	Peacock mantis shrimp Crustaceans Horseshoe crab	82 84 86
	Flowery flounder Seabed fish Great hammerhead Sharks	88 90 92 94
	Sardine run Coral reef Cleaner wrasse	96 98 100
	Reef life Close neighbours Shipwreck	102 104 106
	The second s	A A A A A A A A A A A A A A A A A A A

# **SEASHORES**

6	SHORES	110
	Rock pool	112
	Coastal erosion	114
	Wave power	116
	Sandy shore	118
	Coastal crabs	120
	Green sea turtle	122
	Mangrove forest	124
	Mudflat	126
	Estuary	128
	Seabird colony	130
	Coastal birds	132

# **OCEANS AND US**

HUMAN IMPACT	164
Oil rig	166
Wind power	168
Fish farming	170
Fishing trawler	172
Stilt fishing	174
Ships	176
Pollution	178
Plastic pollution	180
Climate change	182
Ocean watch	184

# **POLAR OCEANS**


D ICY WATERS	136
Sea ice	138
Under the ice	140
Life in the cold	142
Blue whale	144
Narwhal	146
Orca	148
Walrus	150
Seals No.	152
Ice hunters	154
Penguins	156
Polar seabirds	158
Sleek swimmer	160
D 5.2	°
	• , O
0 0 0 0 0 0 0 0 0 0 0 0 0 0 0 0 0 0 0	
	0.0 0.0
	00°°00


# **OCEAN MAPS**

GLOBAL OCEAN	188
Arctic Ocean	190
Atlantic Ocean	192
Indian Ocean	194
Pacific Ocean	196
Southern Ocean	198
Glossary	200
Index	204
Acknowledgements	208


## Scales and sizes

The data box for each animal includes a scale drawing to indicate its size. These are based on the height of an average adult human male and the hand and thumb tip shown below. The sizes given in this book are **typical maximums**. Unless otherwise stated, the sizes given are the length of the animal, from the front of the head or tip of the beak, to the rear of the body – or tip of the tail or tentacles, where the animal has these. Some animals have shapes that mean width is a more useful measurement than length, so this is given instead.









# **OCEAN SCIENCE**

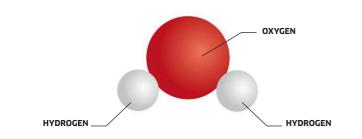
Earth's oceans are almost as old as the planet itself. Formed more than four billion years ago, they have been evolving ever since. Their waters are constantly on the move – flowing in currents around the globe, pulled in a daily cycle of tides, and rising and falling as waves that crash on the shores.

# **OCEAN** WATERS

The vast majority of the planet's water is contained within the oceans, filling these huge basins up to several kilometres deep. Ocean water is salty in contrast with the fresh water found in rivers and lakes - and varies in temperature around the globe. from the balmy tropics to the freezing poles. Water continually moves between the oceans, air, and land, in the global water cycle.

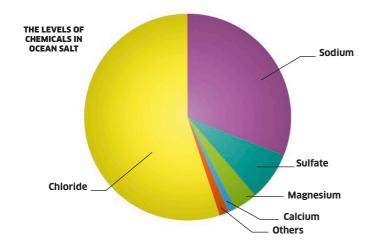
# WHAT IS WATER?

Water is made up of molecules far too small to see, even with the most powerful microscope. There are more than a thousand million trillion of them in a single drop. Each molecule of water is made up of a single oxygen atom and two hydrogen atoms joined by strong chemical bonds.



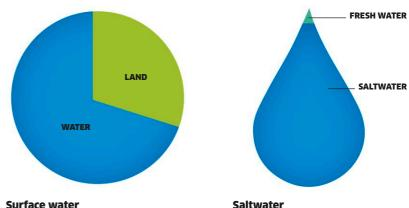
#### **SALTY WATER** 0

On average ocean water contains about 35g (1.2 oz) of salt in every litre (2 pints). This salt is made up of a mixture of chemicals. More than 80 per cent of salt is made up of just two types of chemical called sodium and chloride. These make up sodium chloride - the salt we use for flavouring food. But ocean salt also contains other chemicals. in smaller amounts.



# **HOW MUCH WATER?**

Seen from space, Earth's vast expanses of water give it its nickname - the blue planet. More than 1.3 billion cubic km (300 million cubic miles) of salty water covers most of Earth's surface. The average ocean basin extends to depths of around 6 km (3.7 miles) in depth. Compared to this, all other water sources, such as rivers, lakes, and inland seas, only hold verv small amounts.



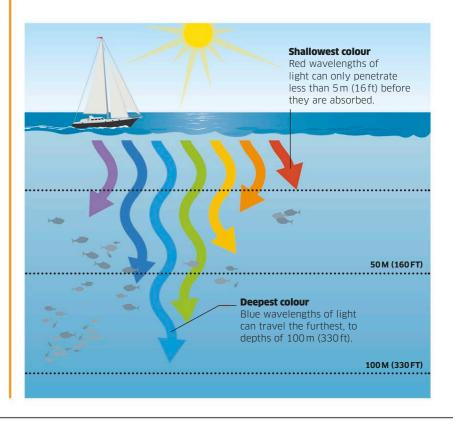
More than 70 per cent of Farth's surface is covered by water. If all the water on Earth's surface was put together, it would dominate the globe.

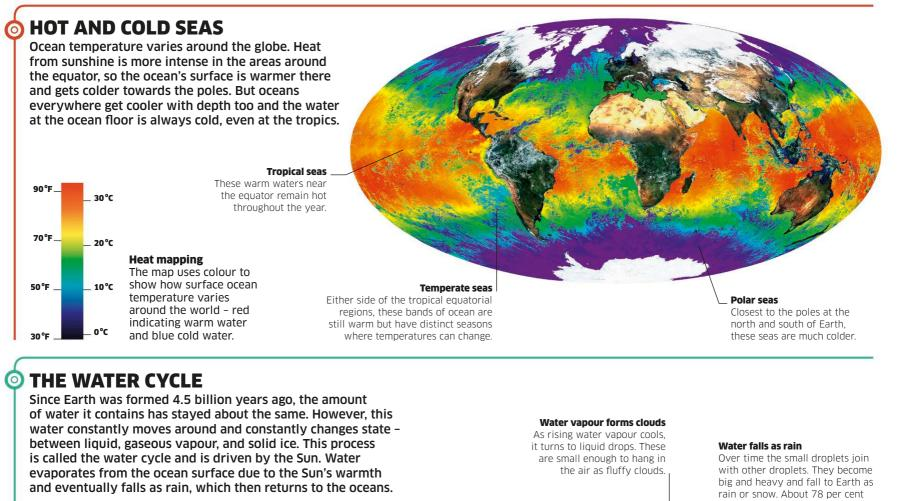
#### Saltwater

97 per cent of the planet's water is the salty water in the oceans. The remaining 3 per cent includes the fresh water in ice, under the ground, and in lakes and rivers.

# WHY IS THE OCEAN BLUE?

Water is colourless and transparent, so sunlight can penetrate through it. But the sunlight we perceive as white is actually a mixture of all the different colours of the rainbow. Each colour can penetrate to different depths. Blue light can get much deeper than the others, travelling down to 100 m (330 ft), which is why the sunlit part of the ocean appears blue. But below this, no light can penetrate, so at deeper depths the ocean looks dark.





Water evaporates from rivers and lakes on land as well as the oceans

of this precipitation happens over the oceans, but some falls on land.

The Sun's heat warms the ocean water, making some of it change state into a gas (water vapour) a process called evaporation.

#### Water flows into the ocean

Water that falls onto the land will eventually make its way back to the oceans, either running into rivers or seeping into the soil and through the rocks.

#### ocean science • HOW EARTH'S OCEANS FORMED 10

Billions of years ago, the oceans had bigger tides, as the Moon was much closer to Earth.

Molten surface

Hot molten rock flowed in huge streams before Earth's surface turned completely solid.

**Shifting layers** Lighter rock floated to the surface, while heavier metals sank to form Earth's core.

#### 4.54 billion years ago

Earth was formed as pieces of space rock and ice smashed together and gravity pulled these into a spherical planet. The energy of their collisions made conditions very hot, so much of early Earth's surface was covered with molten lava. Gases spewed out from volcanoes formed a layer around the planet that made up its atmosphere.

#### Craters In this period the planet was bombarded with asteroids, leaving craters on the surface. Some theories suggest that much of Earth's water could have come from comet impacts.

# **How Earth's** oceans formed

Over billions of years Earth's oceans have changed with our evolving planet, as seafloors shift, coastlines drift, and continents move around and break up.

The story of the oceans began when Earth was formed more than 4.5 billion years ago from colliding lumps of space rock and ice smashing together. In these fiery beginnings, ice turned to vapour and then condensed into liquid water as the newly formed planet began to cool. Rain fell and flooded the land, creating the very first seas. These early oceans would change many times over the next few billion years - growing and shrinking around new landmasses, and even freezing over when ice engulfed the globe.

### 4.4 billion years ago

**2** As Earth cooled, the molten rock on the surface hardened into a crust. Then water vapour condensed from the atmosphere and began to fall as torrential rain. This filled the crust's rocky basins to create the very first bodies of water the forerunners of the oceans today. Lighter rock settled on top of the ocean floor to become the first continents.

The first single-celled life evolved 4 billion years ago, most likely in the oceans.

#### ice caps

Near the North and South poles, large areas of land were covered with ice called ice caps. However, oceans and land near the equator may have remained unfrozen.

**Drifting clouds** Water-vapour-filled clouds hung in the atmosphere, like those over present-day Earth.

**3 2.3 billion years ago** Soon after water appeared on the planet, life evolved. Some of these simple organisms used energy from sunlight to make food from carbon dioxide. As levels of carbon dioxide dropped in the atmosphere, the temperature dropped too – freezing the occaps and plunging Earth into two ice oceans and plunging Earth into two ice ages – one after the other – that together lasted for nearly 100 million years.

#### ocean science • HOW EARTH'S OCEANS FORMED 12

million years old - the age 200 of the oldest ocean floor.

Giant landmasses Pangaea extended all the

way from the North Pole to the South Pole.

#### **Global ocean**

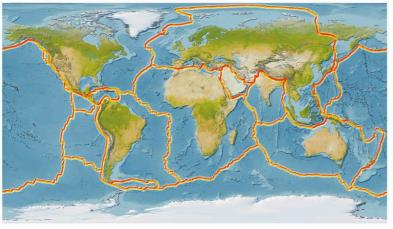
A single global prehistoric ocean, called Panthalassa, surrounded the supercontinent of Pangaea.

#### 250 million years ago

4 For billions of years after the planet's surface hardened, Earth's crust (the solid top layer) moved around, changing the geography of oceans and continents. 250 million years ago all the land was joined into a supercontinent called Pangaea. At this time, complex plants and animals were thriving, but disappearing coastlines, baking temperatures, volcanic eruptions, and changing ocean chemistry triggered a devastating mass extinction.

#### **Tectonic plates**

Earth's hard rocky crust broke into pieces soon after it was formed, like the shattered shell of a hard-boiled egg. These pieces are called tectonic plates. The movement of hot heavy rock below the plates moves them around, causing the seas and continents to shift.



A MAP OF THE WORLD'S TECTONIC PLATES TODAY

Early Atlantic Ocean New oceans were formed as continents moved away from each other, such as the Atlantic between South America and Africa.

150 million years ago

**5** 100 million years after the Pangaea mass extinction, life had recovered and was flourishing, and the oceans were filled with giant reptiles. Continents were splitting up, creating more seas and adding to the extent of the planet's coastlines. This provided more habitats for marine life, such as coral reefs.

The tectonic plate movements that cause continents to shift happen incredibly slowly - about as fast as a fingernail grows.



Tethys Ocean When Pangaea separated into northern and southern continents, a prehistoric ocean - the Tethys Ocean - opened up between them.

#### **Mediterranean Sea**

Today's Mediterranean Sea is all that remains of the prehistoric Tethys Ocean, which shrank in size as the continents moved to the positions they hold today.

#### **Modern-day Earth**

**6** As the continents moved to their current positions, they opened up the five modern oceans: the Atlantic, Indian, and Pacific straddling the equator, and the ice-covered Arctic and Southern oceans around the poles. Today's oceans are still slowly changing, but human activity now also affects them – impacting sea levels and causing threats to ocean life.

### Widening waters

The Atlantic Ocean continues to open wider even today, as new seafloor is created between America, Europe, and Africa as these continents slowly shift away from each other.

# How ocean life evolved

Billions of years ago, Earth's oceans were the birthplace of all the planet's life, which has been evolving ever since – from simple, tiny organisms to giant fish and mammals.

The oceans' first life forms were microscopic creatures made up of just a single cell. But from these simple ancestors came spectacular diversity, as organisms gradually changed by evolution over millions of generations, producing some of the biggest and most impressive animals ever to have lived on Earth. As landmasses and oceans moved and conditions on the planet changed, ocean life changed too. Many of the animals that lived in prehistoric seas were vastly different from those we know today.

### **Chapters in animal evolution**


Complex animal life has lived in the oceans for at least half a billion years, since an event called the Cambrian explosion, when many familiar animal groups evolved. Over hundreds of millions of years, descendants of these early creatures evolved into fast-swimming fish, giant reptiles, and filter-feeding whales. All these animals developed new adaptations to help them in their underwater lives, resulting in the huge variety of creatures in the oceans today.

#### Anomalocaris

A distant relative of shrimp, this creature was the biggest known predator of the Cambrian period.

#### Plourdosteus

Placoderms, such as *Plourdosteus*, were fish with skin protected by an armour of bone.



### Simple life

Life is thought to have first appeared in the oceans 4 billion years ago, in the form of simple cells. The first ocean animals appeared much later, with fossils found from around 570 million years ago. Living mainly on the seabed, these Precambrian creatures had soft bodies often round and symmetrical or leaf-like in shape.

#### Funisia

Some animals living in the Precambrian period were so unlike those living today that scientists struggle to classify them. This *Funisia* might have been related to sponges or anemones.

#### Explosion of life

Around 545 million years ago, a diverse range of animals emerged in a period called the Cambrian explosion. These included the ancestors of many modern animal groups, and many were small creatures with hard shells. Most lived on the seabed, but some swam in open water.

#### Ottoia

This creature had a mouth with hooks that it probably used to grab other seafloor animals as prey – like some predatory worms today. **3** Age of the fish Around 400 million years ago, the oceans were teeming with many different types of fish. Armoured prehistoric fish called placoderms had strong biting jaws and were some of the most ferocious predators of their day.

per cent - the proportion of ocean species that went extinct with the dinosaurs 66 million years ago.

#### **Evidence of prehistoric life**

We know about the kinds of animals that lived in the prehistoric past from fossils. These are the traces or remains of their bodies left in rocks. By studying the rocks surrounding a fossil, scientists can estimate the fossil's age and determine how different kinds of animals came and went over the history of life on Earth.



#### **Cast fossils**

Many fossils that formed in prehistoric seas came from ammonites. These creatures left impressions on the seabed, which then fossilized and preserved their shape. Ammonites were related to squid and octopus, but lived in hard coiled shells.



### **Hard fossils**

Sharks have a skeleton made from rubbery cartilage, which is more likely to rot away than bone. But their teeth are harder and preserve well. This *Megalodon* tooth is three times bigger than that of a great white.

#### Eusthenopteron

This fish had thick, fleshy fins and was related to animals that eventually evolved limbs for walking.

Cretoxyrhina Sharks, such as Cretoxyrhina, evolved a skeleton made from light, buoyant cartilage, making them a top ocean predator.

#### Toxochelys

Giant turtles appeared around the time of the dinosaurs. They descended from land-dwelling animals.

Acrophoca Some groups of land mammals evolved into new ocean-going forms. The first seals, such as Acrophoca. descended from dog-like carnivores.

#### Piscobalaena

This prehistoric whale fed using baleen - hairy strips for filtering plankton. These whales grew huge to get bigger mouthfuls of plankton.



#### Pterygotus

This large meat-eating creature was a prehistoric ocean relative of scorpions and spiders. It had strong claws for grasping prey.

### Age of the reptiles

4 By 100 million years ago, during the Cretaceous period, plants and giant animals were thriving on land. This was the time of the dinosaurs, and many of their distant reptilian cousins - including giant plesiosaurs, mosasaurs, and turtles - lived in the ocean.

#### Tvlosaurus

One of the biggest ocean reptiles, Tylosaurus could grow up to 14 m (46 ft) long. It was a mosasaur a distant prehistoric cousin of snakes.

#### Age of the mammals

**5** Age of the manimum After giant reptiles were wiped out in a mass extinction 66 million years ago, mammals ruled on land. Some of these then evolved in the oceans to become the first whales. Their huge size might have helped defend against giant sharks, which were the new super predators of the deep.

#### Megalodon

This super predator was a giant relative of today's great white shark. Because most of its fossil evidence comes from teeth, nobody is sure how big it grew, but estimates range from 10 m (33ft) to 18m (59ft) long.

#### ocean science • THE OCEAN FLOOR 16

km (40,400 miles) - the length of the Mid-Ocean ridge 65.000 system that stretches through all the world's oceans.

**Island** arc

new islands.

Along an ocean trench,

clusters of volcanoes

form, some of which rise up to become

Submarine canyon

When sediment flows

off the continental shelf,

deep canyons may form.

# **Continental shelf**

Home to shallower waters the continental shelf is the submerged edge of a piece of continental crust.

#### **Continental slope**

This steep slope stretches down towards the ocean plain.

> **Continental rise** A gentler slope, piled high

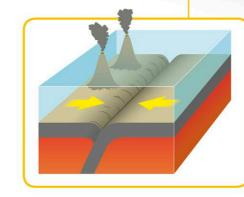
with sediment, marks the foot of the continental slope. It lies above the transition between continental and oceanic crust.

#### Lithosphere The lithosphere is Earth's rigid

outer shell. It is made up of the brittle outer crust and the solid uppermost part of the mantle.

#### **Ocean trenches**

These deep valley-like trenches in the ocean floor can reach incredible depths. This one has been formed by two oceanic plates colliding



#### Abyssal plain The flat regions of the ocean floor

are known as the abyssal plain.

#### How trenches form

When plates push together, one slides below the other a process called subduction and a deep trench forms in the ocean floor. Magma pushing upwards from the mantle causes a volcanic island arc to form on the upper plate.

# The ocean floor

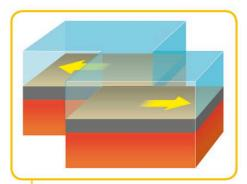
An ocean is a giant rocky basin filled with water, but its sides and bottom are not smooth and even. Mountains, volcanoes, and deep trenches all mark the ocean floor.

The shallow coastal seas around the edges of the continents are where most life that we know of is concentrated. But most of the ocean floor is at least 20 times deeper. Made of dense oceanic crust, it is covered in a deep layer of mud and ooze. Many of the features of the deep ocean floor are caused by the slow movements of Earth's tectonic plates.

17

### Features of the floor

Tectonic plates are made up of 100-km-(60-mile-) thick slabs of hard rock, known as the lithosphere, and move around on semi-molten rock that is part of a layer called the mantle. When plates meet they interact in different ways, causing parts of the ocean floor to sink down into deep trenches and new floor to rise up into underwater mountain ranges called ridges. Through these processes, ocean floor is constantly being created and destroyed.

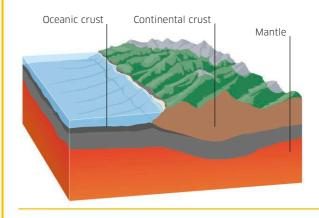


#### Shifting plates

Where plates grind past one another, they form massive gashes in Earth's crust called faults. These are very common at ridges. Sudden movement along these faults causes earthquakes.

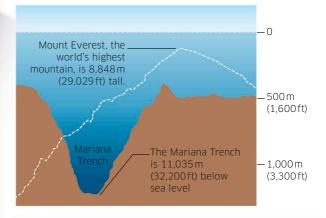
### **Types of crust**

Earth's surface crust varies in thickness between continental crust, which makes up the land, and oceanic crust, which forms the seafloor. Continental crust is thicker but made of lighter rock so it rises higher to form continents, while the thinner heavier oceanic crust sinks to form ocean basins.




### **Mariana Trench**

The trenches formed by the subduction of oceanic crust mark the deepest parts of the world's oceans. Deepest of all is the Mariana Trench in the Pacific, which plunges 11 km (7 miles) below the surface – more than twice the average depth of the deep ocean plain. If the world's highest mountain, Mount Everest, was placed inside the Mariana Trench, its peak would not reach the water's surface.



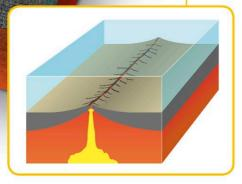
### **Mapping the ocean**

Scientists study the seafloor using sonar. They use ships to send pulses of sound down to the bottom and calculate the depth from the time it takes to receive the echo. These measurements are used to draw maps that show depth variations.



Ocean ridges These underwater mountain ranges consist of many raised rocky peaks.

How ridges form When plates move away from each other, molten volcanic rock rises up through Earth's crust to fill the gap. It flows up and spreads outwards to harden into pointed ridges of new crust.



### **Island chain**

The hard outer layer of Earth – made up of its brittle crust and the topmost part of the thick mantle layer – is called the lithosphere and moves over the hot, moving mantle below. As it moves over a particularly fiery hotspot in the mantle, the molten rock pushing to the surface creates a chain of cone-shaped islands. Over millions of years, each island ages, cools, and sinks as the crust carries it further away from the hotspot where it was born.

#### **Rising magma**

When the rock of the crust and the mantle melts, it expands and pushes upwards as liquid magma. Molten rock that erupts at the surface is called lava.

#### Active volcano

As the plume from the hotspot rises, it melts through the crust and pushes the hot rock up, forming a volcano. Over a long period, this erupts many times, spewing lava which then solidifies to create a new-born rocky island – the youngest in the chain.

#### Thriving island

As the crust moves and carries the island away from the hotspot, the volcano becomes dormant and the land cools. The island and surrounding seas become home to a variety of wildlife.

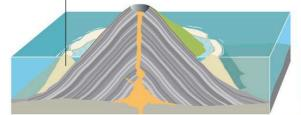
#### Plume head

When a hotspot reaches the crust, it spreads out to form a plume head.

#### **Coral atolls**

The rims of tropical oceanic islands – where the warm waters are bathed in sunlight – are perfect places for coral reefs (see pp.98–99) to grow, even as the island sinks below the water's surface.

Coral grows around the shore of the island



**1** Fringing reef Coral initially starts to grow on the rocky sides of the island around its coastline, in a formation called a fringing reef.

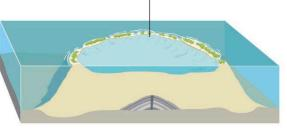


molten rock that forms in one part of Earth's mantle.

Coral continues to build up as the island sinks



**2 Barrier reef** As the reef grows bigger and the island gets eroded, a barrier reef is formed – a reef separated from the island by a deep channel. A ring of coral remains



**3** Atoll When the island disappears beneath the ocean, it leaves a ring of reef called a coral atoll, with a lagoon in the middle. **Coastal communities** 

The coral reefs that grow around

the island's coastline become an important habitat for ocean life.

**Shrinking island** 

rock erodes. The action of

Over time the island's

wind, rain, and waves wears its surface away, making it smaller and flatter.

# **Volcanic islands**

At many points across Earth's vast oceans, volcanoes erupt from the ocean floor as enormous cones of rock. These cones can rise so high that they breach the water surface as islands.

Measured from their base on the seabed, these oceanic islands are the tallest mountainous peaks on Earth, with the biggest – Mauna Kea – more than 1,000 m (3,300 ft) higher than Mount Everest. They form over hotspots: places where plumes of molten rock break through the ocean floor.

#### **Sheltered lagoon**

As it is eroded, the island begins to collapse in the centre, creating a new body of water separated . from the ocean – a lagoon. **4 Seamount** Eventually, the top of the island becomes so worn it disappears beneath the ocean surface. The underwater peak that remains is called a seamount and will continue to be eroded over time.

#### Lithosphere The uppermost part of the mantle makes up the lithosphere along with the crust.

19

## Hot mantle

The mantle is the layer of Earth that lies between the crust at the surface and the core at the centre. This part of the mantle, just below the lithosphere, is made of hot, moving rock.

#### Oceanic crust

This layer - never more than 10km (6 miles) thick - is harder than the denser mantle below. It is much thinner than continental crust.

#### Shifting plates

Heat currents in the mantle drag the lithosphere along away from the hotspot. It moves several centimetres across the mantle surface each year.

The world's current most active volcano is **Kilauea, which sits over a hotspot near Hawaii**. It erupted nonstop from 1983 to 2018.

# **The Seychelles**

Unlike island chains formed by underwater hotspots, the islands of the Seychelles in the Indian Ocean are the broken-up pieces of an ancient supercontinent.

The Seychelles are a group of 115 islands that lie off the East Coast of Africa. But they used to be part of a giant landmass that broke apart millions of years ago, at the time of the dinosaurs, leaving fragments of land scattered between Madagascar and India. These fragments wore down to become small islands of grey granite rock covered in lush greenery and home to a diverse range of life. The Seychelles also include some coral islands with distinctive white sandy beaches.



#### Sinking water

When warm tropical water in the global conveyor reaches the colder seas of the North Atlantic, some of the water gets denser and heavier and sinks downward. This deepwater current travels all the way down the Atlantic Ocean.

#### Gyres

As winds blow across the water, they are deflected by the spinning Earth. This makes them veer in one direction, forming rotating circular patterns called gyres.

> Most currents generated by \_ wind extend no more than 50m (164ft) below the surface

# **Ocean currents**

The ocean's waters are constantly on the move, churned about by swirling currents that not only spread nutrients and oxygen but also affect the climate of the planet.

Wind blowing against the ocean surface over great distances pushes warm water from the tropics to cooler places, while chilly water from the poles eventually returns to replace it – much of it flowing deep along the ocean bed to get there. By cycling water in this way, the ocean currents help to stop climates around the world from getting too hot or too cold. This is because the temperature of ocean water affects the air above it. Air warmed or cooled by the oceans moves across the land, regulating the temperature and climate of the whole globe.

#### **Global currents**

Ocean water moves in surface currents and deepwater currents. Surface currents are driven by the wind pushing against the water. The position of the continents and spinning of the Earth determine their direction, creating circling patterns called gyres. At the same time, deepwater currents circulate water between the surface and the seabed, as cold dense water sinks and moves to warmer regions. This network is called the global conveyor.

#### Key

Cold surface currents Warm surface currents



Chilled water from the Atlantic is joined by more cold water from the Southern Ocean

#### \_ Gulf Stream

This fast-flowing current is one of the strongest in the world. It brings warm water up to northern Europe and is responsible for its mild climate.

Newly warm waters circulate . around the globe

#### Rising water

In the North Pacific, and in the Indian Ocean, the cold deep water warms and rises upwards, eventually replacing the surface water that sinks elsewhere.

Water is pushed away from the shore

Water carrying nutrients rises up

#### **Coastal upwellings**

On some parts of the coast, the movement of currents creates upwellings – nutrient-rich areas where ocean life can thrive. Winds blowing along coastlines get drawn out to sea by the spinning of the Earth and push water away from the land. Deeper water rises up to replace it, bringing up nutrients from the seabed that sustain abundant coastal plankton and other animals.

Wind blows out to sea

- The global ocean conveyor splits into two branches in the Southern Ocean

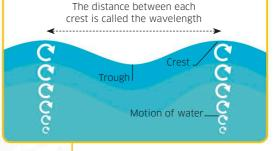
Ocean gyres always flow clockwise in the Northern Hemisphere, but **flow anticlockwise** in the Southern Hemisphere.

#### Structure of a wave

The water in each wave moves in a circular path, transferring energy forward. Only the wave - not the water itself - moves forward, which is why a floating object on the waves bobs up and down in one place. The top of each wave is called a crest and the dip between two crests is a trough.

### Fetch

The area the winds blow across is called the fetch. The size of this area, as well as the strength of the winds and how long they blow for, determines how big the waves will be.



Wave crest

a and

Ripples 🚽

Waves begin as gentle ripples on the ocean surface, caused by wind. These are very small and close together, like the ripples seen on ponds and smaller bodies of water.

Growing bigger As more wind blows, the waves get bigger and gain more energy. The water in them moves in a circular path. This movement extends below the surface to a point called the wave base.

### **Breaking waves**

Waves form out in the open ocean. They are visible as moving patterns of water on the surface, but their motion goes much deeper. As waves move towards a coastline, they become higher and more tightly bunched together. Eventually, the bottom of each wave hits the seabed and stops, but the top races on and spills over, making the wave break on the shore.

# Wave base

Waves travel 🗧 The waves continue to grow, becoming larger and further apart. They roll across the ocean towards shorelines.

#### Approaching the shore

4

In shallower water, waves get squashed up and closer together. As the wave base hits the seabed, it becomes slower than the crest, causing the waves to lean forward.

#### Waves break

As waves get closer 🗦 to the shore, the crest of each wave becomes unstable and eventually topples forward - forming a wave called a breaker.

# Waves

agac

Ocean waves can be powerful forces - reaching towering heights, travelling incredible distances, and eventually crashing down onto land when they reach the shore.

Waves are caused by wind that pushes against the ocean, creating ripples that grow bigger as more air blows across the surface. Once generated, waves can cover vast distances while only losing very little of their energy. They eventually break on shorelines - perhaps thousands of kilometres from where they began.



Waves grow higher as they travel, meaning the very highest ones have travelled great distances across the ocean.

#### Windsurfer In some sports, such as

surfing and windsurfing, participants ride the waves, using the energy of the waves to propel themselves forwards.



#### **Rogue waves**

Waves out in the open ocean can also reach huge heights. When strong winds cause two swells to come together, this rare event creates unusually big "rogue waves" that can throw ships around wildly, and in some cases even sink them.

**Breaking wave** 

The breaking wave pushes water onto the shore into a region called the surf zone.

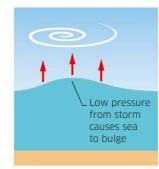


#### Swash and backwash

After a wave breaks on land, water rushes up the beach. This is called the swash. The water then runs back into the ocean pulled by gravity. This is called the backwash.

#### ocean science • TROPICAL CYCLONE 26

days - the duration of Hurricane John - the longest sustained cyclone on record, which formed in 1994







#### **Storm surges**

Low pressure in an ocean storm not only draws in air, but it also sucks on the water so the ocean bulges upwards in a storm surge. As winds push this bulge towards the shore, tides and waves become higher than normal, flooding the land with the rising water.

# Tropical cyclone

Some of the worst weather happens over the oceans. Huge spiralling storms - called tropical cyclones - form far out to sea, and when they sweep over the land, torrential rain and gales often devastate anything in their path.

These extreme weather events are often seasonal, occurring at different times around the world. Storms over the ocean sometimes affect the land, causing surges of water that rush onto the shore. Earthquakes on the seabed can also generate another ocean hazard - enormous waves called tsunamis that flow far inland to cause destructive floods.

Ascending warm air Air heated by warm ocean water rises upwards through the storm.

**Descending cool air** Colder air sinks back down between the cloud bands to the ocean surface.

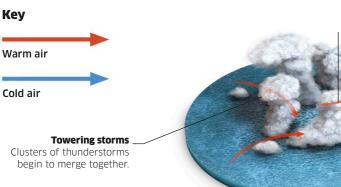


(38 and 75 mph).

#### Growth of a cyclone

Kev

Heavy storm clouds can form over the warm oceans of the tropics. As more moist air gets sucked upwards through the storm, winds start to circle. This is a tropical cyclone - a spinning storm that is known as a hurricane when over the Caribbean and a typhoon over southeast Asia.



Warm, moist air is pulled in

#### Storms get bigger

Let The rising moisture-filled air leaves a pocket of low pressure underneath, called a depression. More moist air rushes into this pocket from the surrounding higherpressure air. This makes the storm clouds grow and merge together.

#### Storms start to spin

The rotation of the Earth helps to make the winds spin and they begin to form a large spiralling pattern. The clouds become taller and the winds faster. The storm system is now called a cyclone meaning it revolves.



#### Storm clouds form

High temperatures in tropical oceans make lots of water evaporate from the ocean, filling the air with moist vapour. As warm air rises it carries the vapour with it, which forms storm clouds, and falls as rain.

Measuring 2,220 km (1,380 miles) across, the Pacific storm Typhoon Tip was the largest cyclone ever recorded anywhere in the world.

#### Eye of the storm

The centre, or the eye, of the storm is calm and cloud free. Cool air sinks and warm air rises around it.

#### Monster cyclone

4 Building pressure pushes clouds further out from the centre, making the cyclone expand. The rising moist air forms spiralling bands of rain clouds delivering torrential rain. Between the bands cooler, drier air sinks to replace the air rising up.

#### Surface winds

Winds spiral round into the storm. They are stronger the closer they are to the centre of the cyclone.

# **Bands of cloud**

Rising warm air creates long, spiralling bands of rain clouds inside the hurricane.

**Giant waves** 

As the waves

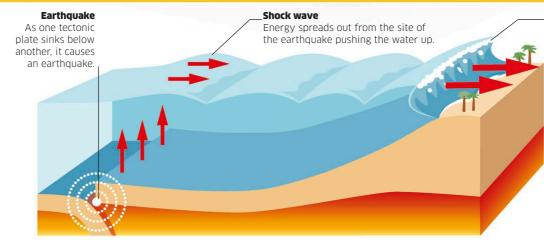
move towards

the shore, they

become bigger.

#### **Tsunamis**

Another deadly ocean phenomenon, tsunamis are large waves that can be caused by deep-sea earthquakes rather than storms. These earthquakes occur when the seafloor moves suddenly, such as when two plates of Earth's crust scrape against one another. A shock wave spreads out from this site, pushing the water and generating giant waves. As these travel towards coastlines they reach great heights and can crash down on shores to wreak destruction.



Australian ibis Birds use their long beaks to pick up

invertebrate food.

# **Tides**

## Along shorelines all around the world the ocean's tides make water levels rise and fall in a daily cycle.

The tides mean that a spot on the shore can be high and dry one moment, but submerged under deep water just a few hours later. In most places there are roughly two high tides and two low tides in every 24-hour day. The cause lies far beyond our planet - the Moon and the Sun influence Earth's oceans with the strength of their gravity.

### Life between the tides

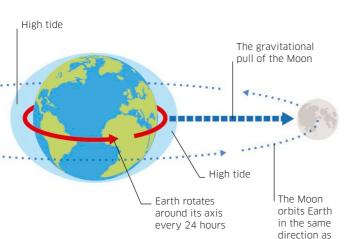
Barnacles

Water levels rise and fall with the tides everywhere in the oceans. but the changing level is only noticeable where water meets land. Here, the rising tide brings a flood. so fish swim where a few hours earlier birds were walking over mud. On a typical shoreline, such as this one in eastern Australia, living things - from snails to seaweed - must survive being covered and uncovered by water.

At low tide, many ocean animals, such as the barnacles - small crustaceans related to crabs - that stick to the legs of this jetty, stop feeding and become inactive.

#### Limpets

Holding fast to the wood, these cone-shaped aquatic snails withdraw into their protective shells at low tide to stop their soft bodies drying out.



### The effect of the Moon

As Earth spins, different parts of its surface face the Moon. The Moon's gravity pulls on the ocean closest to it, which bulges outwards to create a high tide. On the opposite side of Earth, a centrifugal force caused by Earth's spin pulls water away from the Moon, creating a second bulge and a second high tide. There are roughly two tides every 24 hours.

Earth spins on its axis

Australian pelican Large birds rest on the mudflats between

fishing trips.

#### Seaweed

These large, leafy marine algae have a slimy coating that helps to keep them moist at low tide.

**Pied oystercatcher** 

Wading birds take advantage of low tide by probing the mud for worms to eat

LOW TIDE

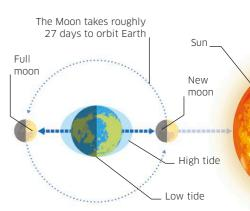
**12** hours, 25 minutes - the average time between two high tides around the world.

Silver gull Many seabirds swim as well as fly and wade, so they are adapted for wet and dry conditions.

When Earth was first formed more than 4.5 billion years ago, **the Moon was closer**, so its pull was stronger and the tides rose higher than they do today.

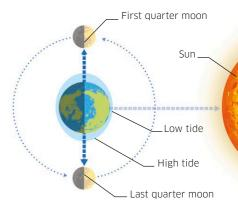
### The effect of the Sun

The Sun is further away from Earth than the Moon but is much bigger, so its gravity has a tidal effect too. When the orbiting Moon aligns with the Sun – something that happens twice a month – this makes the tides both higher and lower than usual. When the Sun and the Moon are at right angles, tides are less extreme.



#### **Extreme tides**

The biggest tides happen just after every full and new moon, when the Sun and the Moon line up with Earth, reinforcing each other's gravitational pull. These are called spring tides, from the German word *springen*, meaning "to leap".



#### **Moderate tides**

The smallest tides happen during first quarter and last quarter moons, when the Moon and the Sun are at a right angle to Earth, partly cancelling out each other's gravitational pull. These are called neap tides, meaning "lowest ebb".

#### HIGH TIDE

Seaweed The fronds of seaweed are buoyed by water, exposing them to light and helping them to make food by photosynthesis.

#### Limpets

When underwater, limpets and other ocean snails graze on algae and tiny organisms growing on rocks and wooden piles.

**Barnacles** 

Snapper

Rising waters help fish

such as snapper range

further in to the shore,

where they prey on

crabs, shrimp, and

smaller fish.

At high tide,

submerged barnacles

extend their feathery legs into the water to

catch plankton to eat.



# **OPEN OCEAN**

More than 80 per cent of the inhabitable areas of our planet is the open ocean – deeper waters away from the shallow coastal seas. From its sunlit surface to its cold, dark floor, the open ocean is home to some of the most extraordinary animals known to science.

# THE OPEN OCEAN

The majority of the ocean's water stretches beyond the coastal seas of the continental shelves, and reaches down to the deepest parts of the ocean basins – an area called the open ocean. This is the single biggest habitat on Earth and contains more living things than anywhere else on the planet. But conditions at the surface are very different from those at the bottom.

# DEPTH ZONES

The habitats of the open ocean change with depth. The surface layer – called the sunlit zone – is bright, warm, and has the most oxygen. Most ocean life lives in this layer. Beneath it, the twilight zone – dimmer, cooler, and with the lowest oxygen – extends down to 1,000 m (3,300 ft). The midnight zone is the darkest, coldest habitat, and its inhabitants are adapted to withstand its high pressures. The only deeper parts of the ocean are its deepsea trenches, which make up the hadal zone.

# **OCEAN CONDITIONS**

The surface of the ocean varies in temperature – from the warm tropics to the cold poles. But everywhere in the world, ocean conditions change dramatically with increasing depth, with temperature, pressure, and levels of light and oxygen all altering. Living things are adapted to live at different depths based on the conditions there.




#### Light

Sunlight shining on the surface is a vital part of most ocean food chains. But deeper down, light fades gradually until conditions become pitch black.



#### Pressure

The deeper you go, the more water there is pushing downwards from above, which increases the pressure. At the bottom there is enough pressure to crush a car.



#### Temperature

Heat from sunshine warms the ocean surface. But at depths of around 1,000 m (3,300 ft), little warmth penetrates, making temperatures drop steeply.



#### Oxygen

Oxygen levels peak at the surface, where it is produced by algae, then drop as animals use it in respiration, before rising as there are fewer organisms to use it in deep waters.

#### Sunlit zone 0-200 m (0-660 ft)

This layer contains vast swarms of plankton, including algae that photosynthesize to make food.

### Twilight zone

200-1,000m (660-3,300ft) Food-producing algae cannot survive at this level, but the twilight zone still contains ocean animals. These are adapted to navigate in the dim light.

#### Midnight zone 1,000 m-seabed (3,300 ft-seabed)

This layer is pitch black because no sunlight can reach it and stretches all the way down to the seabed, which can be 3,000-6,000 m (9,800-19,700 ft) deep. Very few animals live here.

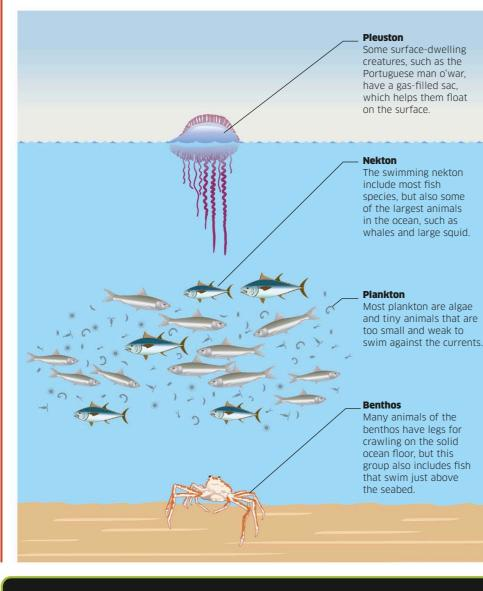
#### Hadal zone Up to 10,000 m (32,800 ft)

This zone is made up of the ocean trenches that scar the seabed. These parts of the ocean have only rarely been explored by humans, and we know little about the animals that live there.



# WHO LIVES WHERE

Life in the open ocean can be grouped according to how it gets around. The plankton (see pp.36-37) drift with the currents. Those that can swim from place to place, against the currents, are called the nekton. The benthos live right on the bottom, creeping or crawling along the seabed. A few animals, called the pleuston, live right at the surface.



# **AVOIDING DETECTION**

The open ocean can often be a difficult place for an animal to live, because there is nowhere to hide. But many animals have bodies that blend in with the open water. Clever camouflage can allow predators to get close enough to their prey to attack without being seen, but also allows vulnerable species to avoid the attention of dangerous hunters.



#### Silver and blue colouring

Many fish in the open water, such as this mackerel, have silver or blue scales, which help to camouflage them against the sunlit ocean near the surface by making their bodies highly reflective.



#### Countershading

Colouring that is darker above than below is called countershading. When viewed from below, the lighter underside blends in with the sunlit surface. When seen from above the top side matches the darker deep waters.



#### **Counter-illumination**

Some animals can produce tiny patches of light on the underside of their bodies. These make them blend in with the sunlit surface when viewed from below.

# 💿 LIFE ON THE OCEAN FLOOR

The bottom of the ocean is the least explored and least understood habitat on Earth. Most of the animals that live here are scavengers that rely on eating the dead and waste material that sinks down from above. But some features on the ocean floor – such as hydrothermal vents (see pp.64–65) and cold seeps – can also create special conditions for organisms to make their own food.

Marine snow

Sinking particles of dead and waste matter, called marine snow, settle on the bottom and provide a source of food for scavengers.



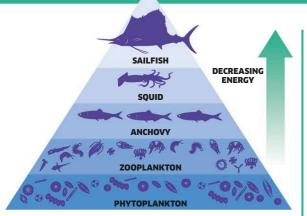
Hydrothermal vents Bacteria living around hydrothermal vents grow using energy from minerals and provide nourishment for many food chains.

Dead creatures

The enormous carcasses of dead animals such as whales can attract lots of scavengers hungry for a meal.

#### Cold seeps At these plac

At these places on the seabed methane gas erupts from the ocean floor. Some bacteria can use this to create food.



### **Pyramid of energy**

The amount of energy passing through each level of an ocean food chain can be shown as a pyramid. As the animals at each level consume those from the one below, energy is transferred upwards through the chain. However, a lot of food energy at each level is lost in waste and heat, leaving less energy to be consumed at the next level, which therefore supports fewer animals.



### Scavengers

Most of the deep ocean is too dark for photosynthesis, so the animals that live there rely on food that falls from above. Scavengers, such as this hagfish, feed on the bodies of dead animals that sink to the ocean floor.

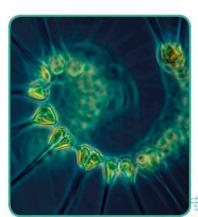
# **Food chains**

## All living things in the ocean are connected by food chains. They rely on each other for their food, and energy and nutrients pass from one species to another.

On land, food chains begin with leafy green plants, but in the ocean microscopic algae, made of just one cell, start this off. There are trillions of them, floating just below the ocean surface, where sunlight can reach them. In a chemical process called photosynthesis, algae use the energy in light to turn carbon dioxide and water into the food they need for growth. The algae then become food for small animals, which in turn are hunted by meat-eating predators.

### Fuelled at the surface

Ocean food chains start in the sunlit upper layers of the ocean, where algae grow by photosynthesis. These provide the energy that flows up the chain to support other openocean life, from microscopic animals to much larger fast-swimming predators.



#### Phytoplankton

A bucket of seawater scooped from the surface of the ocean might contain 15 million single-celled algae. These minute organisms, known as phytoplankton, harness the energy from sunlight - they are the primary producers of this food chain.

#### Sailfish

Top predators are the biggest, speediest consumers of all. The sailfish is the fastest fish in the ocean. It uses its long bill to slash and stab squid and fish. Only giant hunters such as orcas will prey on sailfish.

#### Squid

Shoals of anchovies provide food for many predators higher in the food chain. This neon flying squid is an example of a third-level, or tertiary, consumer. It has the speed and agility to catch darting little fish. The squid's huge eyes give it good vision in sunlit waters.

**2 Zooplankton** Mixed in with the phytoplankton are tiny animals called zooplankton, which include shrimp and the larvae of fish and other animals. These are the ocean's primary consumers: they eat the algae that thrive in the sunlight.

**3** Anchovies There is enough plankton to support huge shoals of anchovies. They have special rakers on their gills that trap plankton as water passes over them. Anchovies feed on phytoplankton and acceptableton making phytoplankton and zooplankton, making them primary and secondary consumers.


# A drop in the ocean

A huge variety of life forms can be found in just a single drop of seawater, from plant-like algae to the ocean's tiniest herbivores and hunters.

These living things make up the plankton – the community of ocean drifters that are carried along with the currents because they are either too small or too weak to swim against them. Plankton exist everywhere in open water, but are richest near the surface, where sunlight provides the energy for algae to make food.

### Life in a droplet

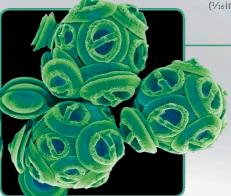
Plankton are grouped into two main types: both can be seen in this large drop of seawater. Single-celled plant-like cyanobacteria and algae use the energy of sunlight to produce their own food in a process called photosynthesis. They are the phytoplankton. The plankton's animals, or zooplankton, graze on the phytoplankton like herbivores or hunt down other microscopic animals.



#### Bacteria

Cyanobacteria are bacteria that carry out photosynthesis. They are the tiniest planktonic organisms – only visible with a powerful microscope. Many kinds link together into long chains.

> Copepod \_\_\_\_ These tiny crustaceans are less than 2 mm (1/16 in) long.



#### Algae

Sunlit waters may be filled with microscopic single-celled algae of all shapes. These spherical ones are called coccolithophores. They are encased in scales made of chalk.

Arrow worm

nn

This predatory worm with a stiff dart-shaped body has biting jaws for catching other zooplankton.



#### **Giant plankton**

The ocean sunfish, weighing up to a tonne, is one of the biggest bony fish in the ocean. Most fish use their sweeping tails to propel themselves forwards, but the ocean sunfish lacks a tail and must rely on weak flapping fins to move instead. So it drifts with the currents, technically making it one of the biggest members of the plankton.



#### **Ancient remains**

Foraminifera are single-celled plankton that produce shells made from chalky minerals. When they die, the shells build up on the ocean floor, and over millions of years they form limestone rock. Each kind has a distinctive shape, and studying their remains can tell us much about the age of the rock, past climates, and the environment.



#### **Algal blooms**

At certain times conditions in the ocean can boost the numbers of planktonic algae. Nutrients that run off the land, or are blown out to sea on the wind, can fertilize the coastal waters, causing algae to grow so thickly they form colourful blooms. This aerial picture shows bright green blooms in the Baltic Sea.



#### **Flying rays**

The giant manta ray is part of a group called mobula rays that share many similar behaviours. Sometimes they are seen jumping clear of the water, one after another. Why they do this is not completely understood. Some may breach (or break through) the water as part of a courtship ritual. Others may do it to dislodge parasites and other animals clinging to their skin.



White underside Contrasting with

their dark top, the underside of the ray is pale with a distinct pattern of black patches.

Tail Some rays have tails that carry sharp stingers, but the manta ray's tail is short and harmless.

## **Giant manta ray**

It is not only small animals that feed on tiny plankton. Some plankton-feeders are huge and can take massive mouthfuls, such as the giant manta ray – the biggest ray in the ocean.

Rays are fish with pectoral (shoulder) fins that stretch out like wings. The manta ray swims by flapping these fins slowly up and down, pushing against the water. Unlike most other rays, which mainly feed on the seabed, the manta ray feeds in open waters. As it swims gracefully forwards, its wide mouth gapes open, channelling gallons of seawater through its gills, where special filters trap small prey.

#### **Plankton-feeding giant**

Twice as wide as it is long, the giant manta ray has a fin-span comparable to the length of a school bus. It cruises the open ocean, especially shallow, nutrient-rich coastal waters, where there are large populations of plankton to eat.

#### Large fins

The long triangular fins extend out to a point, giving them a big wing-like surface for powering through the water.

Concentrated stream

of plankton travels to

the back of the throat

#### Body disc

The flattened body of a ray is called a disc. Firm and muscular, it powers the pectoral fins.

#### **Filter feeding**

A manta ray is a ram feeder – it swims forwards with its mouth open so that a continual stream of food-rich seawater passes into it. The water is strained as it passes through gill slits in the floor of the ray's mouth, trapping small animals. The animals are passed to the back of the ray's mouth and then swallowed.

Plankton are caught on gill rakers, and then passed to the back of the mouth \_\_\_\_\_

Seawater exits

through gills

Eyes either

Widely separated on either side of the enormous head, the eyes have a wide range of vision.

Giant manta rays possess the largest brain of any ocean fish and are thought to be very intelligent.

Seawater enters mouth

#### - Gill slits

These slits on the underside of the manta ray are the openings to the gills. Filtered ocean water flows out through the gill slits.

#### Gill arch

Angled struts, called gill arches, support the gills that sit between them. They are made of rubbery cartilage.

#### Horn-like fins

Front-facing curved fins help direct a current of plankton-rich seawater into the mouth.



#### **Gill rakers**

Gills

Water flow

> On top of the manta ray's gills sit rows of comblike gill rakers. When water enters the mouth, it passes easily through them, but any animals are trapped and remain in the mouth. Below the gill rakers, feathery gills filter oxygen from the water.

#### FISH

#### **GIANT MANTA RAY**

Mobula birostris Location: Tropical oceans worldwide Width: Up to 7 m (23 ft) Diet: Small fish and planktonic animals

Leatherback sea turtles and ocean sunfish are the main predators of the purple-striped jellyfish.

## **Purple-striped** jellyfish

#### Despite lacking a head and a brain, a jellyfish is a deadly predator - able to deliver painful paralyzing stings from its trailing tentacles.

Circular in shape, a jellyfish has no front and back only a top and bottom. Drifting with the currents, it pulsates its soft umbrella-like bell to propel itself upwards, then slowly sinks lower when it relaxes. Beneath the bell is its mouth, which swallows any prey stunned motionless by the tentacles. Purplestriped jellyfish begin as tiny specks on the seabed. which then float into open water where they spend their entire lives.

#### **Jellyfish lifecycle**

Larva

The flat oval larva that

barely 1 mm (1/32 in). It is covered

in microscopic hairs that beat to

grows from a fertilized egg is

help it swim as part of the

clouds of ocean plankton.

Male and female purple-striped jellyfish release their sperm and eggs into the water, where they come together to form fertilized eggs. These grow into microscopic larvae that settle on the seabed, where each develops into a tiny animal called a polyp. It can stay in this early stage of its lifecycle for some time before its tip splits apart to release not just one, but many new little jellyfish into the ocean waters.

#### **Mature jellyfish**

Out in the open ocean the young jellyfish grows fast, nourished by plankton caught with its trailing tentacles. It increases dramatically in size and, as it gets older, the purple stripes on its bell get darker and bolder.

#### Ephyra

Each baby jellyfish that splits away from the mature polyp is called an ephyra. It is only 3mm (1/8 in) across, but can already use its bell to swim and tentacles to catch prey.

#### When the larva lands on

Strobila When the polyp has grown to its maximum height it is called a strobila. It divides into a stack of small discs. Each disc will eventually pulsate off the end of the stack to become a new jellyfish.

the seabed or a rocky outcrop,

sprouts short upward-facing

tentacles to snatch food from

it grows into a polyp and

**Fixed foundation** The polyp is attached to the seabed.

Tentacles

**Polyp forms** 

the water above it.

Tiny budding jellyfish

**Tinv tower** The full-grown polyp, or strobila, is no more than 5 mm (3/16 in) tall.

#### Broad bell

The large bell propels the jellyfish around by drawing water in and squeezing it out.

#### Mouth

Hidden beneath the bell, the mouth of the jellyfish is where food enters and waste is expelled.

#### Purple markings

Distinctive dark purplelined patterns mark the clear bell of a full-grown purple-striped jellyfish. Younger jellyfish are more pinkish in colour.

#### CNIDARIAN PURPLE-STRIPED JELLYFISH

Chrysaora colorata Location: North-eastern Pacific Ocean Width: Up to 50cm (19<sup>3</sup>/<sub>4</sub>in) across bell Diet: Tiny planktonic animals

#### Frilly arms

Four fleshy oral arms hang down from beneath the bell. They encircle the mouth and help transfer prey into the stomach in the centre of the bell.

#### Stinging tentacles

Eight tentacles hang down from the rim of the bell, carrying stinging cells called nematocysts.

#### 42 Open ocean • SOFT-BODIED ANIMALS



#### FRIED EGG JELLYFISH

Phacellophora camtschatica Location: Cool waters worldwide Length: Tentacles up to 6 m (19<sup>2</sup>/<sub>3</sub>ft)



This jellyfish is named for its yellow yolk-like body. Its stinging cells catch small animals, but are not very strong. This makes it safe for other animals, such as crabs, to hitch a ride and share

the catch.

0



**Location:** Warm waters worldwide **Length:** Up to 3 cm (1<sup>1</sup>/<sub>4</sub> in)

Most sea slugs crawl around on the seabed, but this one spends its life near the surface. It preys on the Portuguese man o' war, feeding on its tentacles and stealing the creature's stinging cells to use as its own defence against predators.

#### Ocean drifter

The blue dragon floats upside down, propelled by currents.

#### GLASS OCTOPUS

Vitreledonella richardi Location: Deep oceans worldwide Length: Up to 45 cm (17<sup>3</sup>/<sub>4</sub> in)

Many open-ocean soft-bodied animals like this small octopus have transparent and almost colourless body parts. This makes them harder for bigger predators to spot.

A gas-filled bag A gas-filled bag floating on the surface supports the colony of tiny animals below it.

#### **PORTUGUESE MAN O' WAR** *Physalia physalis*

**Location:** Warm oceans worldwide **Tentacle length:** Up to 30m (98 ft)

This animal looks like a jellyfish, but is really a floating colony of small soft-bodied animals that hang down from a gas-filled bag. These all work together: some use stinging tentacles to kill prey, while others have mouths for eating.

> **Pointy body** The body is packed with transparent jelly.

#### **ROCKET HYDROZOAN**

Pandea conica Location: Tropical Atlantic, Mediterranean Bell length: Up to 3 cm (1<sup>1</sup>/<sub>4</sub> in)

This small, carrot-shaped relative of jellyfish lives in warm seas. Like jellyfish, it swims by pulsating its umbrella-like bell up and down, while trailing stinging tentacles to trap tiny plankton.

#### **IRIDESCENT COMB JELLY**

0

Beroe ovata Location: Atlantic, Mediterranean Length: Up to 16 cm (6<sup>1</sup>/<sub>4</sub> in)

Comb jellies look like jellyfish but are not closely related to them. Instead of using muscles to swim, they propel themselves by beating microscopic hairs called cilia. They trap their planktonic prey with sticky cells.

#### GIANT SIPHONOPHORE

**Glowing blue** Each creature in the siphonophore can produce bioluminescent light.

Praya dubia Location: Worldwide Length: Up to 50m (164 ft)

Snaking through the oceans as a glowing chain, the giant siphonophore is a colony of tiny animals. It can grow longer than a blue whale, making it one of the longest creatures in the ocean. It lives close to the surface, adjusting the gas levels in its buoyancy bag to control its depth.

0

#### **GREEN BOMBER WORM**

Swima bombiviridis Location: Pacific Ocean Length: Up to 3 cm (1<sup>1</sup>/<sub>4</sub> in) "bomb"

Glowing

Buoyancy bag

This colourful sea worm has feathery gills that glow with a greenish light in the darkness of the deep ocean. If a predator threatens, the worm distracts it by detaching tiny parts from its gills and dropping them like glowing "bombs".

#### **CHAIN SALP**

Pegea confoederata Location: Worldwide Length: Chain up to 13 cm (5<sup>1</sup>/<sub>8</sub>in)

Salps are a type of sea squirt, most of which are seabed animals with fleshy, bag-like bodies. However, salps live in open seas, jet-propelling themselves along by squirting water and gathering together in long chain-like colonies that drift with the currents.

## **Soft-bodied animals**

Many ocean animals have soft, flabby bodies that would be impossible to move around out of the water, but are perfectly adapted for life beneath the waves.

A huge variety of sea animals have similar lightweight, squishy bodies, including jellyfish, comb jellies, and many other kinds of ocean animals. Rather than being supported by hard body parts such as bones, these invertebrates – creatures without a backbone – are supported by the water around them. Their bodies are jelly-like because their tissues are full of water, which can move and flow but cannot be compressed. This means they keep their shape even under the high pressures of the deep ocean.

#### **GIANT FIRE PYROSOME**

Pyrostremma spinosum Location: Worldwide Length: Up to 30m (98ft)

Like some other soft-bodied creatures, pyrosomes are not just one animal but huge tube-shaped colonies of lots of tiny animals. Fire pyrosomes are bioluminescent: they produce a bright glowing light.

#### PINK SWIMMING SEA CUCUMBER

*Enypniastes eximia* **Location:** Deep oceans worldwide **Length:** Up to 20cm (8in)



Sea cucumbers are usually sausage-shaped animals that live on the seabed, but this one has a frilly web that it flaps to propel itself up into the water. Because of its unusual appearance, it has been nicknamed the "headless chicken monster".

43



## **Box jellyfish**

In the shallow seas off South Africa, a group of box jellyfish swim in the sunlit waters just above the seabed.

Unusually for jellyfish, box jellyfish have complex eyes that attract them to light and even help them navigate around obstacles. Despite their flimsy appearance, these are formidable predators and the stingers on their tentacles are thought to be more potent than cobra venom. They paralyze fish – their natural prey – but can be dangerous to humans too, causing severe pain and sometimes heart failure.

Upright dorsal fins – one at the front and one further back – help to stop

the fish rolling from side to side.

**Dorsal fins** 

## **Great barracuda**

A barracuda is a fast-swimming ocean hunter. Slender and powerful, it has huge jutting jaws and fang-like teeth. The great barracuda is the biggest species of this family of fearsome predatory fish.

A great barracuda usually seeks prey alone, just below the ocean surface, but sometimes it hunts in small groups. Its sharp teeth, which are strongly rooted in the bone of its jaw, deliver a powerful bite. The fish's streamlined shape enables it to cut through the water like a torpedo, but it is not flexible enough to make sharp turns. So the great barracuda relies on taking prey by surprise rather than chasing it for long distances. It selects a target, gets close, and then shoots forward with a sudden burst of speed.

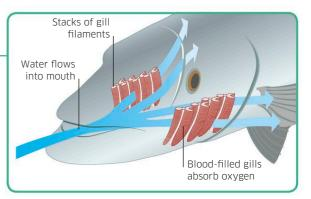
Eyes for hunting \_ Large eyes gather lots of light so the fish can spot prey underwater.

#### **Pectoral fins**

The pectoral fins control the fish's position in the water and help it to steer.

#### **Pelvic fins** These fins work

with the pectoral fins to keep the fish horizontal in the water.



#### slice through flesh.

**Two rows of teeth** An extra set of smaller razor-like teeth surround the inner daggers, to help

**Pointed** jaws

Alland A

The lower jaw juts further forward than the upper jaw, so the fish can grip heavy prey.

#### **Blood-filled gills**

Like other fish, a barracuda breathes through thin, blood-filled filaments called gills. Water entering its mouth supplies oxygen to the blood in the gills before carrying carbon dioxide waste – produced by muscles and organs – away through gill slits in the sides of the fish's head. . Rear dorsal fin

#### Scaly skin Tough, overlapping

scales cover the skin of the fish.

#### **Toothy killer**

The great barracuda is a bony fish – it has a skeleton made mostly of bone (as opposed to cartilage). It spends much of its life in the open ocean. Young barracudas grow up in the shelter of coastal estuaries, mangroves, and reefs. As they get older and bigger, they venture further out to sea. Here, they have to cope with stronger currents – but can find large prey to satisfy their appetites.

#### \_ Streamlined shape

The fish's body gets narrower towards the back, making it streamlined in the water.

#### Anal fin This single fin works with

the dorsal fins to stop the fish from rolling sideways.

#### Caudal fin

As the rear of the body waves from side to side, the tail fin pushes against the water, moving the fish forward.

#### FISH GREAT BARRACUDA

Sphyraena barracuda Location: Tropical and subtropical oceans Length: Up to 2 m (6<sup>1</sup>/<sub>2</sub> ft) Diet: Fish, squid, octopus, and shrimp

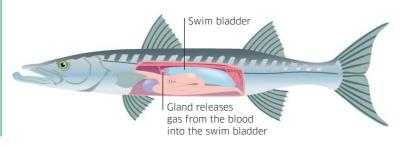
#### **Swimming movements**

Many fish swim by moving their bodies in an S-shape, similar to the way in which snakes move by twisting from side to side. Fish such as eels swim this way using their whole bodies. However, the fastest swimmers, including barracudas, concentrate movements towards the rear of their bodies. While the tail flicks back and forth, the front of the body is held straight, so the fish can cut through the water at speed.



#### Swim bladder

Like most bony fish, barracudas have a gas-filled swim bladder to help them to stay level in the water. When the fish swims downwards, the higher water pressure shrinks the gas bladder. Gas from the blood is then added to the bladder to keep it expanded so the fish stays buoyant. When the fish swims up, lower pressure makes the bladder expand, so some gas moves out of it into the blood.



billion - the estimated number of fish in the largest-recorded school of Atlantic herring.

**ATLANTIC FLYING FISH** 

Cheilopogon melanurus Location: Tropical

Atlantic Ocean Length: Up to 32 cm (12<sup>5</sup>/8 in)

Flying fish escape ocean predators by leaving the water altogether. By rapidly flicking their tail, they generate enough thrust to launch themselves into the air and then are able to glide long distances - around 50m (164ft) - by using their fins as wings.

#### **Flying fins** Wide shoulder fins extend to act like wings, helping the flying fish to glide through the air.

## Fish of the open ocean

Far away from the shelter of rocks or reefs, fish in the open ocean live in an exposed environment. Although fewer species of fish live here than near the shore, this blue expanse is the single biggest habitat on Earth.

To survive, open-ocean fish must be big or fast, or have some other tactic to keep danger at bay. As a result, the wide expanse of the ocean is home to some of the fastest swimmers on the planet, who use speed to catch prey or to avoid being eaten. Other fish are protected by their camouflaged colouring - either blue to blend in with the ocean, or darker on the upper side and lighter underneath in order to match both the bright sky and the dark of deep waters.

 $\odot$ 

**SEA LAMPREY** Petromyzon marinus Location: North Atlantic Ocean Length: Up to 1.2m (4ft)



The terrifying-looking lamprey is a jawless fish. It spends its early life as a filter-feeding larva in freshwater rivers, before migrating out to sea when it grows older. Here it uses its sucker-like mouth to clamp onto other fish and feed on their blood.

Sharp teeth The lamprey's mouth carries rings of sharp horny teeth for cutting into the flesh of its victim

Motor-like tail The tail can be dipped back into the water and flicked again to provide an extra acceleration boost when the fish is being chased.

**ELEPHANT CHIMAERA** Callorhinchus milii Location: South-western Pacific Ocean Length: Up to 1.3 m (4<sup>1</sup>/<sub>4</sub> ft)



**BLUE SKATE** Dipturus batis Location: North-west Atlantic Ocean **Length:** Up to 1.4 m (4<sup>2</sup>/<sub>3</sub>ft)



Like other skates, the blue skate has broad shoulder fins that stretch from head to tail. It flaps these like wings to move through the water, but also spends a lot of time resting on the bottom of the ocean.



Like related sharks and rays, chimaeras have a skeleton made from rubbery cartilage, rather than hard bone. The elephant chimaera uses its unique-shaped snout to search the ocean bottom for food. Then it crushes its prey with the hard grinding plates it has instead of teeth.

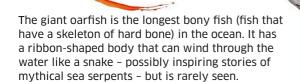


relative of ancient prehistoric fish, whose fins later evolved into limbs to allow them to walk on land. The modern-day coelacanth sticks to deep waters, where it lives among caves and rocky overhangs at the base of tropical islands.

#### 0 **GIANT OARFISH**

Regalecus glesne Location: Oceans worldwide Length: Up to 8 m (261/4 ft)





#### $\bigcirc$ COMMON DOLPHINFISH

Coryphaena hippurus Location: Tropical oceans worldwide Length: Up to 2.1 m (7 ft)

Named for its broad dolphin-like head, this fast-swimming openocean fish swims in schools near the surface, where it preys on other fish and plankton. Sunshine illuminates its spectacular gold and blue colouring.

#### SLENDER SHARKSUCKER

Echeneis naucrates Location: Tropical waters worldwide Length: Up to 1.1 m (3<sup>2</sup>/<sub>3</sub>ft)

The dorsal fin of the sharksucker is modified to work like a long sucker. It can grip to the underside of larger fish. such as sharks, and even the occasional whale or ship - allowing the fish to hitchhike from place to place.

MAN O' WAR FISH

Sucking disc

0

0



Nomeus gronovii Location: Tropical eastern Atlantic Ocean, Indian and Pacific oceans **Length:** Up to 1.3 m (4<sup>1</sup>/<sub>4</sub>ft)

This fish spends its life living among the stinging tentacles of the Portuguese man o'war - a relative of jellyfish that floats on the ocean surface. It eats the tentacles and has sting-resistant skin to protect it as it swims through them.



0



Lampris guttatus Location: Oceans worldwide **Length:** Up to  $2 \text{ m} (6^{1/2} \text{ ft})$ 



The huge disc-shaped opah feeds on squid, octopus, and shrimp. Unlike most fish, it can keep its body temperature slightly warmer than its surroundings, helping it swim faster when hunting down prey.

**Colourful fins** The fins are usually a bright red colour.

**ATLANTIC HERRING** 

Location: North Atlantic Ocean

Length: Up to 45 cm (17<sup>3</sup>/<sub>4</sub>in)

Clupea harengus



**Shimmering scales** A silvery body helps make this fish hard to see.

As a herring swims through the ocean, special structures in its gills strain tiny plankton from the water into its mouth. This species lives in huge schools, which helps reduce the chance of any individual being picked off by predators.

> Sweeping tail The tail flicks rapidly back and forth to give the tuna speed.

Blue skin The fish's colouring helps to hide it among the blue tentacles of a Portuguese man o'war.

#### **YELLOW-FINNED TUNA**

Thunnus albacares Location: Tropical oceans worldwide Length: Up to 1.5 m (5 ft)

One of the fastest fish in the ocean. the tuna uses a combination of powerful muscles and a streamlined body to cut through the water and hunt down smaller fish. This species can reach speeds of 75 km/h (47 mph).



**30** The number of years the average short-beaked common dolphin lives.

**Powerful tail** \_ The wide horizontal tail

fluke flaps up and down to propel the dolphin forward in the water. Folded fin The baby's dorsal

fin is initially bent from its time in the womb, but will soon stand upright.

#### MAMMAL SHORT-BEAKED COMMON DOLPHIN

Delphinus delphis

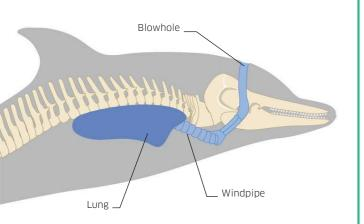
Location: Atlantic, Pacific, Indian, Mediterranean

Length: Up to 2.3 m (7<sup>1</sup>/<sub>2</sub> ft)

Diet: Small fish

#### **Breathing air**

Dolphins must supply their lungs with air, but they do not have nostrils that connect to the back of the throat like humans do. Instead, their windpipe connects directly to an opening – the blowhole – at the top of the head. The blowhole opens to let in air when they surface and closes when they dive.



#### Communication

Dolphins are social creatures, living together in groups called pods. They use a series of whistles and clicks to communicate with each another. Dolphins can identify one another from patterns of sounds, and whistle more when excited or stressed.



Birth creases . Newborn dolphins have creases in the skin and blubber from when the baby was curled up inside the womb. They disappear soon after birth.

## Short-beaked common dolphin

A life in the ocean poses special challenges for an air-breathing mammal – especially for a dolphin that hunts, socializes, and even gives birth there.

The short-beaked common dolphin lives in open water, where nutrients rise upwards to support shoals of tasty fish prey. Groups of this highly intelligent species come together so sometimes thousands of dolphins ride the waves, often leaping into the air. Like other mammals, dolphins breathe air and give birth to live young. After a pregnancy lasting nearly a year, females deliver their calves, sometimes with the help of other members of their social group.

#### **First breath**

A newborn dolphin can swim as soon as it breaks free of the umbilical cord that binds it to its mother. Its priority is to reach the surface and take a gasp of air through its blowhole. Its mother – or even another adult female – helps the newborn to rise upwards, gently nudging it with her beak.

Paler side

Adult common dolphins have a sandy-coloured patch on the side of their body.

#### Breathing apparatus The blowhole in the top

of the head opens to suck in air whenever the dolphin surfaces.

**Slippery skin** A dolphin has completely hairless skin, so that it can slide seamlessly through the water.

#### A dolphin baby can suckle its mother's milk for three years or sometimes even longer.

Pointed beak More than 250 small pointed teeth fill the mouth, or beak - perfect for grabbing fish.

**Balancing fin** The dorsal fin helps stop the dolphin from rolling sideways in the water.

Shortened arm bones Modified finger bones

#### **Flipper bones**

A dolphin's skeleton reveals how it is distantly related to humans. Its flippers are made up of recognizable arm and hand bones - modified by evolution into a paddle-like shape for swimming.

years - the likely lifespan of the bowhead whale, the longest-lived cetacean.

## Cetaceans

The biggest, fastest, and most intelligent marine animals are a group of mammals called cetaceans. They include whales, dolphins, and porpoises, and most species live in the open ocean.

Like all mammals, cetaceans breathe air and nourish their babies with milk. Evolving from four-legged land animals, they developed flippers instead of feet, smooth skins for easy swimming, and a horizontal tail fluke to flap up and down for propulsion. Most have teeth and eat fish, but the largest whales have filters in their mouths called baleen plates, which trap microscopic food from the water.

HOURGLASS DOLPHIN Lagenorhynchus cruciger

Location: Southern Ocean **Length:** Up to 1.9 m (6<sup>1</sup>/<sub>4</sub> ft)



Swimming in the cold waters around Antarctica this ocean acrobat surfs the waves, jumping and spinning in the air. Hourglass dolphins usually travel in groups of a dozen individuals and often follow ships, keeping in their wake for up to half an hour.

Flippers These help to control body position and assist with slowing down when swimming.

Spongy tool The sponge protects the beak as the dolphin digs for food on the seabed.

Male fin

shape

#### **COMMON BOTTLENOSE** DOLPHIN

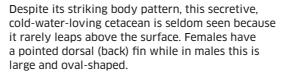
0

Tursiops truncatus Location: Tropical and temperate oceans Length: Up to 3.8 m (12<sup>1</sup>/<sub>2</sub> ft)

One of the best known of all cetaceans, the common bottlenose dolphin is intelligent and sociable. In Australia, females have learned to use a sponge to dig up prey from the seabed - a skill they pass on to their daughters.

#### SPECTACLED PORPOISE

Phocoena dioptrica Location: South Atlantic, Indian, and Pacific oceans **Length:** Up to  $2.2 \text{ m} (7^{1/4} \text{ ft})$ 



#### **DALL'S PORPOISE**

Phocoenoides dalli Location: Northern Pacific Length: Up to 2.4 m (8 ft)

This restless porpoise could be the fastest cetacean of all. At times, it reaches a speed of 55 km/h (34 mph) in quick bursts. Dall's porpoise rarely jumps from the water, but can be recognized by the conspicuous V-shaped spray it sends from its blowhole as it surfaces.

The number of North Atlantic right whales, one of the most endangered whale species. m (9,816 ft) - the deepest dive of any cetacean, achieved by a Cuvier's beaked whale.

 $\bigcirc$ 

Large domed

head

BELUGA

Delphinapterus leucas Location: Arctic Ocean Length: Up to 4.5 m (15 ft)

The white-skinned beluga has been nicknamed the "canary of the sea" because it produces one of the widest range of sounds of any ocean mammal. It uses more than 50 calls - including whistles, squeaks, and clicks.

> Skin is grey coloured in first year but turns whiter with age

## distinct "elbow"

#### NORTH ATLANTIC RIGHT WHALE Eubalaena glacialis

Location: Northern Atlantic Length: Up to 16.5 m (54 ft)

Swimming through swarms of plankton, mouth open, this whale traps its prey with its baleen plates. Closing the mouth to flush out water, it then swallows its meal. The whale usually moves slowly, resting near the surface for long periods.

#### **PYGMY RIGHT WHALE**

0

Caperea marginata Location: Southern Atlantic, Indian, and Pacific oceans **Length:** Up to 6.5 m (21<sup>1</sup>/<sub>3</sub>ft)

This is the smallest of the toothless baleen whales. Though rarely seen, pygmy right whales may gather in numbers in the nutrient-rich waters over continental shelves and seamounts.

#### **CUVIER'S BEAKED WHALE**

surface to socialize while resting.

Ziphius cavirostris **Location:** Tropical and temperate oceans Length: Up to 7m (23ft)

LONG-FINNED PILOT WHALE

Location: Atlantic, southern Indian, and

A type of giant dolphin, this cetacean hunts at night for deep-water squid, sometimes diving down to more than 1,000 m (3,300 ft). At sunrise, pilot whales often gather in groups nearer the

Globicephala melas

southern Pacific oceans

Length: Up to 6.7 m (22 ft)

Beaked whales lack baleen plates, and have very few teeth. The males of this species have a single pair at the tip of their lower jaw, which protrude as mini-tusks. In females, teeth are not visible. Both sexes feed

by sucking squid into their mouths.

#### PYGMY SPERM WHALE Kogia breviceps

Location: Tropical and temperate oceans Length: Up to 4.2 m (13<sup>3</sup>/<sub>4</sub>ft)

Like its better-known giant cousin, this small, toothed whale dives deep for squid prey. It may also hunt nearer the surface at night. Its pointed nose, underslung lower jaw, and long backwardpointing teeth make it look similar to a shark, which may help deter bigger predators.

#### 0

HUMPBACK WHALE Megaptera novaeangliae Location: Worldwide Length: Up to 17 m (55<sup>3</sup>/<sub>4</sub>ft)



One of the most widespread cetaceans, this baleen whale migrates long distances between its cold-water feeding grounds around the poles and its breeding waters closer to the equator. One family group was tracked for more than 8.300km (5.160miles) from Costa Rica in Central America to Antarctica.

Long flippers bend backwards with a

#### **Fishing for squid**

Unusually for birds, albatrosses have a keen sense of smell – something they use to track shoals of squid or fish. Most prey is caught at the surface, but sometimes the bird must make a shallow plunge into the water to snatch it. Albatrosses also follow whales or fishing ships to pick up any leftovers.

#### Long, narrow wings The vast wings use a lot

of energy to flap, so the albatross avoids this when it can and relies on soaring to stay aloft.

## Wandering albatross

There are not many birds that spend as much time at sea as a wandering albatross. For months at a time, it soars over the waves – only visiting land to breed.

With a wingspan the length of a small car – one of the biggest of any bird – the albatross is perfectly equipped for riding the air currents. It rises and falls as it glides, swooping between giant ocean waves. Using this technique, it can cover long distances without ever flapping its wings, often travelling almost 1,000 km (620 miles) in a single day.

#### Hooked bill

A large, strong bill is needed for grabbing slippery squid and fish. The tubular nostrils point forwards to help pick up the scent.

#### Giant warty squid

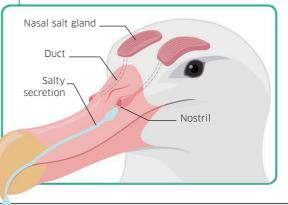
A favourite prey species of the albatross, this squid can grow to  $1 \text{ m} (3\frac{1}{4}\text{ ft})$  in length, but the bird targets smaller individuals. Snowy plumage A full-grown albatross's ers are a brilliant white.

0

feathers are a brilliant white. Juveniles are dark brown with a white face, but become white as the bird matures.

#### Nostrils

Albatrosses and other ocean birds consume a lot of sea salt along with their prey. To stop this building up in their bodies, special glands in the head filter the excess salt from the bird's blood so that it can be expelled through their nostrils.



#### Black-tipped wings \_

Adult male albatrosses have dark areas on their wings and tail. Females have these patches too, but also have more brown on the rest of their bodies.

#### Massive wingspan

When both wings are fully extended, the bird's wingspan can stretch up to 3.5 m (11<sup>1</sup>/<sub>2</sub> ft) wide.

#### BIRD WANDERING ALBATROSS

Diomedea exulans Location: Southern Ocean Body length: Up to 1.35 m (4<sup>1</sup>/<sub>2</sub> ft) Diet: Mainly squid, cuttlefish, and icefish

#### Soaring over the ocean

Wind

direction

Lots of birds save energy by gliding – staying in the air without flapping their wings. Gliders eventually lose height, but albatrosses and some other birds can use the winds to stop this happening, or even to rise higher. This is called soaring flight. As albatrosses fly over the ocean, they face into the wind, which helps them gain height. Once they reach a certain height, they turn and glide downwards with the wind, before repeating the action over again.

> 3. Rising back up As wind blows over the albatross's wings once more, it provides the bird with lift, helping it rise to 15m (50ft) above the ocean.

> > **2. Drifting down** When the bird turns away from the wind

away from the wind, it drifts downwards. Before it reaches the ocean surface, it turns to catch the wind again.

The wandering albatross **mates for life,** flying across the ocean to breed with the same bird every two years.

#### Webbed feet

When settled on the ocean surface, the albatross kicks back with its webbed feet, which push through the water to propel it forwards.

#### Short legs

The legs of an albatross are strong enough to support the weight of this big bird on land, but their short length makes the bird sway from side to side as it walks.

Gaining height
Flying close to the
ocean surface, the
albatross turns
into the path of
the wind, which
pushes it upwards.

6

55

## Sargasso Sea

In the North Atlantic Ocean, 1,000 km (620 miles) from the coast of the United States, is a vast patch of ocean called the Sargasso Sea, where the waters are strangely calm.

The Sargasso Sea is at the peaceful centre of a swirl of currents called a gyre. This sea within an ocean – the size of the Caribbean – is bordered by choppy waves instead of land. Much of it is covered with a floating seaweed called sargassum, which provides shelter, food, or even breeding grounds for many ocean animals – from fish and baby turtles to humpback whales and seabirds.



**Mighty movements** A flick of the viperfish's long tapering body propels it forwards so it can quickly grab prey in the dim light.

#### Luring prey A long ray stretching from the dorsal (back) fin of a viperfish ends in a luminous lure to attract prev.

## Twilight zone

At a certain depth in the ocean, it gets too dark for algae to grow, but if the water is clear, just enough light reaches down for animals to see.

This is the twilight zone, a huge area that reaches from about 200m (660ft) to 1,000m (3,300ft) deep. Without algae to make nutrients by photosynthesis, animals rely on food that comes down from above. Many of the creatures that live here have special adaptations that allow them to thrive in this lowlight environment.

#### Viperfish

This lethal fish uses a luminescent (light-emitting) lure to draw in unsuspecting prey. But predators hunting in the gloom need to be sure that any prey caught can't escape. When the viperfish closes its wide jaws around a target, its long fangs trap the prey in its mouth like a cage, so it cannot reverse.

#### **Terrifying teeth**

The fang-like teeth of the viperfish are the longest in proportion to body size of any fish. They sit outside the fish's mouth when closed and reach up to its eves

#### Using bioluminescence

Gaping jaw

The viperfish can open its iaws more than 120 degrees, helping it to swallow prey more than

half its own body length.

When living things generate light, this is called bioluminescence. The light is produced by a chemical reaction that is often controlled by bacteria that live in the animal's skin or in special capsules, such as the lure of an anglerfish. Some animals use light to signal to their own kind, but many also use it when they hunt for prey or to defend themselves from predators.





#### ATTACK

Lure The light-producing reaction of some deepsea fish is contained in a special bulb that acts as a lure to attract prey.

#### Shock

A flash of bright light in the gloomy twilight zone can stun prey, leaving it confused and more vulnerable to attack





#### DEFENCE

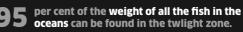
Some animals release a cloud of light-producing chemicals, which conceals them as they escape from predators.

#### **Counter-illumination**

By concentrating the glowing light along their underside, animals can obscure their shadow so they are harder to see.







Barreleye fish The eyes of many twilight zone animals are big to collect the light. The barreleye fish has large tubular eyes that can move upwards, but it also has a transparent head so even more light reaches the extra sensitive cells on the retina at the back of its eyes.



Illuminating organs

Light production in the skin of bioluminescent animals is concentrated in spot-like organs called photophores. The photophores are under the control of the nervous system, which flashes them on and off.



The skin of the barreleye fish and the top of its skull are made of transparent tissue.

#### Moveable eyes

The eyes can point forwards or upwards to look for prey or predators.

#### Blue luminescence

Each photophore shines with a blue light. Unlike many animals, which rely on bacteria to produce this light, the firefly squid produces the light inside its own cells.

#### **Firefly squid**

Some animals make their own light using special organs in their skin called photophores. The firefly squid can flash its lights on and off, which sends a visual signal to attract prey or a potential mate.

Flashing camouflage Sometimes the squid will flash brighter underneath to conceal itself from bigger predators below that look upwards into the sunlight. 59

8 kg (18 lb) - the weight of a sperm whale's brain - the largest brain of any animal.

## **Giants of the deep**

The world's biggest toothed predator is a giant whale that plunges far down into the depths of the ocean to hunt for squid that can grow to the length of a bus.

By holding its breath for an hour or more, a sperm whale descends into the darkness. When vision becomes impossible, it starts using sound to home in on prey, sometimes coming across a formidable target: the colossal squid. This massive mollusc is the biggest animal without a backbone, and fights back with tentacles armed with vicious hooks and suckers.

> Spermaceti organ

Skin scratches \_ Circular scars and tears may be left by the suckers and hooks of the colossal squid.

*Physeter macrocephalus* **Location:** Oceans worldwide

**Length:** Up to 19.2 m (63 ft)

MAMMAL

**SPERM WHALE** 

**Diet:** Mainly squid, sometimes fish

Muscle layers

annanan

Junk

Lower jaw \_

#### Sound generator

The whale's nose carries parts that help it both communicate with other whales and detect prey by echolocation (see pp.148-149). In the spermaceti organ, clicking sounds the whale produces are bounced around, and the junk then focuses them as a beam out into the ocean.

#### **Bulky snout**

The gigantic nose makes up about a third of the animal's entire length.

#### **Battle scars**

Long marks on the head of the whale come from clashes with other territorial males in the deep ocean.

#### **Sperm whale**

Many whales use their huge mouths to strain small animals from the water, but sperm whales have a massive toothy bite instead. Squid are their favourite prey – they catch more than 30 in a single dive and around 750 each day. Males – which are bigger than females – catch the bigger species, such as this colossal squid.

#### Powerful tail

The sperm whale lifts its tough triangular tail fluke high into the air before making a dive.

#### Tiny eyes

Small eyes on the side of the head are set so far back that the whale cannot see directly ahead of its huge nose.

#### **Attacking arms**

Four pairs of arms inflict damage using suckers and hooks, but are shorter than the two long tentacles.

> **Sharp beak** The hard beak can effortlessly bite through the flesh of prey.

Colossal squid

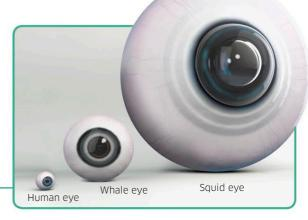
Living in the perpetual darkness of the deep ocean and snatching up fish with its long tentacles, the colossal squid is a fearsome predator. But this giant cephalopod is elusive and rarely seen. Much of what we know about it comes from the hard remains found in the stomachs of sperm whales.

Deadly hooks

One pair of long tentacles

with swivelling hooks.

is tipped with clubs armed



#### Squid eye

Each of the colossal squid's eyes is about the size of a football – the biggest eyes of any animal. They contain special glowing organs that act like flashlights to scan the water for fish.

#### Cone-shaped teeth

The whale's narrow lower jaw carries up to 26 pairs of conical teeth. There are no properly developed teeth in the wider upper jaw.

#### **COLOSSAL SQUID**

MOLLUSC

Mesonychoteuthis hamiltoni Location: Southern Ocean Length: Up to 9 m (29½ ft) Diet: Fish and smaller squid



## **Midnight zone**

Sunlight cannot penetrate more than a kilometre below the surface of the ocean, so it is as dark as midnight at the greatest sea depths. In this alien world live some of the strangest ocean animals of all.

annahm ditumiting the more some same in service set

0

Life is a challenge in the deep. Water pressure near the seabed is high enough to crush a car and temperatures can plummet to near freezing. In this cold, black habitat food can be scarce, so animals make the most of what they can find and may go for long periods without eating.

#### 

#### **GULPER EEL**

*Eurypharynx pelecanoides* **Location:** Deep oceans worldwide **Length:** Up to 75 cm (29<sup>1</sup>/<sub>2</sub> in)



The gulper eel swims with its huge, hinged mouth wide open in order to trap lots of small animals at once. It releases excess water through gill slits on the sides of its head.

> Flexible jaw The loose hinge of the jaw allows it to open very wide

as possible.

to trap as many small animals

Jagged teeth Sharp, backwardpointing teeth ensure that prey cannot escape when the mouth is closed.

#### Expandable stomach

Stretchy skin and stomach lining help the digestive cavity to consume prey twice its length.

#### **BLACK SWALLOWER**

Chiasmodon niger Location: North Atlantic Length: Up to 33cm (13in)

0

Living up to its name, this slender fish has a stomach that can expand dramatically to accommodate fish prey much bigger than the swallower itself.

#### O GIANT ISOPOD

Bathynomus giganteus Location: W. Atlantic and Caribbean Length: Up to 50cm (19<sup>3</sup>/<sub>4</sub>in)

The giant isopod is a relative of the woodlouse, but the size of a small dog. Despite its fierce appearance, it is a harmless scavenger that grubs around on the ocean floor to look for food.



#### **BEARDED SEA DEVIL**

Linophryne densiramus Location: Atlantic and Pacific oceans Length: Up to 9cm (3<sup>1</sup>/<sub>2</sub> in)

This fish uses a luminous lure to attract inquisitive prey, which it then grabs with its big mouth. The light in the lure is produced by bacteria that live in the fish's flesh, and can also be found in its glowing beard.



### light-producing bacteria.



**57** The number of species of deep-sea anglers, the biggest group of deep-sea fish.

#### TAN BRISTLEMOUTH

 $\bigcirc$ 

Cyclothone pallida Location: Deep oceans worldwide Length: Up to 7 cm  $(2^{3}/_{4} in)$ 



These fish have light-producing organs along their sides to help them communicate with other fish in the dark water. They also produce chemical scents called pheromones to attract mates.

#### O DUMBO OCTOPUS

*Grimpoteuthis sp.* **Location:** N. Atlantic and Pacific **Length:** Up to 48 cm (19 in)

Like other octopus, the dumbo octopus squirts water from a siphon to keep moving. But it also has a pair of ear-like fins to control its position as it hovers over the ocean floor to search for prey, such as worms and shrimps.



#### Fleshy fins Fins move up and down to help the octopus control its position in the water.

0

**HELMET JELLYFISH** *Periphylla periphylla* 

**Location:** Deep oceans worldwide **Diameter (of bell):** Up to 15 cm (6 in)

This jellyfish can switch on light-producing organs in its glassy bell when it senses a disturbance. It is thought it does this to scare off predatory fish and shrimp.

#### O VAMPIRE SQUID

Vampyroteuthis infernalis Location: Deep oceans worldwide Length: Up to 30 cm (12 in)



The umbrella-like vampire squid is named for its blood-red colour rather than its behaviour. It drifts in the dark ocean depths eating other invertebrates and the remains of dead animals and plants. It uses the suckered tips of its arms to transfer food into its mouth.

#### SEA PIG

0

Scotoplanes globosa Location: Deep oceans worldwide Length: Up to 10 cm (4 in)

The scavenging sea pig is a distant relative of the starfish. It belongs to a group of soft-bodied animals called sea cucumbers and uses sucker-like feet to crawl on the seabed, sometimes in huge herds.

#### ZOMBIE WORM

0

Osedax priapus Location: Pacific Length: Up to 1.5 cm (5% in)

This tiny worm burrows into the bones of dead whales and feeds on the fat locked inside. It has root-like structures instead of a stomach, which contain special bacteria that help with digestion.

Whale bone

**Three-legged tripod** Bony, stilt-like fin rays

support the weight of the fish at rest.

#### TRIPOD FISH

Bathypterois grallator Location: E. Pacific, Atlantic, and W. Indian oceans Length: Up to 40 cm (15<sup>3</sup>/<sub>4</sub> in)

The tripod fish uses two long fin rays and a tail ray to rest on the ocean bottom. In this way it can save energy while it waits for tiny planktonic prey to come along.

**00** The number of hydrothermal vent fields known to exist in the oceans.

## **Hydrothermal vents**

Deep at the bottom of the ocean are cracks where hot water shoots upwards through the ocean floor. Called hydrothermal vents, they form rocky chimneys that are home to some of the most unusual food chains on Earth.

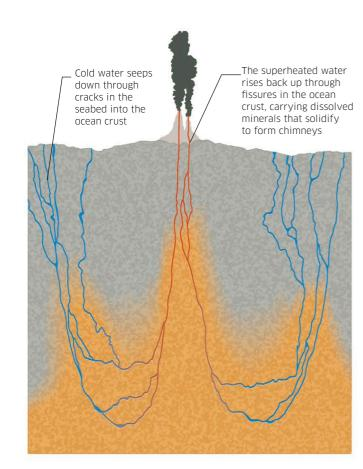
Rising from the seabed, hot water spews from chimneys in clouds of either white or black smoke. This water comes from under the ocean crust where it is heated to temperatures of 400°C (750°F). Both the water and the chimneys contain a host of chemicals and minerals from deep inside Earth, which provide an important source of energy for the creatures that live without sunlight at these great depths.

#### **Volcanic food chain**

Growing on the walls of the chimneys, bacteria can turn carbon dioxide into food – like plants do – but instead of using energy from light to do this, they get energy from chemical reactions. In this unique habitat, these bacteria form the bottom of extensive food chains of animals that live entirely independently of sunlight – mussels, worms, crabs, and even the occasional fish.

#### How hydrothermal vents form

Cold ocean water can seep down through cracks in the rock of the ocean floor. As it gets deeper, it is heated by magma (molten rock), and minerals from the rocky crust dissolve into the hot water. Eventually, pressure builds up, forcing the water back upwards. As it hits the ice-cold water above the ocean floor, the minerals it carries turn solid, building up over time to create chimneys. The water erupts from these in what looks like plumes of smoke.



Dandelion siphonophore -This relative of the Portuguese man o' war has a flower-like body and swims around the vents, catching tiny animals.

#### Pompeii worms Short tube worms called Pompeii worms, with a star-like fan

with a star-like fan of tentacles, can tolerate the extreme heat and live on the chimneys.



Chimneys are made up of minerals such as iron sulfide that solidify from hot seawater as it rises, over time building up into tall towers.

#### Nutrient-rich water

Water spewing up through the vent contains hydrogen sulfide – a gas that smells like rotten eggs – which is used by bacteria as a source of energy to make food.

Hot water

The water that emerges through the vent in the ocean floor is at least 60°C (140°F) and usually much hotter.



Black smoker

The chimney's distinctive dark smoke is formed from water and tiny black particles of iron sulfide.



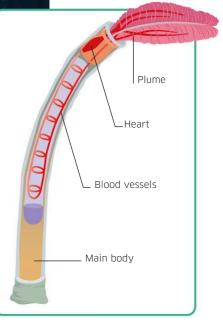
Signs of bacteria As bacteria use up chemicals spewing from the chimneys, their food-making chemical reactions leave waste products, such as yellow sulfur, that accumulate in patches on the chimney walls.

#### Cusk eel

This species is one of the deepest-known living fish and may be an occasional visitor to hydrothermal vent habitats.

#### **Tube worms**

Giant tube worms are one of the main animals found around Pacific Ocean vents. They can grow to 3m (10ft) in length.



#### **Giant tube worms**

Many animals living around the vent carry their own food-making bacteria. Giant tube worms lack a gut and instead use their plumes to collect chemicals, which blood vessels transport to the bacteria living inside cells within the worm's main body.

#### White vent crabs

These small crustaceans feed on bacteria and other tiny organisms living around the vents. Giant white clams

Each growing up to  $26 \text{ cm} (10^{\frac{1}{4}} \text{ in})$  long, these live in dense colonies

around the base of the vents. They are nourished by food-making bacteria that live in their gills.

Mariana Trench in the Pacific Ocean. In March This bullet-shaped submersible was designed Challenger Deep, right at the bottom of the to travel to the deepest part of the ocean -2012, Canadian filmmaker James Cameron piloted the submersible on its voyage spent three hours on the ocean and became Challenger Deep's first solo explorer. The craft floor and collected samples of rocks and animals for scientists to analyze

# Submersible body

submersible is made of a foam consisting of glass The main body of the beads embedded in a resin. This specially designed material can resist the high pressures of the deep ocean.

.)

)

0)

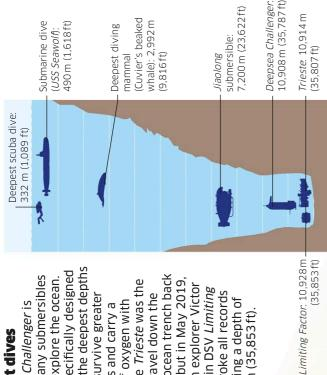
## Batteries

arranged in three packs powers the submersible. It can keep running on just one pack in an emergency. An array of 70 batteries

Spotlight One long metal pole carries can position to illuminate a spotlight that the pilot creatures on the seafloor.

deep ocean. Their light A panel of floodlights illuminates the dark can penetrate up to 30 m (100 ft) if the water is clear Floodlights

#### to reach the deepest depths Crafts specifically designed one of many submersibles deepest ocean trench back built to explore the ocean. in 1960, but in May 2019, them. The Trieste was the American explorer Victor Vescovo in DSV Limiting Factor broke all records first to travel down the have to survive greater by reaching a depth of Deepsea Challenger is source of oxygen with pressures and carry a 10,928m (35,853ft) Deepest dives



# Exploring the ocean

The deepest parts of the ocean – with their boneare inhospitable. But humans have explored this crushing pressures and their cold, dark water strange world in tough underwater vehicles called submersibles.


divers to go a little deeper, but to travel any further they need The deepest humans can dive without any special equipment their crew for months at a time. Smaller submersibles rely are stocked with enough food, fuel, and oxygen, can carry on a boat at the surface for support, but are designed to go much deeper - right into the trenches that make up is little more than 100 m (330 ft). Armour-like suits allow to ride in an underwater vehicle. Submarines, which the deepest parts of the ocean.

Two types of thrusters sit on the sides of the submersible. Some propel the submersible sideways. Others propel it upwards and downwards. Thrusters

•)

•

•



Camouflage White plumage helps to camouflage the Arctic tern against the snow of polar habitats.

#### In flight \_\_\_\_

Long, narrow wings are good for hovering in the air before diving for fish, as well as for gliding on ocean breezes.

#### Flight control

The Arctic tern's wide tail, with long streaming side feathers, is used to control the position of the wings, as well as to help with braking when landing.

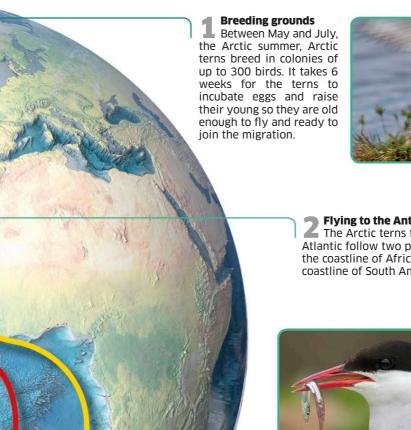
## Migration

Some of the longest journeys in the animal kingdom are made by animals that migrate around the oceans – either swimming below the surface or flying high above it.

Migrations happen when large groups of animals travel together at the same time and move from one place to another, then back again in a predictable routine. Some animals have migrations that are short and frequent, such as plankton that migrate daily between shallower and deeper waters, or invertebrates that move with the tides. But many ocean-going animals undertake yearly journeys across vast distances between different feeding and breeding grounds. The total distance an Arctic tern will typically fly during its lifetime equals three or four trips to the Moon and back.

#### **Champion migrator**

No animal migrates as far as the Arctic tern. After breeding in the Arctic, this bird journeys to the opposite side of the world to feed in the Antarctic. It times its journeys to coincide with the two polar summers, which means it probably sees more daylight hours than any other species.





#### **Flying to the Antarctic**

The Arctic terns flying south over the Atlantic follow two possible routes - one along the coastline of Africa, and another along the coastline of South America.



**Feeding grounds** November brings winter to the Arctic and summer to the Antarctic. The terns are arriving in Antarctica, where they rest and feed. At the height of the polar summers, the Sun doesn't set - so for much of the year these birds do not experience dark nights.

**Flying to the Arctic** 4 Flying to the Arctic When the birds fly northwards, they take a route that is further out to sea and away from the coastlines.

#### **End-of-life migration**

At the end of their lifetimes, European eels journey from fresh water to the Sargasso Sea in the Atlantic Ocean to spawn and then die. The young eels (pictured) migrate back to Europe and grow to maturity in rivers.



#### **Tidal migration**

As a rising tide covers the shore, underwater animals follow the water to feed over the flooded seabed. When the tide ebbs, shorebirds move further down the shore to prey on invertebrates burrowed in the mud.



#### **Vertical migration**

Tiny planktonic animals rise to feed near the surface at night, but sink during the day to avoid predators. There are so many plankton that their total weight could make this daily migration the biggest on the planet.





# **SHALLOW SEAS**

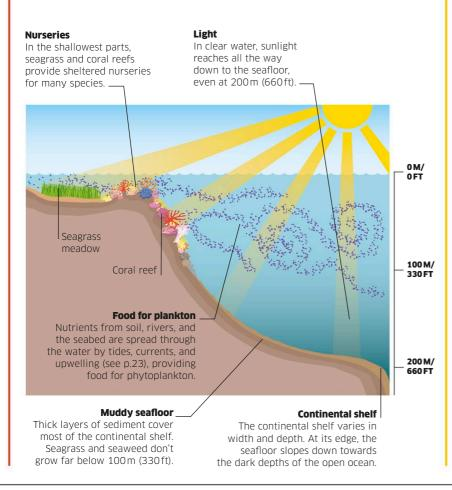
The areas of the ocean that lie between the shore and deeper water are known as shallow seas. They cover only 8 per cent of Earth's surface, but because light and food are so plentiful here, these fertile shallow waters are home to an incredible number of animal and plant species.

## SUNLIT SEAS

Every continent is edged by a shelf of land that lies submerged beneath the ocean and is known as the continental shelf. These shelves create shallow seas, no more than 200 m (660 ft) deep, which often can be warmer than the open ocean and rich in oxygen and nutrients. Sunlight penetrates all the way to the seafloor of these coastal waters unless they are very muddy, and as a result, they are usually teeming with life.

#### **SUNLIT ZONE**

The top layer of the ocean, where sunlight reaches, is known as the sunlit zone. All water above the continental shelf is within this zone. Organisms that get energy from the Sun, through a process known as photosynthesis, thrive here. In shallow seas, these organisms include seagrass, the algae that live inside coral polyps, and other algae and microscopic phytoplankton that together form an abundant and important first link in the food chain as they become food for animals further up (see pp.34–35).

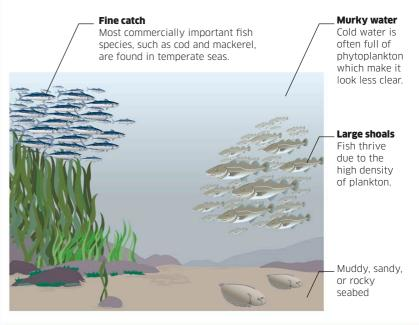


#### TROPICAL AND TEMPERATE SEAS

There are shallow seas in the polar regions, but most are in temperate or tropical zones (see p.9). Tropical shallow seas feature warm clear water, corals, colourful fish, and white sand, while colder murky water, with kelp forests and silvery or brown fish, is typical of temperate seas.

#### **Temperate waters**


Between the icy polar regions and the hot tropics lie the temperate ocean zones of the Northern and Southern hemispheres. Water temperatures here fluctuate with the seasons, ranging from 10°C (50°F) to 20°C (68°F). Many species make seasonal migrations as temperatures change.



#### **Tropical waters**

The regions of the Atlantic, Pacific, and Indian oceans bordering the equator are tropical seas. Water temperatures here remain relatively constant at  $20-25^{\circ}C$  (68-77°F). Since there are fewer and less pronounced seasons, tropical species follow other signs, such as lunar cycles, for mating and spawning. The diversity and number of species in tropical waters is stunning.

> **Crystal clear water** Waters are clear due to low



- **Bold colours** Tropical fish are often colourful, matching the vibrant coral reefs.

#### Crowded reefs

Many species have developed behaviours or body forms that help them live closely together on the reef.

## SHALLOW SEAS HABITAT

Shallow seas are often characterized by what the seafloor is like - hard and rocky, soft and muddy, or covered in living structures such as corals. The seafloor is where most species feed, hide, and mate, so the environment determines what organisms live there.



### **Rocky seabed**

Rocky habitats have lots of nooks and crannies for marine species to live in, especially those that can attach themselves to hard surfaces.



#### **Coral reef**

Mostly found in tropical waters, coral reefs create a stable and protective habitat for thousands of tropical fish and invertebrate species.



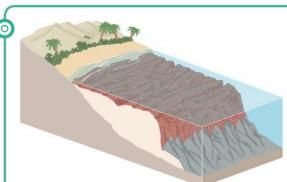
#### Sandy plain

This environment, constantly being reshaped by currents and waves, offers an ideal hiding place for species who can burrow in the sand.



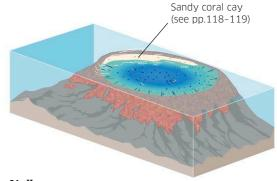
#### Seagrass meadow

Seagrasses provide food for grazing sea creatures and serve as a nursery and a shelter from predators for many smaller species.



#### **Fringing reef**

These reefs form around the edges of islands and continents, extending from the shore.



CORAL REEF TYPES

island (see p.18).

Coral reefs are divided into three main

common type of reef is a fringing reef,

types based on how they form. The most

lining the shore. Some of the most iconic

reefs are those that form a barrier further

the Belize Barrier Reef. The third type of reef is an atoll. Circular or oval, atolls are all that remain of a submerged volcanic

offshore. such as the Great Barrier Reef and


#### **Barrier reef**

Barrier reefs also form parallel to the coast, but much further out, with deep water in between.

## SOUNDS OF THE REEF

Coral reefs aren't just colourful, they are also full of noise. Reef species make many different sounds, when eating, mating, showing aggression. or communicating with each other. With the latest recording equipment, divers can collect these noises so that scientists can study how important sounds are for a thriving reef.

Atoll Fringing reefs surrounding volcanic islands become atolls if the island itself submerges.



## SOFT AND HARD CORAL

Corals are grouped into two main types - hard and soft. The polyps of hard corals secrete a hard calcium-based skeleton that builds up reefs (see p.99), while soft corals contain spiny, pin-like structures within their bendy tissues that give them support and deter predators.



Hard coral Hard coral species are reef-building, with living polyps adding new, expanding layers to the dead skeletons of older corals.



Soft coral

Soft corals contribute less to reef structure. Many species look like colourful plants or delicate fans or grasses.

# **Kelp forest**

In cool, clear coastal waters around the world, spectacular underwater forests of giant kelp support a rich variety of animals, including sea otters, seals, and even whales.

Large seaweeds known as kelp grow in the shallow coastal seas of all cool oceans. Many form dense low-lying kelp beds that extend far offshore, hidden beneath the waves. But on some coasts, incredibly long fronds of giant kelp grow all the way to the surface through the clear water, creating submerged forests that provide food and shelter for a specialized community of marine life.



## Kelp harvest

Kelp is harvested around the world for special chemicals called alginates that are used in producing food, clothing, and paper. It is part of Japanese and Korean cuisine, and there is growing interest in using kelp as a biofuel. Each year, thousands of tonnes of kelp are harvested.

## **Types of seaweed**

There are three main types of seaweed in the ocean, classified by their colour. They all live by absorbing the energy of sunlight and using it to make food by photosynthesis.



### **Green seaweed**

These seaweeds are often delicate and have green fronds that look like the leaves of land plants such as lettuce.



**Red seaweed** Usually found in dimmer waters and shady tide pools, the red seaweeds include coraline seaweeds that help build coral reefs.

## **Brown seaweed**

The brown seaweeds include all the largest species, such as kelp and wracks, and often have broader fronds.

## **Monterey Bay**

Just south of San Francisco, USA, the sheltered waters of Monterey Bay conceal an underwater jungle of giant kelp. Anchored to the seabed by their claw-like holdfasts, the kelp form a forest of vertical stems that grow 50m (164 ft) or more through the water to trail their leaf-like blades on the sunlit surface.

> Harbour seal \_ Diving harbour seals hunt the many types of fish that feed and shelter among the kelp fronds.

**Olive rockfish** \_ Spiny-finned rockfish hang beneath the kelp canopy, preying on tiny shrimp-like animals and small fish.



Giant kelp can grow at the astonishing rate of 60cm (24in) a day, in order to reach the sunlit surface as soon as possible.

Sea urchin — Spiny sea urchins eat the kelp, and may completely destroy it if there are no otters to keep their numbers under control.





**Sleeping support** Resting otters wrap themselves in kelp to avoid floating away.



#### Sea otter

Sea otters live and sleep on the surface of the sea above the kelp forests. They are an important part of the ecosystem, as they prey on sea urchins - one of the main consumers of kelp.

#### **Balloon-like sacs**

The air inside the bladders is a mixture of oxygen, nitrogen, and carbon dioxide.



#### Bladders

Gas-filled bladders at the base of the leaf-like blades make the tip of each strand float near the surface. This enables the kelp to soak up the vital sunlight it needs.

#### **Prickly prey**

The needle-like spines of sea urchins are no defence against sea otters, which use stones to crack open their shells.



Holdfasts At the base of each stem a root-like holdfast grips a rock or other solid object to stop the kelp being swept away by the current.

10 litres (352 oz) - the amount of oxygen that 1 sq m (10²/₃ sq ft) of seagrass can produce in one day.

# **Seagrass meadow**

Seagrasses are flowering plants that have, over millions of years, adapted to living in the ocean. They form large seagrass meadows, which are very important habitats that are now under threat.

Seagrass provides shelter for small animals in what would otherwise be a barren sandy-bottomed seascape. The sediment and decaying matter trapped by the roots of the seagrass provide nutrients for invertebrates. Juvenile fish hide behind the green blades while picking off invertebrates and, in turn, attract bigger fish, and so a large community builds up around the meadow. Once common in shallow waters across the world, many meadows have been lost due to coastal development and pollution.

Green sea turtle

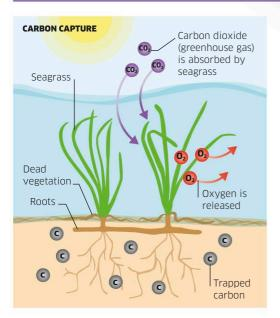
Seagrass is a major part of the green sea turtle's diet. An adult will eat 2 kg (4<sup>1</sup>/<sub>2</sub> lb) every day.

#### **Turtle grass**

A favourite grass of green sea turtles, turtle grass has a flat, broad ribbon-like blade that can reach 35.5 cm (14 in) in length, and has an extensive root system.

#### Queen conch

About 30cm (12 in) long, these giant sea snails are the cleaners of the seagrass meadow, eating up dead grass.



## Seagrass against climate change

Seagrasses harness the Sun's light to make food through photosynthesis. In this process, the seagrass absorbs carbon dioxide and releases oxygen. The carbon is locked into the plant tissue. When a plant dies it is buried in the seabed, trapping the carbon. This makes the seagrass meadow an efficient processor of carbon dioxide, one of the gases that cause climate change.

#### Sharptail eel

Often mistaken for sea snakes due to their lack of fins, these fish use their pointy snouts to burrow in the sand.

## Seahorse

Seahorses cannot swim against strong currents, so anchor themselves by wrapping their tail around seagrass.

Light Like all plants, seagrass needs light and can only grow in shallow, clear waters where light is abundant.

#### Spotted sea trout

This is one of many species of fish that spends its life as a juvenile in seagrass meadows where food and shelter are both plentiful.

#### Manatee

Known as the cows of the seas, manatees are large marine mammals. They spend up to a quarter of their time feeding, grazing both day and night at depths of about 2 m (6<sup>1</sup>/<sub>2</sub>ft).

#### Sunlit underwater meadow

There are many different species of seagrass, but all of them are green plants that need sunlight to grow. In this seagrass meadow on the coast of Florida, USA, two species provide nutritious grazing for manatees and green sea turtles. They are joined by a number of other animals coming here to feed, shelter, or hunt.

#### Setting root

Part of the seagrass stem spreads underground, forming a network that holds sediment in place. Known as a rhizome, it produces both new shoots and anchoring roots.

### **Clingfish shelter**

The pelvic fins of this tiny emerald clingfish form a sucking disc that enables it to cling to blades of seagrass, out of sight of most predators.

#### Suckling calf

A manatee calf suckles from teats on the underside of its mother's flippers. Weaned at about one year old, it remains close to its mother for up to two years after birth.

#### Red cushion starfish

Moving across the seabed, red cushion starfish graze on algae, sponges, and small invertebrates. Seagrass meadows provide perfect shelter while the starfish develop from larvae to their adult, five-limbed shape.

#### **Manatee grass**

This species of seagrass takes its name from the manatees that love to eat it. The cylindrical blades can grow to 50 cm (20 in) long.



Three hearts pump blue-green blood around a cuttlefish's body and gills.

Head

The muscular fin ripples like a skirt, moving the cuttlefish in any direction.

Fin

## Mantle

Everything behind the head of a cuttlefish is known as the mantle. It contains the cuttlebone, the water-filled mantle cavity, and all organs except the brain.



### Eye

Cuttlefish eyes are very large in proportion to their body. They have a very distinct W-shaped pupil. Cuttlefish can see aspects of light that are invisible to human eyes.

## **Colour-changing skin**

Three types of colour-changing cells in the surface layers of cuttlefish skin – yellow, red, and brown – combine to produce multiple colour changes. A cuttlefish can quickly stretch certain cells out, much like blowing up a balloon, to make some colours brighter, enabling it to change skin colour in a flash.



Beak \_ The parrot-like beak can crunch through the shells of prey and is a good defence against predators, too.

## Common cuttlefish

Cuttlefish belong to the same group of molluscs as squid and octopus. All have multiple arms and a mantle, but cuttlefish have a broad, stout body, containing a cuttlebone, and move more slowly.

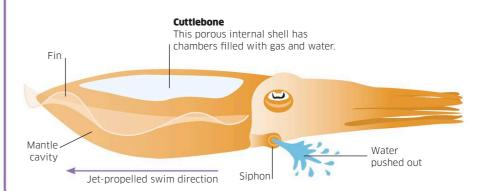
Common cuttlefish are mostly active at night, usually spending their days partly buried in the sandy seabed. Like all cuttlefish, this species is well known for its camouflage abilities, changing not only the colour of its skin but also the texture in order to match its surroundings.

#### Siphon

Cuttlefish expel water through their siphon to quickly escape predators. Ink produced in an internal ink sac is also squirted out through the siphon to help confuse attackers.

## **Moving in all directions**

Cuttlefish move their fins to travel backwards or forwards slowly. For quick escapes they use jet propulsion – they suck water into their mantle cavity and quickly shoot it out through their siphon. To make movements up or down they increase or decrease the amount of gas in their cuttlebone.



## MOLLUSC

## **COMMON CUTTLEFISH**

Sepia officinalis

Location: N.E. Atlantic, Baltic Sea, Mediterranean

Length: Mantle up to 49cm (19<sup>1</sup>/<sub>4</sub>in)

Diet: Molluscs, crabs, shrimp, worms, fish



**Crab catcher** 

A common cuttlefish puts on colourful skin displays and

waves its arms to confuse a crab. Once the crab is within

the end of the tentacles lock onto the crab's shell just long enough for the eight arms to grasp it and bring it toward

Arm

Once the cuttlefish captures

its prey with its tentacles, it uses its eight sucker-lined arms to grasp it and bring

it toward its beak.

reach, the cuttlefish shoots out its tentacles. Suckers on

Cuttlefish have two tentacles that they fire out from a pocket at the base of their arms to capture prey.

the cuttlefish's shell-crushing beak.

### Suckers

Tentacles only have suckers at the end, where there are clusters of differently sized suckers to help snare prey.

#### Prey h as this

Crustaceans, such as this European spider crab, are a favourite prey, though the largest cuttlefish prefer fish. A scallop can have more than 100 eyes.

500 kg (1,100 lb) - weight of the heaviest mollusc, a colossal squid, ever caught.

**GIANT PACIFIC OCTOPUS** 

Enteroctopus dofleini Location: North Pacific Total length: Over 3 m (10ft)

0

The largest and longest-lived species of octopus in the world, the giant Pacific octopus feeds mainly on crabs, snails, shrimp, scallops, clams, and lobsters. It takes its food back to its den to eat and tosses any shells outside the entrance.

Mantle \_ The mantle is a sleeve of skin that surrounds the body, which contains the internal organs.

## Molluscs

Molluscs are the most species-rich group in the ocean, making up about a quarter of all known marine animals. From colossal squid to tiny sea slugs, molluscs are very diverse in size as well as habitat and habit.

All molluscs are soft-bodied, with a muscular foot, a head, and a fleshy mantle. Many have shells, while some species have lost their shell through evolution, enabling them to grow larger and move faster than their shelled relatives. Some are filter feeders, others graze on algae or sponges, and many are predators.

— Head

No match The octopus

can trap small sharks such as this North Pacific spiny dogfish.

Notest Contraction

About 280 suckers line each long arm. Octopus arms All octopus have eight strong arms. Unlike squid and cuttlefish, they do not have a separate pair of longer tentacles (see p.79).

## QUEEN SCALLOP

Aequipecten opercularis Location: Northeast Atlantic Shell length: Up to 9 cm (3<sup>1</sup>/<sub>2</sub>in)

The shell of the queen scallop can vary in colour. They live attached to the seabed until they have grown to about  $2 \text{ cm} (\frac{3}{4} \text{ in})$  in diameter, but from then on they become free-swimming.

Many eyes set round shell rim

## SEA SLUG

Hypselodoris infucata Location: Indo-Pacific Length: Up to 5 cm (2 in)

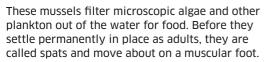


These sea slugs eat sponges but are not harmed by the sponges' chemical defences. Instead, they incorporate the toxic chemicals into their own body, making themselves distasteful to predators.

\_\_\_\_\_ Gills for breathing

## NEW ZEALAND GREEN-LIPPED MUSSEL

Perna canaliculus Location: New Zealand Shell length: Up to 26 cm (10<sup>1</sup>/4 in)







Metasepia pfefferi Location: Indo-Pacific Mantle length: Up to 6 cm (2<sup>3</sup>/<sub>8</sub> in)

Small and colourful, these cuttlefish are highly toxic. Perhaps because of this, it is one of the few species of cuttlefish that is active during the day, hunting its prey of fish, crabs, and shrimp.

> Females are bigger than males

> > FEMALE

## MIMIC OCTOPUS Thaumoctopus mimicus Location: Indo-Pacific Total length: Over 48 cm (19 in)

Earning its name for its ability to mimic other species, this octopus shapes itself to look like lionfish, sea snakes, jellyfish, flatfish (shown here), and many other marine animals.



Location: Indo-Pacific Mantle length: Up to 33cm (13in)

Bigfin reef squid have a large fin that runs most of the length of the mantle. They grow very fast but live for less than a year, spending their early days in big shoals. Like all squid, cuttlefish, and octopus, they squirt ink in self-defence.



Mantle

**PALAU NAUTILUS** Nautilus belauensis

Location: Palau (N.W. Pacific) Shell diameter: Up to 23cm (9in)




Like most nautilus, this species migrates to shallower water at night and feeds on shrimp, fish, and crabs. During daylight hours, they sink deeper to avoid becoming food themselves.

STRIPED PYJAMA SQUID Sepioloidea lineolata Location: Australia Mantle length: Up to 5 cm (2 in)



Foot

A species of bobtail squid, the striped pyjama squid is small and chubby. It spends a lot of its time buried up to its eyes in sand at the bottom of shallow seas, with arms tucked in, waiting to pounce on its favourite prey of shrimp and fish.




TIGER COWRIE Cypraea tigris Location: Indo-Pacific Shell length: Up to 15cm (6 in)



Arms drawn

This large omnivorous sea snail can extend the fleshy part of its body (the mantle) to cover its shell. It hides the mantle within its shell when it is threatened by predators.



O VENUS COMB

Murex pecten Location: Indo-Pacific Shell length: Up to 15 cm (6 in)

Ink jet

Many spines protect this snail from predators but also keep it from sinking down in the mud where it hunts for clams and other molluscs. To move, the snail uses its strong foot to raise its shell off the ground and slide away. Snail moves with its slender tip pointing forward

## 82 shallow seas • PEACOCK MANTIS SHRIMP

**460** The number of different mantis shrimp species.

## Amazing eyes \_

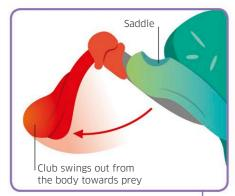
The mantis shrimp's compound eyes are among the most complex in the animal kingdom. Each fast-flickering eye can rotate independently on its stalk.

21111 111

Secret signals

Known as antennal scales, these paddle-like structures are used for sending visual signals that only other mantis shrimp can pick up.

Antenna for detecting chemical signals in the water



### **Club** action

When ready to strike, muscles inside the limb contract. This sets up tension in the part known as the "saddle", just behind the club. When the tension is released, the club swings out at very high speed, like an arrow released from a bow, creating forces thousands of times that of the mantis shrimp's own body weight.

Not strong enough \_ The snail's shell cannot withstand the 154-kg (340-lb) force per strike.

> Tasty snail Once the shell is broken,

Once the shell is broken, the mantis shrimp will eat the soft body inside. Bursting bubble adding shock wave to punch

### Handy tools

Good for gripping food, moving things, and burrowing, these front limbs are held up close to the body when not in use.

# Peacock mantis shrimp

Living in tropical waters, these colourful marine crustaceans may look a bit comical with their swivelling eyes and sudden darting movements, but they can throw a deadly punch.

There are many different species of mantis shrimp, grouped into two types based on the shape of their "weapons" – a set of limbs at the front of their body used for killing prey. The peacock mantis shrimp belongs to the smashers, which have two club-like limbs that strike through the tough shells and exoskeletons of their favourite foods. The other type of mantis shrimp are the spearers, who spear fish and worms for their meal. Peacock mantis shrimp live in burrows or in rock crevices, keeping their home tidy and sometimes disguising the entrance with bits of loose corals and stones. They may live for over 20 years.

## Smash-up dinner

The peacock mantis shrimp uses the club-like heels of its large second pair of limbs like hammers to break shells. When it strikes, the club moves so quickly through the water that some of the water vaporizes (turns into a gas), creating a bubble that then quickly bursts. This sends a shock wave through the shell in addition to the impact of the punch itself.

## CRUSTACEAN

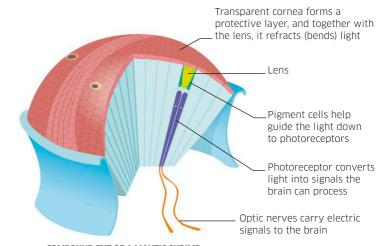
## **PEACOCK MANTIS SHRIMP** Odontodactylus scyllarus

Location: Indo-Pacific Length: 17 cm (6<sup>3</sup>/<sub>4</sub> in)

Diet: Shrimp, crabs, clams, mussels, snails

## **Mantis vision**

Mantis shrimp have compound eyes. These consist of thousands of small units, each made up of a cornea, a lens, pigment cells, and photoreceptors. The units work together, building a very wide-angled view of their surroundings. The range of light wavelengths the mantis shrimp eye can detect, from ultraviolet to near-infrared, far exceeds that of a human eye.



COMPOUND EYE OF A MANTIS SHRIMP

Limbs for cleaning eyes and body

Front limbs \_\_

A female mantis shrimp uses her front limbs to hold her many pink eggs for defence or killing prey

Clubs, tucked in when not used

Swimming limbs also beat to keep water passing over the gills

Limbs used to

swim backwards

## Legs for all occasions

Mantis shrimp have lots of different limbs, known as appendages. Apart from their two clubs, they have one pair for cleaning themselves, three pairs for holding and burrowing, three pairs for walking, five pairs for swimming, and one paddle-like pair for swimming backwards.

limbs

## 84 shallow seas • CRUSTACEANS

## **800,000** The number of eggs a giant tiger prawn can produce in a single spawning.

### Spiny antenna

Like other crustaceans, the spiny lobster has four antennae that act as sensors. Two are longer than its body and covered in spines.

Protective spines

Carapace Covering the head and front part of the body, the shieldlike carapace is the largest plate of a crustacean's external skeleton.

Smaller antennae

## **PORCELAIN CRAB**

Neopetrolisthes maculatus Location: Indo-Pacific Carapace width: Up to 1 cm (3/8 in)

Tipy and flat hadiad neverlain evaluation

Tiny and flat-bodied, porcelain crabs hide among sea anemones. The anemone's stinging tentacles protect the crab from predators and in return the crab nips at anything threatening the anemone. Lots of legs -All lobsters are decapods, meaning they have 10 legs.

## Crustaceans

Crabs, lobsters, crayfish, shrimps, prawns, krill, and barnacles are among the 67,000 species of crustaceans discovered so far, probably only a tiny fraction of the total number that exist. Most crustaceans live in water, the majority in salty seas.

Crustaceans belong to the same group of animals as insects – they are invertebrates (animals without a backbone) but their bodies are supported by an external skeleton. This gives them a hard protective casing, but means that they have to shed their skeleton as their body grows. Some marine crustaceans can swim, but many mostly walk on the seabed.

## **GIANT TIGER PRAWN**

Penaeus monodon Location: Indo-Pacific Length: Up to 30cm (12in)

When they are young, these prawns live in sandy estuaries and mangroves, only moving into deeper waters as adults. They feed on debris on the seafloor, occasionally taking a worm or another crustacean.

## **ANEMONE SHRIMP**

Periclimenes sagittifer Location: N. E. Atlantic, E. Mediterranean \_ Length: Up to 2.5 cm (1 in)

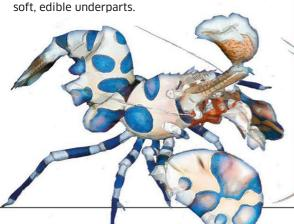
י - ר

By making its home among the long, stinging tentacles of the snakelocks anemone, this little shrimp is sheltered from predators. It is not known whether the shrimp offers benefits to the anemone in return.

## HARLEQUIN SHRIMP

Hymenocera picta Location: Indo-Pacific Length: Up to 5 cm (2 in)

These beautiful shrimps feed almost exclusively on starfish. Usually found living in pairs, the shrimps work together to turn over a starfish to get at its





- Andred March as

**9.7 million** tonnes (10.7 million tons) of crustaceans are consumed by humans each year.



## CARIBBEAN SPINY LOBSTER

Panulirus argus Location: Atlantic, Caribbean, Gulf of Mexico Length: Up to 60cm (23<sup>5</sup>/<sub>8</sub>in)

Unlike some lobsters, spiny lobsters lack large claws. They feed on snails and small molluscs called chitons, and will also eat dead animals they find on the ocean floor. Females carry their eggs on the underside of their abdomen. When the larvae hatch, they swim freely for about a year before settling in seagrass beds. As adults, each autumn they march in single file towards deeper waters to spawn.


> Made for walking The jointed legs are used for walking on the seabed.

## SHAME-FACED CRAB

*Calappa calappa* **Location:** Indo-Pacific **Carapace width:** Up to 15 cm (6 in)



Named for the way its claws fold up to cover its face, this crab can burrow quickly to avoid predators. It specializes in feeding on molluscs such as clams, using the pincers at the end of its claws to prise open or break their shells.



## JAPANESE SPIDER CRAB

Macrocheira kaempferi Location: Coasts of Japan and Taiwan Carapace width: Up to 40 cm (15<sup>3</sup>/4 in)



If its long legs are added to its carapace width, this crab can reach an impressive total width of 3.7 m (12 ft). Japanese spider crabs are rarely found at depths of less than 50 m (165 ft).



 $\bigcirc$ 

Lepeophtheirus salmonis Location: Pacific, Atlantic Length: Up to 1cm (<sup>3</sup>/<sub>8</sub>in)

This parasite is usually found on salmon. The fish louse attaches itself to the fish, feeding on its mucus, skin, and blood. Fish lice are found in natural conditions, but they breed faster in salmon farms, where they can rapidly spread out of control.

Body

**Future generation** This female fish louse is carrying her eggs in two long strings.

**BRISTLED SPONGE CRAB** 

Austrodromidia octodentata Location: Southern Australasia Carapace width: Up to 8 cm (3<sup>1</sup>/<sub>8</sub> in)

Like all its sponge crab relatives, this bristly species uses sponges as protective camouflage. It carries the sponge on its back, holding it in place with its rearmost pair of legs.



## **DECORATOR CRAB** *Camposcia retusa* **Location:** Indo-Pacific **Carapace width:** Up to 3 cm (1<sup>1</sup>/<sub>4</sub>in)

Decorator crabs fool their enemies by camouflaging themselves with items from their surrounding environment. They snip off tiny scraps of algae, sponges, and even anemones, and attach them to their shell and limbs. The small bristles on a decorator crab's body hold the disguise in place.



## ACORN BARNACLE

Balanus glandula Location: Pacific coast of N. America Diameter: Up to 2 cm (<sup>3</sup>/<sub>4</sub> in)

This species is found in large numbers in the upper and middle shore level. Like other barnacles, when covered by water it filter feeds using its hairlike cirri. At low tide, the cirri retract inside the shell.

Closed in Layers of chalky shell protect the soft body inside.

## **COMMON LOBSTER**

Homarus gammarus Location: East Atlantic, Mediterranean, Black Sea Length: Up to 65 cm (25<sup>5</sup>/s in)



These large lobsters prefer to live on rocky seafloors, spending their days hiding in little caves or crevices. They emerge at night to feed on invertebrates such as crabs, molluscs, sea urchins, and starfish.



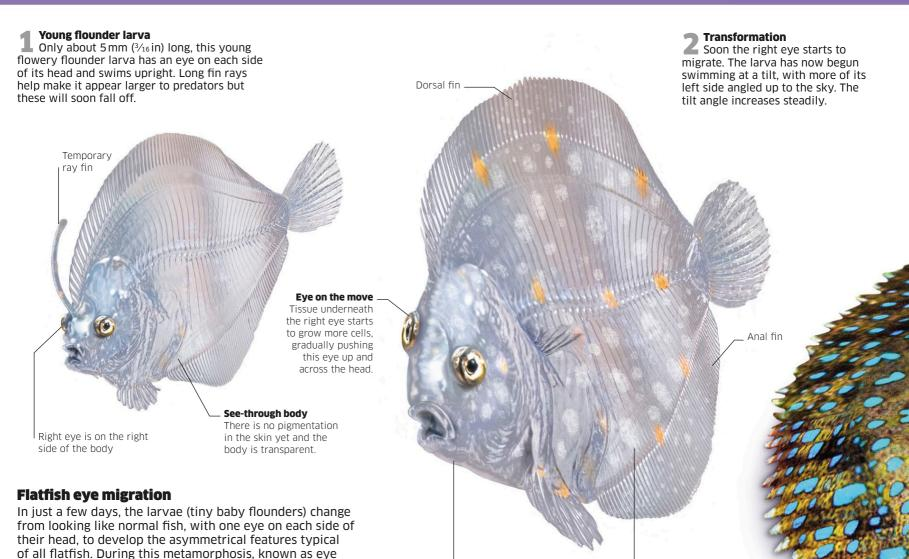
All dressed up Even the legs are covered as part of this crab's disguise.



# Horseshoe crab

Having changed little in over 400 million years, horseshoe crabs are like "living fossils". They are more related to spiders than true crabs.

Horseshoe crabs spend most of their life walking along the sandy ocean floor, eating worms and molluscs. But during the breeding season, they head for beaches where the females lay their eggs. They have a unique swimming style, moving upside down and at an angle using their long tail as a rudder, like this horseshoe crab in the Pacific Ocean. This reveals body parts normally hidden beneath its helmet-like shell, such as the waving jointed legs and the gill flaps that help it swim.



**Swimming angle** At this stage, the flounder swims at an angle of around 20°.

Signs of pigmentation The skin on the left side of the body begins to get some colour.




migration, the skull bones of the fish are still relatively

soft and pliable, and shift to let one eye migrate from

one side of the skull to the other.

## Swimming style

Although flowery flounders typically "crawl" along the bottom using the dorsal and anal fins that line their body, they also swim when needed. They undulate their body and use their dorsal, anal, and tail fins for propulsion. They never stray far from the bottom while swimming.



## Spot the flounder

Like all flounders, flowery flounders can quickly change colour to match their background. This helps them hide from predators, as well as approach prey of their own without being seen. They also bury themselves in sand for extra camouflage, totally blending in with the seabed.

### Pectoral fin \_

Often raised for a sudden take-off, the long pectoral fin is folded flat down when not needed.

Dorsal fin

The dorsal (back) fin ends up on one side, flat on the seabed. Tail, or caudal fin

### Adult flounder

Once eye migration is complete, juvenile flowery flounders settle flat on the bottom, but they are still only about 35 mm (1<sup>3</sup>/<sub>8</sub> in) long. They don't become large mature adults, like the one shown here, for around one year. By then they will have grown to 10 times the size, and still continue to grow.

> Anal fin Opposite the dorsal fin, the anal fin now also sits along one side of the body.

# **Flowery flounder**

Part of the large flatfish family, flowery flounders belong to a group known as left-eyed flounders. This is because, as adults, both their eyes sit on what looks like their back but actually is the left side of their flat body.

These fish are not born this way but transform in an astonishing process known as eye migration. At the same time, they also become bottom-dwelling as they settle sideways on the seabed. Flounders spend most of their time partially hidden in the sand, with only their swivelling eyes sticking out and scanning for prey.

## Eyes on stalks

Positioned on short, thick stalks, the flounder's eyes can each rotate 180° independently of one another. This gives the fish a very large field of vision.

## FISH FLOWERY FLOUNDER

Bothus mancus Location: Tropical Indo-Pacific, east Pacific Length: Up to 51cm (20in) Diet: Small fish, crabs, shrimp

### Multitasking fins

Propelling the flounder when it swims, these fins can also be used for "walking" on the seafloor.

#### Spots of colour

The adult flowery flounder can make its blue spots look very bright.



# Seabed fish

Fish that live near or on the seabed are known as demersal fish. They are divided into two groups – those that spend most of their time lying right on the bottom and those that swim just above it.

Bottom dwellers come in all different shapes and sizes, and can be found anywhere from shallow waters to the deeper ocean. Many have flat bodies that allow them to lie on the bottom, while others bury themselves deep in the sand, with only their eyes uncovered to watch for passing predators and prey. Those with upturned mouths can grab prey as it

swims by, while a downturned mouth is useful for digging things out of the seabed.

## LEAFY SEADRAGON

Phycodurus eques Location: Southern Australia Length: Up to 35 cm (13<sup>3</sup>/<sub>4</sub> in)



The leafy seadragon belongs to the same family as the seahorse. It has a slender, pipe-like mouth that it uses to suck up tiny organisms. The seadragon's brownish-green, leaf-like body parts make it hard to spot among seaweed and kelp. Females lay their eggs under the tail of the males, who carry them until they hatch.

> Spines for defence

Camouflage Semi-transparent lobes of skin look like seaweed.

## **SPOTTED GARDEN EEL**

Heteroconger hassi Location: Tropical and sub-tropical Indo-Pacific Length: Up to  $40 \text{ cm} (15^{3}/_{4} \text{ in})$ 

> Living in big groups, the spotted garden eel sits in its burrow with a third of its body poking out, facing the current and catching food as it drifts by. When threatened, it quickly withdraws inside.

O ANGLER FISH

Lophius piscatorius Location: Northeast Atlantic, Mediterranean Sea Length: Up to 100cm (40in)

The spines on the angler fish's head have evolved into "lures". The angler fish lies on the seabed, half buried in mud or sand, waving its lures about to make it look like small wiggling fish. Any fish coming in to investigate becomes a meal itself.



Lure

## MANYTOOTH CONGER EEL

Conger triporiceps Location: Tropical western Atlantic Length: Up to 80 cm (31<sup>1</sup>/<sub>2</sub> in)



Toothless snout

The manytooth conger eel is commonly found searching out prey around rocky seafloors or coral reefs near islands. After hatching, it can spend up to a year as a tiny, transparent, flat larva that looks nothing like an adult conger.

> Several fins are merged together, forming one continuous fin

The body is covered with bony plates instead of scales

## **ALLIGATOR PIPEFISH**

Syngnathoides biaculeatus Location: Indo-Pacific Length: Up to 29 cm (11<sup>3</sup>/<sub>8</sub> in)



Found in colours from yellowish green to brown, the thin, grass-shaped alligator pipefish blends in among seagrass or seaweed. To look even more grass-like, it spends a lot of time in a near vertical position with its head pointing down. A poor swimmer, it uses its flexible tail to anchor itself to the vegetation so as not to get swept away by strong currents.

## ATLANTIC COD Gadus morhua

**Location:** North Atlantic, Arctic **Length:** Up to 1 m (3<sup>1</sup>/<sub>4</sub>ft)

The Atlantic cod spends its days in schools swimming about 30-80m (98-262 ft) above the sea bottom. However, as it gets dark, these groups break up and individuals swim down to feed on invertebrates and smaller fish that live on the seabed – including juveniles of their own species.



## STRIATED FROGFISH

Antennarius striatus Location: Tropical and subtropical oceans Length: Up to 10 cm (4 in)

0

Specially evolved leg-like fins allow this bottom dweller to "walk" along the ocean floor. Snatching prey in ferociously fast movements, the frogfish stretches its mouth so much that it can swallow fish the same size as itself.



## SPLENDID TOADFISH

Sanopus splendidus Location: Cozumel Island, Mexico Length: Up to 24 cm (9<sup>1</sup>/<sub>2</sub> in)



This brightly coloured member of the toadfish family feeds on fish, snails, and marine worms. It is often found lurking beneath coral outcrops or near rocky caves, with only its mouth sticking out.

## ATLANTIC STARGAZER

Uranoscopus scaber Location: Northeast Atlantic, Mediterranean Sea Length: Up to 22 cm (85% in)



Like other fish in the stargazer family, the Atlantic stargazer has eyes on the top of its head that are pointed skywards. It is well adapted for lying buried on the seafloor with only its eyes exposed. It has a special organ that can generate sound and electric pulses, used for defence and communication.



## O ATLANTIC HALIBUT

*Hippoglossus hippoglossus* **Location:** North Atlantic **Length:** Up to 4.7 m (15<sup>1</sup>/<sub>2</sub> ft)



Endangered due to overfishing, the Atlantic halibut is the largest flatfish in the world. The maximum reported weight is 320kg (705lb). When it is small, it eats mostly invertebrates, switching to a more fish-based diet as it grows.



**THORNBACK SKATE** *Raja clavata* 

**Location:** Eastern Atlantic, southwest Indian Ocean, Mediterranean Sea **Length:** Up to 85 cm (33<sup>1</sup>/<sub>2</sub> in)

A ridge of enamel-covered, thorn-shaped denticles (see p.92) runs along the back of the thornback skate. Females even have a thorny underside. Young skates stick near to shore while adults head to deeper waters, coming into shallower water only in spring and summer.



**ROCKSUCKER CLINGFISH** *Chorisochismus dentex* 

**Location:** Southeast Atlantic **Length:** Up to 30cm (12 in)

The rocksucker lives in very shallow waters even within the intertidal zone. It can cling to rocks with fins that work like sucker pads, and uses its large fang-like teeth to pick off the limpets that are also sticking to the rocks.

# **Great hammerhead**

Largest of the nine different species of hammerhead sharks, the great hammerhead has a wide, straight "hammer" and a tall dorsal fin. Formidable hunters and swimmers, these sharks make long seasonal migrations, moving from warm waters to cooler ones during the summer months.

The great hammerhead shark is a critically endangered species, having long been targeted for its dorsal fin, which is used for shark fin soup and as medicine in some countries. Because hammerheads are slow to reproduce – females carry their young for 11 months, and only breed once every two years – it is hard for the species to recover from overfishing.

## **Superb swimmer**

A hammerhead is always on the move – if it stops swimming it suffocates, as water does not flow over its gills if it stays still. Its light skeleton and body shape make it a very efficient and fast swimmer. To turn, it changes the angles of its fins to alter the flow of water over its body.

### Dorsal fin

This large fin helps stop the shark from rolling side to side but also helps it make sharp turns. -

kg (1,280 lb) - the weight of a

large adult great hammerhead.

#### Shark skin

A close-up of shark skin reveals tough, V-shaped scales. Called dermal denticles, these are structured in the same way as teeth and covered by a layer of enamel. This helps reduce drag and turbulence.



A second dorsal fin stabilizes the back end of the shark

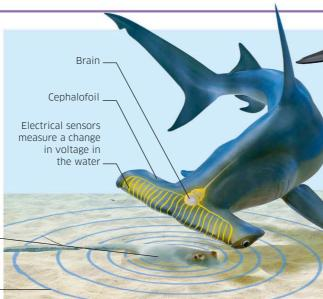
Tailfin This is the shark's propeller, moving side to side to push the shark forwards. Hammerhead tailfins have two unevenly sized lobes, the upper one always larger than the lower one.

## Locating prey

When hunting, great hammerheads swim near the seabed, making broad back and forth movements with their head, as though they are scanning the ocean floor. This is because in addition to sight and smell, they have tiny electrical sensors on their cephalofoil. These detect the electric impulses of their prey, helping the shark to find food hiding in the sand.

Stingray hidden in the sand

Electric field formed by pulses produced by the stingray's muscles -



**Pelvic fin** A pair of pelvic fins help the shark turn,

roll, and move up

and down.

#### **Countershading** The shark's pale

underside makes it less visible against the sunlit surface, and hard for fish or other prey to spot when it approaches from above. Eye

## **30,000** The number of teeth a shark can get through in a lifetime.

#### Nostril

Water flows in through the nostrils, where sensory cells detect chemicals in the water, such as those associated with blood.

#### **Electrical sensors**

A network of jelly-filled pores, called ampullae of Lorenzini, lies along the hammer. The pores help sharks detect electric fields, such as those generated by fish moving in the water.

#### Handy hammer

The broad, flattened hammer-shaped head is known as a cephalofoil. Supported by a wide cartilaginous skull, it contains key sensory organs.

#### Smell detector

Behind each nostril is a large sac full of sensory cells that pick up different smells. This gives hammerheads an extremely good sense of smell.

## Skull

Nostril

### Optic nerve

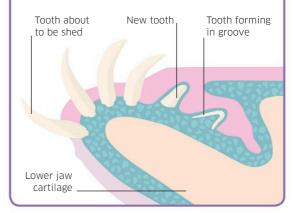
The optic nerve connects the eye to the brain. In hammerheads, it may be up to 30 cm (12 in) long.

#### Eye

The position of the eye at the end of the head enables the hammerhead to see 360° in all directions – above, below, behind, and in front.

mmmm

### LOWER JAW OF GREAT HAMMERHEAD SHARK



#### **Bright new teeth**

Unlike human teeth, shark teeth don't have roots and are not embedded in the jaw, but sit in soft tissue and are replaced constantly. As new teeth form inside a groove in the gum and are pushed out, as on a conveyor belt, old teeth fall out.

### **Pectoral fin**

These large fins act like wings of a plane. When angled up, they generate lift as the shark swims forwards.

#### **Gill slits**

To breathe, hammerheads take in water through their mouth as they swim. This water flows over the gills in their mouth and then out again through the gill slits in the skin.

## **GREAT HAMMERHEAD**

Sphyrna mokarran

FISH

Location: Warm temperate and tropical waters

**Length:** Up to 6 m (19<sup>2</sup>/<sub>3</sub>ft)

Diet: Rays, invertebrates, fish, sharks

Cartilaginous skeleton Cartilage is a rubbery tissue that is lighter and more flexible than bone.

an

# Sharks

There are more than 500 shark species – the smallest is as long as a pencil, the largest is longer than a city bus. They all have a skeleton made of a springy material called cartilage, rather than hard bone, and all have an acute sense of smell.


Sharks are as varied in their habits as they are in size and appearance. Many spend nearly all of their time in shallow waters, cruising coastlines or coral reefs. Others live in deeper waters, only visiting warmer shallow seas in winter or to take advantage of seasonal food sources such as seal pups or migrating fish. Some sharks are swift and skilled predators, while others feed on microscopic organisms that they filter from the water, or munch on hard-shelled molluscs that live on the seafloor.

**TIGER SHARK** 

Galeocerdo cuvier Location: Warm waters worldwide Length: Over 5.5 m (18 ft)



The distinctive dark stripes that give the tiger shark its name are far more prominent in younger animals, and fade with age. Tiger sharks eat a huge variety of food, from sea snakes and squid to seals and dolphins.



## **BLACKTIP REEF SHARK**

Carcharhinus melanopterus Location: Indo-Pacific **Length:** Up to 2 m (6<sup>1</sup>/<sub>2</sub>ft)

This is one of the most common shark species to be found around shallow coral reefs. Blacktips tend not to roam far, preferring to stay in the same area for several years. They typically eat molluscs such as squid and octopus, fish, and crustaceans.


## **TAWNY NURSE SHARK**

Nebrius ferrugineus Location: Indo-Pacific **Length:** Up to 3.2 m (10<sup>1</sup>/<sub>2</sub>ft)



Location: Worldwide Length: Over 10m (33ft)

With its gigantic mouth gaping wide, the filter-feeding basking shark swims slowly at the surface, taking in water and trapping plankton, including fish larvae and other tiny prey. These minute organisms are caught by bristles called gill rakers.



Tawny nurse sharks spend their days piled on top of each other inside sea caves or under rocky ledges. At night, they emerge to feed by sucking out octopus, sea snakes, fish, and invertebrates from their burrows and crevices.

## **BULL SHARK**

0

Carcharhinus leucas Location: Warm coastal waters **Length:** Up to 3.4m (11<sup>1</sup>/<sub>6</sub>ft)



Found in shallow coastal areas, bull sharks are unique in being able to thrive in both salt and fresh water and have been known to swim far up rivers. They eat a wide variety of animals.

> Spines sit at the front of each dorsal fir

**HORN SHARK** 

Heterodontus francisci Location: Pacific coast of N. America **Length:** Up to  $1 \text{ m} (3^{1/4} \text{ ft})$ 

This nocturnal hunter feeds on molluscs, starfish and urchins, and crustaceans. The horn shark has a powerful bite that cracks through the shells of its prey. Relatively small and slow-moving for a shark, this species has large spines on its dorsal (back) fins for defence.

**13** The approximate number of shark species discovered so far.

## 50 tonnes (500 tons) – the amount of water a basking shark filters through its gills every hour.

COOKIECUTTER SHARK Isistius brasiliensis Location: Warm waters worldwide Length: Up to 56 cm (22 in)

 $\bigcirc$ 

This little shark is a parasite. It uses its uniquely shaped mouth like a pastry cutter to bite out pieces of flesh from other fish and marine mammals without intending to kill them. It feeds at dusk, moving up from the deeper ocean to near the surface.



ANGEL SHARK Squatina dumeril Location: Eastern USA, Caribbean Length: Up to 1.5 m (5 ft)



Sometimes mistaken for a ray or skate because of its flattened body, the angel shark often lies buried on the seafloor, waiting to snatch passing fish or squid. It lives in shallow seas in summer and autumn, then moving to deeper water for winter and spring.

## COMMON SAWSHARK

0

*Pristiophorus cirratus* **Location:** Southern Australia **Length:** Up to 1.5 m (5 ft)

Also known as the longnose sawshark, this species has a long snout ringed with sharp teeth and often swims in large groups. It feeds on small fish and crustaceans, using the whisker-like barbels on its snout to detect prey, and its sharp teeth to slash at its victims.

Seal prey

**GREAT WHITE SHARK** 

Carcharodon carcharias Location: Worldwide Length: Up to 6 m (195% ft)

Great whites live in coastal and offshore waters all round the world and can tolerate a range of temperatures from 5°C to 25°C (41-77°F). Females are usually larger than males. Unlike many sharks, great whites regularly lift their head above water and have been seen taking birds from the surface.

Barbels contain taste buds for sensing prey—

## **CHAIN CATSHARK**

Scyliorhinus retifer Location: Northeast Atlantic Ocean, Gulf of Mexico, Caribbean Sea Length: Up to 59 cm (23<sup>1</sup>/<sub>4</sub>in)

The beautifully marked chain catshark spends its days resting on the seabed, but becomes active at night to feed on squid, fish, and crustaceans. This species is biofluorescent – it absorbs the blue light of the ocean, making its skin glow green.





Chiloscyllium plagiosum Location: Japan, Southeast Asia Length: Up to 95 cm (37<sup>3</sup>/<sub>8</sub> in)

This nocturnal shark feeds on fish, small crabs, and shrimp around shallow coral reefs. Preyed on by larger sharks, it has a narrow enough body to take refuge in small crevices. Bamboo sharks are often captured as aquarium pets, which may eventually threaten their numbers.

# Sardine run

Most winters, a spectacular event takes place off the coast of South Africa. This is the sardine run, when millions of migrating sardines attract lots of hungry predators in a frenzied feast.

Fish often form groups, called shoals. Sometimes, a shoal swims in close formation, synchronizing every move. This behaviour, known as schooling, is used when fish migrate or to deter predators. Sardine runs occur in many places across the world, but the South African shoals are among the largest, although the number and sizes vary from year to year. Jackass penguin

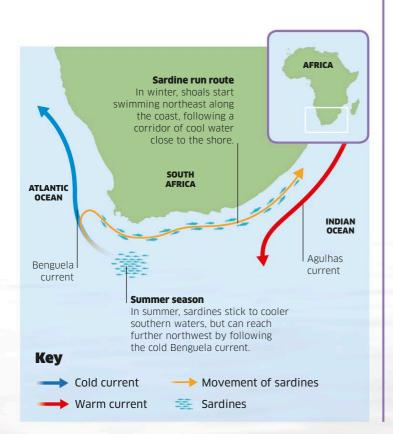
Penguins are fast, agile swimmers but must beware of becoming prey themselves for fur seals and sharks.

## **Baitball break-up**

Large shoals of migrating sardines quickly attract the attention of predators. When the sardines sense predators nearby, their response is to confuse them by swimming closer together, packing themselves into tight spheres called baitballs. Common dolphins are usually the first at the scene, working to push the sardines closer together and up towards the surface, leaving them no place to go. Soon other predators come to take part, both from the surrounding sea and the air above. As they attack, the baitball breaks up.

## Going with the cold flow

Sardines prefer lower temperatures, and in summer they are restricted to cool waters off South Africa and in the chilly Benguela current to the west. In winter, coastal seas up the eastern coast get cold enough for the sardines to migrate further north to spawn – something they do in their millions. Afterwards, they probably return south in the deeper, cooler waters beneath the warm Agulhas current.



## Cape fur seal

Hunting in small groups, fur seals swim straight through the baitball, snatching at prey.

#### Baitball

This formation confuses predators' senses and makes it harder for them to single out individual prey.

## Bronze whaler shark

These sharks work with each other to herd prey fish closely together, and then take turns swimming through the baitball to grab any fish they can.

#### Cape gannet

Hitting the water at speeds approaching 120 km/h (75 mph), this large seabird dives straight into the baitball, then swims back up towards the surface, swallowing its catch on the way.

## Predators such as sharks have their best chance of

Breaking up the ball

seizing prey when they can break up a baitball into smaller groups.

Lateral line

#### Long-beaked common dolphin

Pods of dolphins follow the shoals, cleverly herding sardines together in an ever tighter group before snatching their share.

## Sardine

There are many species of fish commonly referred to as sardines or pilchards. The Southern African pilchard can be up to 30cm (12in) long.

## **The lateral line**

Fish have good vision, but they need additional senses to help them keep very close without crashing into each other when they move in a school. All fish have a lateral line, which is a system of sensory channels running around the head and along the body. The channels have highly sensitive hair cells that detect tiny changes in water currents to help the fish coordinate their movements.

# **Coral reef**

So large they are visible from space, coral reefs are built up over thousands of years by living, growing corals. Hotspots of marine life, reefs also protect coastlines from tropical storm waves.

Corals, consisting of many connected tiny coral polyps, are invertebrate animals and most need sunlight to stay healthy. Together with sponges and other reef-forming organisms they provide a habitat for other living things. Their structure creates perfect habitats for algae and tiny invertebrates. These attract an abundance of different species coming here to feed, each adding their own colours, shapes, sounds, and visual displays to the vibrant scene.

## Day and night on the reef

During the day, the reef is busy with many kinds of colourful fish. They spend their time grazing and protecting their territory. Beneath ledges and in crevices, nocturnal fish can be found resting. At night, most herbivores seek shelter and more carnivorous fish come out to hunt. Night time is also when most corals open their polyps to feed.

**Regal angelfish** This angelfish likes to feed on

sponges: simple, animals that look like plants and are attached to the reef bed.

**Chromis** . These small fish school above the coral to feed on plankton.

Sea fan

Sea fans are soft corals. They don't produce a hard calcium carbonate skeleton.

Brain coral The round shape and curly grooves of this sturdy coral make it look a bit like a brain. It doesn't feed during the day, so keeps its tentacles retracted until night time.

Shark hideout . Whitetip reef sharks spend their days resting in caves and under reef ledges. Longnose butterfly fish These fish chase away any intruders from their patch of coral.

Sea slug

Often poisonous, sea slugs cruise the reef

munching on sponges.

Polyp\_\_\_\_\_\_Skeleton

### Coral colony

Corals are large groups of tiny animals called polyps living together, connected by living tissue. The polyps secrete a mineral called calcium carbonate, forming the hard skeleton that gives the colony its shape.

DAY-TIME REEF

**Parrotfish** This parrotfish feeds on corals and the algae living inside them.

MANA MARK

Tube sponge

Yellow tang

The bright yellow is a day-time colour – at night it fades while a prominent white stripe develops.

NIGHT-TIME REEF

Whitetip reef sharks on the hunt These nocturnal predators hunt in groups, seeking out fish hiding in coral crevices.

Squirrelfish

Hidden during the day, squirrelfish come out at night to feed on crabs and shrimp.

#### Soldierfish

Large eyes help these fish see in low light as they cruise above the reef to catch tiny crustaceans in the plankton floating by.

Filter-feeding brain coral with open polyps



Sleeping parrotfish

The parrotfish covers itself in a protective bubble of mucus that helps mask its scent.

### **Coral feeding time**

Like most corals, the black sun coral feeds at night. Its polyps open to extend their delicate stinging tentacles to capture plankton that floats by.

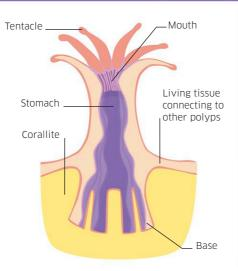
Moray eels hunt at night, smelling out their prey.

With venomous spines as defence, sea urchins

crawl out across the reef to graze on algae.

## Coral polyp

Each polyp on a coral is an individual organism. Its tentacles, only visible when the polyp is open, contain special stinging cells to immobilize its prey - plankton and small fish. The tentacles transfer the food to the central mouth. Each soft polyp sits within its own casing, a tiny part of the skeleton called corallite. As polyps grow, they add more minerals to the coral's skeleton, making it grow thicker.



Sea urchin

## **Coral bleaching**

Microscopic algae called zooxanthellae live within the coral's tissues, helping to feed the coral by using sunlight's energy to make food. If water temperatures rise as little as 1°C (1.8°F) above average, the coral may expel the algae. This leads to bleaching. Unless more algae move in within a short period of time, the coral may die, leaving only a pale skeleton.



**1,218** The recorded number of parasites a single cleaner wrasse can eat in a day.

### **Cleaning stations**

Cleaning stations are areas, often on reefs, where aquatic animals know they can come to get cleaned of parasites, algae, and dead tissue by other animals. Animals that come to these stations are known as "clients".

### **Useful relationship**

FISH

This tomato grouper benefits from having parasites and dead tissue picked from its body. In return, the wrasse get a good meal. Once the grouper has gained the attention of this cleaning crew, it assumes a relaxed position that shows the cleaners that it is safe to start work. Each client species has its own relaxed pose.



#### **Queuing up**

Clients will queue at cleaning stations. While they do, they watch the cleaners at work. If the cleaner-fish cheats and takes a nip of the client, those in the queue might decide to go elsewhere. Here a green sea turtle waits for yellow tang to finish off the client in front.



### **Cleaner shrimp**

Fish aren't the only group of cleaners in the ocean. There are also species of shrimp that specialize in removing parasites from clients such as this moray eel. Cleaner shrimp are often found at coral reef cleaner stations, sometimes even alongside cleaner wrasse.

#### Greeting

111111

Cleaner wrasse greet their potential clients with dance-like behaviour that involves bouncing their tail up and down, especially when the client is new, or the cleaner wrasse is a juvenile and so more likely to be eaten.

## **BLUESTREAK CLEANER WRASSE**

Labroides dimidiatus Location: Indian and Pacific oceans Length: Up to 14 cm (5<sup>1</sup>/<sub>2</sub> in) Diet: Crustacean parasites, dead skin, mucus

## **Cleaner wrasse**

Cleaner wrasse earn their name from their unusual feeding behaviour. Working together in groups called "units", these fish are specialists in picking off and eating parasites, dead skin, and mucus from other fish.

A unit can consist of one male accompanied by several females, of one male and one female, or of juveniles only. All cleaner wrasse are born female. When a male dies, the largest female will turn into a male and take his place. If a male loses all the females in his unit, he will pair with the first cleaner wrasse he finds, including another male. If this happens, the less dominant male of the pair will turn back into a female. Cleaner wrasse spend their whole life on coral reef cleaning stations in shallow tropical coastal waters.

## **Protractile jaws**

The mouths of cleaner wrasse extend out letting them grab parasites, as if with a pair of tweezers, then drawing them into the mouth.

#### Recognizable uniform

At a distance, clients recognize adult cleaner wrasse by the prominent black stripe down each side. GERTH

Clean eyes Dead skin and parasites are even removed from around the client's eyes.

TIL

0000

Const

**Risky business** The client fish opens its mouth wide to let the cleaners get right inside. It doesn't eat the wrasse because it prefers a clean-up to a quick snack.

On the menu

On the menu The cleaners eat parasites called gnathiids. These tiny crustaceans spend part of their juvenile stage feeding on blood by attaching themselves to the skin or gills of a fish.



Joining the crew This young female has begun changing into adult colours.

# **Reef life**

Often called the tropical forests of the sea, coral reefs shelter a huge variety of species. Their complex structures make homes, and feeding and hunting grounds, for many colourful invertebrates and fish.

Growing in warm waters around the globe, vibrant reefs support a large number of life forms. Microscopic marine algae, which create their own food from sunlight, grow in abundance. Countless small invertebrates and fish feed on these tiny organisms and, in turn, attract larger fish to the reef and are eaten themselves.

0

 $\bigcirc$ 

### O CHINESE TRUMPETFISH

Aulostomus chinensis Location: Indo-Pacific, excluding the Red Sea Length: Up to 80 cm (31<sup>1</sup>/<sub>2</sub> in)




Trumpetfish are lie-in-wait predators. They hide behind a coral or a sea fan until a small, unsuspecting fish comes within range. Then, using their paddle-like caudal (tail) fins to propel their long bodies, they burst out of cover and snatch their prey.

> Mouth opens wide to suck in prey

## CROWN-OF-THORNS STARFISH

Acanthaster planci Location: Indo-Pacific Diameter: More than 70 cm (27<sup>1</sup>/2in)

With up to 23 arms covered in toxin-filled spines, the formidable crown-of-thorns starfish feeds on coral. An increase in its population, combined with the rise in ocean temperatures due to climate change, has destroyed some coral reefs.



## **CHRISTMAS TREE WORM**

Spirobranchus giganteus Location: Tropical oceans worldwide Length: Up to 3.8 cm (1<sup>1</sup>/<sub>2</sub> in)



This worm builds a chalky tube, buried in the coral, to live in. It extends a twin spiral "Christmas tree" of tentacles above the coral surface for breathing and to capture plankton for food as it floats by. If threatened, the worm retreats rapidly into its tube.



VELLOW-LIPPED SEA KRAIT Laticauda colubrina Location: Indo-Pacific Length: Up to 1.5 m (5ft)

Hunting eels in shallow reefs, this venomous sea snake returns to land to digest its meal. As it grows, it also sheds its skin on land. Females like to eat large congers, while males prefer a diet of small moray eels.

## ATLANTIC GOLIATH GROUPER

*Epinephelus itajara* **Location:** Tropical coastal Atlantic **Length:** Up to 2.5m (8<sup>1/4</sup>ft)

Looking for prey, this large fish cruises slowly around the reef. It searches for crustaceans, particularly spiny lobsters, but also turtles, octopus, and fish, and often rests in caves or shipwrecks.

> Large mouth makes – it easy to swallow prey whole

## CARPENTER'S FLASHER WRASSE

Paracheilinus carpenteri Location: Western Pacific Length: Up to 8 cm (3<sup>1</sup>/<sub>8</sub>in)



This fish gets its name from the way the males of the species use speed and displays of colour to try to impress the females. Their courtship ritual involves dashing from a reef into open water, "flashing" their fins while briefly making their colour patterns stronger and brighter. 6

#### MANDARINFISH Synchiropus splendidus **Location:** West Pacific **Length:** Up to $7 \text{ cm} (2^{3/4} \text{ in})$ These fantastically coloured fish live in small groups in the rubble around coral reefs. They are very rare among vertebrates in producing their blue colour with skin pigment rather than by reflecting blue light. A coating of foul-smelling mucus deters **STRIPED BURRFISH** predators. Chilomycterus schoepfi Location: Western Atlantic Length: Up to 28 cm (11 in)

SNAPPING SHRIMP

Using its large claw, this candy-striped snapping shrimp digs a burrow in the rubble around reefs. Here it lives alongside a fish called a goby. The goby is the same size, or bigger, than the shrimp, and has better eyesight, so if it dives for shelter in the burrow, the shrimp follows its lead.

Alpheus randalli Location: Indian Ocean Length: Up to 3 cm (1<sup>1</sup>/<sub>4</sub> in)

This fish belongs to the porcupine fish family, which are named for their spiny skins. It lives in reefs and seagrass beds, feeding on snails, bivalves, and crustaceans. Like other porcupine fish, it can inflate its body when threatened.

## O PICASSO TRIGGERFISH

Rhinecanthus assasi Location: Indo-Pacific Length: Up to 30cm (12in)

Like all triggerfish, this species has a spine that can be locked in the upright position by a smaller spine just behind it, known as the "trigger". The fish uses the upright spine to lock itself into crevices to prevent being dragged out of its hiding place by predators. Once danger has passed, the fish unlocks itself.



## HARLEQUIN FILEFISH

*Oxymonacanthus longirostris* **Location:** Indo-Pacific **Length:** Up to 12 cm (4<sup>3</sup>/<sub>4</sub> in)



Often found in pairs or small groups, the harlequin filefish nests on algae growing at the base of dead corals. It is very particular in its diet, eating the polyps of only one type of stony coral. The fish smells like the coral it eats, which helps to mask it from predators.

## BASKET STAR

Astrocladus euryale Location: South Africa Diameter: More than 1 m (3 ft)



Related to starfishes, the basket star has 10 arms that branch out into ever finer limbs. It uses its long, twisty arms to catch food, usually tiny crustaceans, and carry the meal to its mouth, located at the centre of its disc-shaped underside.





# **Close neighbours**

Coral reefs are vibrant worlds teeming with life, where lots of different species live at close quarters, with neighbours above, below, and on each side.

Some reef inhabitants have found ways of living together that are beneficial for them both. This Clark's anemonefish, living in a bubble-tip anemone in the Indo-Pacific, resists the stings of the anemone's tentacles. It helps clear debris from the tentacles, and in exchange gets both food and a safe place to live.

There are around 3 million shipwrecks lying on the bottom of the oceans.

#### Salvage diver Specialized salvage divers may recover useful or valuable parts and cargo from sunken ships.

#### **Octopus alterations** Animals such as this

Animals such as this common octopus may move or break parts of a wreck to make a home for themselves.

#### Sinking ship

106

Depending on how and why a ship sinks, it may fall to the ocean floor mostly intact, like this one, or in pieces. In an accidental sinking, spillage of a dangerous or toxic cargo, such as oil, can have a serious impact on the environment.

#### Breaking up

The iron hull has started to rust, which weakens the metal. Corroded parts break off, and visiting animals can cause damage. How fast a wreck breaks up depends on the hull material and age, depth, waves, water oxygen levels, and temperature – it goes faster in choppy and warmer waters.

Moving in

The nooks and crannies of the wreck will make perfect shelters for crabs like this, which might otherwise be exposed on the seabed.

# Shipwreck

Storms, collisions, sea battles, and navigational hazards such as reefs or shifting sand banks may cause ships of all sizes to sink to the bottom of the sea. In time, many become part of the marine environment.

Wrecks are not always the result of accidents; today, old vessels about to be scrapped may be sunk on purpose to create artificial reefs. However they come about, shipwrecks can provide habitats for marine life, attract more fish and so increase fishing yields, and boost diving tourism.

### From wreck to reef

This sunken ship, resting on the seabed off the Outer Banks, North Carolina, USA, lies at a depth of about 30 m (98 ft). Coral and fish larvae carried on the currents soon settle down, and a new reef habitat appears. Gradually, its iron hull has been transformed from a recognizable man-made object to a seemingly natural habitat. **Graveyard of the Atlantic** Off the coast of North Carolina, USA, moving sandbanks and frequent rough

seas have led to the demise of more than **Fish diversity** 5,000 ships since the early 16th century, shoals The stripy sheepshead is just from pirate ships to modern cargo ships. one of many different fish During World War II, the area was known species that live in and as Torpedo Alley as German U-boats sank around the wreck. Marine graveyard many merchant ships here. Today, many Not all wrecks are of the wrecks are popular dive sites. under water - over STA STA the centuries many SHE ships have hit the shifting shores of the flat Outer Banks. ATTA SHE -----STA CAR. Cape CAR. Key Lookout shoals **Shipwreck** Frying Pan Shoal (sandbank) shoals SHIPWRECKS OFF NORTH CAROLINA, USA

#### **Sealife sanctuary**

3 Larvae of corals, sponges, and anemones, carried by the currents, settle and grow on the wreck. This in turn attracts more marine creatures who come here for shelter, food, or company.

### Shark hangout

Predators, such as this sand tiger shark, visit wrecks for the bountiful food supply. Many wrecks also serve as nurseries for newborn sand tiger shark pups, or as gathering spots for juvenile sharks.

## **Icicle-shaped lumps** of rust, called rusticles, often grow on the iron parts of a shipwreck.

### **Artificial reef**

4 Artificial real In time, the hull of the ship becomes barely recognizable as it is covered and teeming with marine life. It has become a coral reef, built not over centuries of slow growth but, depending on location and depth, in as little as a few decades.



# SEASHORES

The border between land and sea is known as the seashore, an ever-changing environment constantly affected by tides. Waves crashing high up the shore carry salty spray onto the land, while low tides leave sea creatures exposed. Despite challenging conditions, seashores are overflowing with life.

# **SHORES**

The seashore is where the ocean meets the land. The coming together of these two different worlds creates a unique environment where living things must cope with extremes – pounded by waves and by turns submerged or exposed by the changing tide. There are different types of seashore – some are rocky, while others are sandy or swampy. Tides, waves, and currents shape these shorelines and affect both the animals and people who live there.

# DIFFERENT TYPES OF SHORE

Much of what a shore looks like depends on its geology – how the movement of tectonic plates shaped Earth's crust there, and what rocks and minerals are present. But shores are also shaped by water, while the plants that grow there define them, too. Different shore types include rocky coasts, flat shores made of sand, and muddy shores lined by mangroves or salt marshes.



#### **Rocky coast**

Stable rocky coasts provide a solid surface for algae and animals to cling to but they can be a brutal habitat in areas battered by waves.



#### Sandy beach

Sandy shorelines can change shape dramatically over short periods of time. Tiny animals live in the spaces between grains of sand.



#### Mangrove forest

Adapted to live on the fringes of salt water, mangrove trees protect the shoreline from erosion and provide shelter for many animals.

# TIDES

Sea levels rise and fall with the tides (see pp.28–29). Most places have two high tides in every 24 hours, but the tidal range – how far tides rise and fall – can vary depending on factors such as the shape of the coastline and the continental shelf lining the shore.



High tide These large fishing boats are moored in the Bay of Fundy, Canada, where the

difference between high and low tide can be up to 16 m (52 ft).

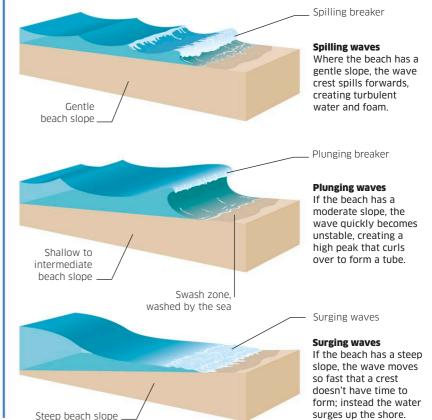


#### Low tide As the tide

As the tide goes out, and the water level reaches its lowest point, the boats end up on the seabed. Areas usually under water are exposed to the air, along with the animals living there.

## BREAKERS

Winds cause waves to build up at sea. As a wave approaches the shoreline and the water gets shallower, the wave height reaches a point when the wave becomes unstable. This is called "breaking". When and how the wave breaks depends on the energy of the wave as well as the slope of the beach.

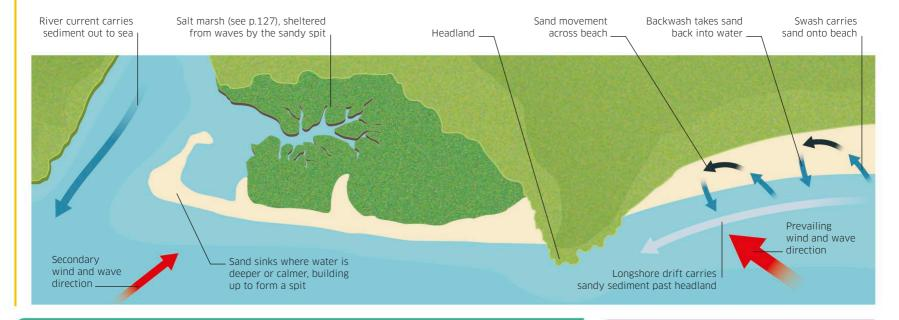


# **CHANGING COASTLINES**

Coastlines are continually shaped by the effects of wind, waves, tides, and currents. These forces erode the coastline in some places (see pp.114–115) while building it in others. Seasonal winds and wave action might reshape a shoreline from one season to another, while some changes take place over much longer periods of time.

#### **How beaches form**

Sediment, consisting of soil, sand, and stones, is carried by rivers, currents, and waves. As waves hit the shore at an angle, their swash brings sand onto the beach, while the backwash takes it back out again. This zigzag motion is necessary for longshore drift, a process in which sand and water move along the shore. Over time, in spots where the water moves with less energy, sand is deposited.



## 💿 COASTAL DEFENCES

The energy of the ocean can be overwhelming in some coastal areas, with waves battering the shoreline, eroding land, and buffeting roads, railways, and buildings. Natural and man-made defences can help to lessen the impact of waves on the shoreline, helping to protect it from weathering and erosion.



**Sea wall** Walls or embankments, commonly made of concrete, can help to stop coastal erosion, but are costly to build.



**Dunes** Grasses can trap sand blown onshore by winds to create dunes that stop beaches being washed away.




Groynes

Structures built at right angles to the beach, usually of wood or rock, can reduce longshore drift and trap sand.

**Storm-surge barrier** Protecting low coastal areas from flooding, these allow tidal flows but can close when seas are high or stormy.

## **DISAPPEARING COASTS**

When solid rock is broken up into small fragments, this is known as weathering. It can happen in a variety of different ways (see p.115). When waves, currents, and tides move these fragments away from the shore, this is known as erosion. Some shores erode quicker than others, such as this one in Crimea on the Black Sea coast, where people's houses are at risk and one has already tumbled down the eroded cliff.



# **Rock pool**

Many rocky shores are shaped in such a way that the rocks trap pools of water when the tide goes out. These rock pools provide food and shelter for many species of sea life.

Although rock pools offer refuge, living in one comes with challenges. At low tide, as pools get exposed to the sun and lose the cooling effects of the ocean, the water in the pool can heat up quickly. Hotter water contains less oxygen and evaporates quicker, which increases the salt level, while heavy rain can reduce it. Some marine creatures get trapped as the tide recedes, others depend on the pool and try to avoid getting swept out by high tide or waves. The seaweeds and diverse set of animals living in rock pools have found different ways of coping with these extremes.

#### Sea sacs -Also known as dead

man's fingers, this seaweed has water-filled sacs that protect it from drying out at low tide.

#### **California mussels**

Firmly glued to the rocks, these large mussels grow all over the shore, both in and out of pools. During a heat wave, however, those outside of pools risk boiling in their shells at low tide.

#### Rockweed

Rockweed can bear drying out at low tide and so thrives throughout the intertidal zone. Many creatures hide from predators beneath this brown seaweed.

#### **Botanical Beach pool**

On the west coast of Canada lies Botanical Beach, full of rock pools just like this one, rich in intertidal life. High tide and waves bring fresh nutrients, from plankton to small fish, but waves can sweep away any resident that isn't firmly attached to the rock. To stay put, mussels and barnacles use a glue-like substance, seaweeds are secured by their holdfasts, while others cling on to the rocks as best they can.

#### Purple shore crab \_\_\_\_\_ These small crabs scavenge any food but mainly eat green algae, and also juvenile shrimp, bivalves, and snail eggs.

Black turban snail \_ Black turban snails graze on algae. Once the snail dies, their shell often makes a home for a hermit crab.

#### Sea palm

The sea palm's strong, trunk-like stalk lets it sway without being torn from the rocks, whether it is under water or pounded by waves as the tide changes.

#### and the state

Purple starfish This top predator uses its arms to widen the tiny gap in a mussel's shell, then squeezes part of its own stomach through the gap to eat the soft body. Great blue heron

While rock pools provide

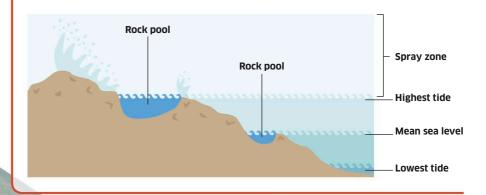
sanctuary for small marine

animals in a receding tide,

predators such as this heron come here for an easy meal.

#### Life in the tidal zone

Rock pools lower on the shore are often home to more species than those higher up. This is because the further up the shore a pool sits, the less often it gets topped up by new seawater that can regulate temperature or salt levels.





#### **Gooseneck barnacles**

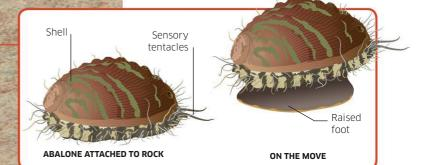
The body of a gooseneck barnacle is encased inside a shell that is fixed to the rock with a strong, flexible stalk. Instead of using its feathery legs for swimming, it flicks them out into the water to catch food.

#### **Corallina seaweed**

This species of red seaweed has a rough, gritty, coral-like texture. The seaweed produces chemicals that attract herbivores, such as sea urchins, who graze off the green algae growing on it.

#### Tidepool sculpin

These small fish can tolerate living in water of relatively high temperature and with low oxygen levels. When oxygen levels get very low, they will gulp air at the surface.



#### **Purple sea urchins**

Purple sea urchins can live for over 50 years. While inhabiting this rock pool, they feed on algae and sponges growing on the rock.

#### **Giant green anemone**

These anemones have algae sheltering in their tissues, which provide them with nourishment and contribute to their bright green colour.

# Abalone

When threatened by a predatory starfish, abalone (a type of sea snail) stretch up on their strong muscular foot and spin their shell back and forth rapidly to shake it off.

#### seashores • COASTAL EROSION 114

m (6<sup>1</sup>/<sub>2</sub>ft) per year - the rate at which Europe's fastest-eroding coastline, on the east coast of England, is disappearing.



# **Coastal erosion**

to extreme wave and wind action. The more

exposed a headland gets, the more it erodes.

Some parts of a coastline are made of the hardest rock, while others are made of softer rock types or sediments such as clay or sand. When waves beat against these coasts, the softer parts get worn away faster, and new coastal shapes form.

As the waves scour away the coastline at different rates, bits of land - from small chunks to large cliff sections - fall into the sea. The material is broken down into smaller and smaller pieces and washed away in a process called erosion. This eroded material is carried on the tide and currents until it sinks to the seabed or gets washed up on the shore. Extreme weather and sea-level rise associated with climate change are both predicted to accelerate coastal erosion.

# the cliff cause damage to the stone.

#### Visible signs of erosion

Waves start to chip away at the base of the cliff. Weak areas in the rock are opening up further to create large caves. Broken-off rocks are picked up by the waves, accelerating erosion as they bash against the rock.

Tumble-down rocks Beneath the water

are rocks that have tumbled into the ocean from the cliff, known as scree.

#### **Changing coastline**

The shaping of headlands and bays, and fascinating rock formations such as those seen on this stretch of Portugal's Atlantic coast, are all caused by erosion. The changes occur slowly. It may take over hundreds of thousands of years between the first appearance of headlands and the early signs of an arch beginning to be carved out by the waves, and then another ten thousand years until the arch collapses - although the collapse itself is always sudden and dramatic.

#### How a cliff is worn away

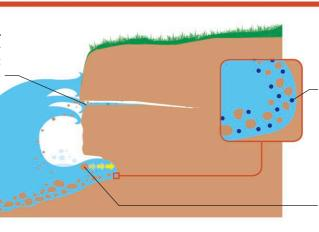
Waves break down rocks into smaller fragments – this is known as weathering. This can happen chemically, when the rock decomposes because of a chemical reaction, or mechanically (attrition, abrasion, and pressure). The type of rock, the shape of the shore, and the power of the waves all affect these processes.

#### Pressure caused by water

Waves breaking on the cliff compress air in cracks in the rock. Known as hydraulic pressure, this creates further cracking.

#### From rock to pebble

Wave action causes rocks to hit against each other, getting smaller and smaller in a process called attrition. \_



**Collapsed arch** 

Waves carve out a

its own weight, and

falls into the sea.

bigger and bigger arch

until it collapses under

#### Corrosion

Seawater chemically breaks down, or corrodes, rock such as limestone.

#### Abrasion

The cliff is broken down by waves breaking against it. Loose rocks in the waves hack and grate the cliff.

#### Freestanding stack

The collapsed arch has left a tall stack. The stack base continues to erode and will eventually collapse to form a shorter stump, then disappear altogether.

As erosion continues to weaken areas of the headland, it becomes more exposed to waves and erodes at a faster rate.

**Eroding headland** 

#### \_ Arch

Waves have broken through the cave from both sides to create an arch.

#### Sandy beach

Soft rock is broken down into ever smaller pieces. These eventually become sand, which is carried by the sea. Where it settles, a beach might form.

#### Wave-cut notch

Waves erode the rock at the base of the cliff, between the high and low tide marks, weakening the stability of the cliff above.

## Eroded coast

Erosion processes have changed the shape of the cliff entirely. Even the hardest elements of rock, once left exposed, will be damaged by the action of the waves.

#### All gone The cliff overhang

overhang has collapsed into the sea.

#### Wave-cut platform

The collapsed material of the cliff is gradually broken down and eventually an underwater platform builds up.

Erosion has caused the cliff to retreat further inland. As weaker parts of the headland erode faster than the harder stone, unique coastal features begin to take shape, such as arches. In sheltered bays, where there is less wave action than around the headlands, sand is deposited and beaches form.

# Wave power

Seawater is constantly eroding the coastline, but when strong winds combine with a high tide the effects are dramatic.

When storms whip up a calm ocean surface into a heaving, roaring mass of water, the waves hitting the shores can reach incredible heights. The powerful waves shown here seem to dwarf the 10-m- (33-ft-) tall lighthouse on a pier in the estuary of the Douro river on the coast of Portugal, and the pier takes the full impact. Waves carry a huge amount of energy and, in some places across the world, this power can be captured and converted into electricity thanks to new technology.



# Sandy shore

Some sandy beaches are formed when sand is deposited on coasts and island shores. Others, known as cays, appear on top of coral atolls. Rising and falling tides play a part in providing food to the beach, as well as shaping it.

Beaches build up in areas where currents and waves are weak enough to allow sand and pebbles in the water to fall to the bottom (see p.111). Depending on how waves and winds move the sand, some beaches are eroding, others change shape, while some are relatively stable. Although not as rich in species as rocky shores, beaches attract invertebrates that live in

or on the sand, as well as birds that feed on the invertebrates, catch fish from the sea, or come here to breed.

#### White-bellied sea eagle

Nesting and feeding near the shore, these birds of prey grab fish from the water with their talons. Ruddy turnstone Looking for food, this shorebird turns over small stones to reveal invertebrates beneath.

#### Green tree frog

The only amphibians living on this cay, green tree frogs spend the hot days hiding in shrubs. In the evening they come out to hunt for insects.



Heliotropium This flowering shrub, common on sandy cays, tolerates salty ocean water.

Black noddy

As part of their mating display, these birds constantly nod their heads as if bowing to each other.

Brown booby This spectacular diver catches fish by plunging into the ocean at great speed.

#### **Coral cay beach**

Lady Elliot Island, a coral cay on Australia's Great Barrier Reef, has been established long enough to have shrubs and trees take root in the sand. Their roots help stabilize the upper beach, but waves and currents shift the sand and shape the edges of the cay. Only 0.5 km (0.3 miles) wide, the cay is full of birds, both permanent residents and seasonal visitors coming here to breed.

**Living coral** Cays are surrounded by shallow coral reefs, rich in marine life.

they come o hunt for ins

#### Nesting noddy

On the cay, noddy birds nest in trees and bushes, in colonies of no fewer than 20 birds. In summer, resident noddies are joined by thousands of visiting ones who come here to breed and nest.

#### Pisonia tree

Sticky pisonia seeds glue to birds' feathers, so they spread to other cays and islands. Sometimes the birds get so covered with the sticky seeds that they can no longer fly and eventually die.



shallow coral reef. Over time, as sand accumulates, the corals die, leaving a hard calcium carbonate base on which the sand builds up to form a small, flat island called a cay. As the cay grows, birds may start to visit, leaving nutrient-rich droppings that, with time, may enable plants to grow.



#### **Parrotfish sand factory**

Parrotfish use their powerful beak-like mouth to bite off chunks of coral. They digest the algae growing in the coral and the coral itself. What comes out of the other end of the fish is sand-sized grains of the coral's hard, rocky skeleton. This sand spreads in the water, much of it eventually getting washed up on beaches.

The shallow, bowlshaped coral reef base helps keep the cay's sand in place.

Not fully covered by an exoskeleton, the hermit crab lives in empty sea shells that protect its soft body. As it grows, it frequently upgrades its shell for one that is bigger or stronger. Sometimes crabs gather for a group shell-swap, which may mean having to fight other hermit crabs for the best shell.

**Buff-banded rail** 

**Coral sand** 

These shorebirds prefer the dry sand close to vegetation, where they pick through leaf litter for insects and other invertebrates, with their black downy chicks in tow.

Coral that has been broken down

carried on currents onto shallow

reef flats. Here it builds up, but rarely rises higher than a few

metres above sea level.

into sand-sized particles gets

part

Soft body

# **Reef base**

#### Hermit crab

**Coral cay formation** Currents can deposit sand on areas of

Specialized antennae This crab uses its

antennae to help it

sniff out food.

## SAND BUBBLER CRAB

Scopimera inflata Location: Eastern Australia Carapace width: Up to 1.2 cm (<sup>1</sup>/<sub>2</sub> in)



Filtering sand through their mouth in search of food, these crabs create intriguing patterns on the beach as they move around in circles, discarding sifted balls of sand as they go.

Tiny sand bal

#### SAND FIDDLER CRAB Uca pugilator Location: Southeastern USA

**Carapace width:** Up to 2.5 cm (1 in)

Sand fiddlers live on sandy or muddy shorelines in estuaries or sheltered coastal areas. Males wave their large single claw back and forth to attract females to their burrows and warn off other males.



 $\bigcirc$ 

**Location:** Indo-Pacific region **Carapace width:** Up to 20 cm (7<sup>7</sup>/<sub>8</sub> in)

Coconut crabs are land dwelling, returning to the ocean only to lay their eggs. They are the largest land-based crab, with a leg span of up to 1 m (3<sup>1</sup>/<sub>4</sub> ft). They feed on nuts and fruit, including coconuts, and dead animals.

State of the second sec

# **Coastal crabs**

Crabs are nature's beach cleaners. Many play an important role in the intertidal zone, feeding on dead organic matter, such as fish or even other crabs, that is left behind by a receding tide.

Fresh coconut

Most kinds of crabs breathe underwater using gills, but many living along the shoreline can survive out of water as long as their gills stay wet. Some, such as fiddlers, stay in burrows in the sand during high tide and emerge when waters recede to scavenge for food. A few crabs, including coconut crabs, have lungs for breathing air. They only come down to the

water to release their eggs and might drown if they fall in.

0

#### Come-back claw If a male loses its claw in battle with another male,

LIGHT-BLUE SOLDIER CRAB

it will regrow.

Mictyris longicarpus Location: Indo-Pacific region Carapace width: Up to 2.5 cm (1 in)

Emerging from the sand at low tide, these tiny, forward-walking crabs march together – like an army of soldiers – towards the ocean, where they feed in the moist sand along its edge.



#### Agile feet

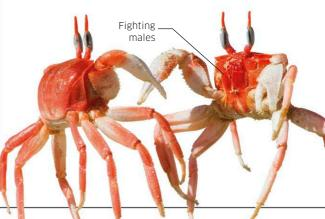
Unlike most crabs, these nimble movers can use their eight walkinglegs to move in all four directions, not just sideways.

## PAINTED GHOST CRAB

Ocypode gaudichaudii Location: Southeastern Pacific Ocean Carapace width: Up to 10cm (4in)



These shore crabs feed on algae, dead fish, insects, and other organisms they find in the intertidal zone. Both males and females have one slightly larger claw and both dig deep burrows.



CHRISTMAS ISLAND RED CRAB Gecarcoidea natalis Location: Christmas Island. Cocos

Keeling Island Carapace width: Up to 11cm (4<sup>3</sup>/<sub>8</sub>in)

Normally, these crabs hide in the shade of forests or in deep burrows in the sand, but in December and January around 30 million crabs migrate to the ocean to mate and spawn.

## CRUSTACEAN

#### SALLY LIGHTFOOT CRAB

Grapsus grapsus

Location: Southeastern Pacific Ocean

**Carapace width:** Up to 8cm (3<sup>1</sup>/<sub>8</sub>in)

Diet: Algae, small animals, dead organic matter



#### **Colourful carapace**

Born with black carapaces (shells), these crabs only get their striking red and blue colours after several moults. Each new shell is brighter than the one just shed.

Dead baby sea turtle

#### Well watered

Most shore crabs have gills that they need to keep moist in order to breathe. They hold a water supply in their gill chambers, inside their exoskeleton. Sally Lightfoot crabs sometimes use this water to "spit". They are thought to use the spitting as a defence mechanism but probably also to get rid of excess salts in their body.



#### **Opportunistic feeders**

Sally Lightfoot crabs scramble among the rocks and in the sea spray of the intertidal zone. They are excellent leapers, able to avoid rogue waves in a single bound. While they spend a lot of time grazing algae, they will take any opportunity for an easy meal, including baby sea turtles.

# **Green sea turtle**

Green sea turtles are superbly adapted for life in the water, but they have to return to land to lay their eggs. Many swim vast distances to reach their breeding beaches.

Green sea turtles live in warm oceans all over the world. They spend most of their time in shallow seas, feeding in seagrass meadows and coral reefs. These feeding grounds can be as far away as 2,600 km (1,615 miles) from their nesting grounds. Females make this long journey to lay their eggs on the shore after mating at sea.

#### **Beach nursery**

Female green sea turtles come ashore to bury their eggs in warm sand. Each female excavates a hole, lays her clutch of eggs, and covers them up before returning to the water. When the baby turtles hatch, they must make a hazardous dash across the sand to reach the sea. When old enough to breed, females instinctively find their way back to the beaches where they were born, to lay their own eggs.

Leaving the sea

Each female may be up to 20 years old before she breeds for the first time. She usually arrives on the beach at night.

> Distant water The sea is far enough away from the nest that the eggs will

> > remain drv.

#### Making the nest

The turtle drags herself above the high tide line and digs a hole with her back flippers. The hole can be more than 50 cm (20 in) deep.

#### REPTILE

**GREEN SEA TURTLE** 

Chelonia mydas

Location: Tropical and sub-tropical oceans

Length: Up to 1.5 m (5 ft)

Diet: Seagrass (adults); jellyfish, fish eggs



**3** Laying the eggs When the hole is deep enough, the turtle lays up to 200 eggs. Each egg is perfectly round, with a leathery shell. Less than 1 per cent of newly hatched green sea turtles will survive until breeding age.

#### Life at sea

Mature green sea turtles are excellent swimmers and divers, using their two strong front flippers to power through the water, and their hind flippers as rudders. This skill is put to good use during their migrations between feeding and nesting grounds. Baby turtles start swimming as soon as they reach the sea.

**Returning to the sea** 

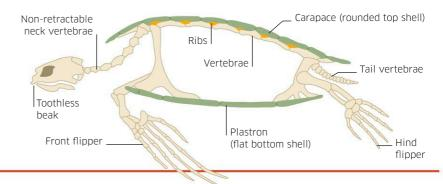
The female leaves as soon

as her eggs are buried.



#### **Turtle anatomy**

A green sea turtle's streamlined shell is made up of fused bones covered in hard plates, made from the same material as human fingernails – keratin. Unlike tortoises, sea turtles cannot pull their head or limbs into their protective shell.



#### Picked off

Many baby turtles are seized by birds, crabs, and other hunters before they reach the sea.

#### \_ Seeing the light

The baby turtles follow moonlight reflecting on the water to find their way to the sea. Artificial light sources, such as streetlights, can confuse them.

**4 Eggs develop** Hidden from predators and incubated by the warm tropical sand, the baby turtles develop inside the eggs for eight to ten weeks. **5 Hatching** When the baby turtles hatch, they stay hidden until they are all ready to emerge at once. Then they scuttle down the beach to the sea as fast as they can.

**27** The number of mangrove tree species in the Sundarbans.

White-bellied sea eagle One of the habitat's top predators perches in the treetops to scan for

potential prey

# **Mangrove forest**

Rooted in salty ocean water, trees called mangroves grow along tropical coastlines. The largest mangrove forest in the world is in the Sundarbans, a region that straddles India and Bangladesh.

Coastal life poses important challenges to mangroves. They must stay firmly upright in the soft mud, and they need to tolerate high levels of salt that would kill most other kinds of trees. But mangroves are well adapted to their aquatic life, and grow into tangled thickets that provide important habitats for many seashore creatures.

Mudskipper

By using its fins like legs, this fish walks over mud at low tide and clings to mangrove roots. A mouthful of seawater keeps its gills supplied with oxygen when out of water.



This snake const perfe

Indian python This heavyweight snake kills prey by constriction and is perfectly at home swimming in water.

#### Saltwater crocodile \_

The largest species of crocodile swims freely through the ocean water. It sometimes even swims far out to sea to reach distant islands.

#### The Sundarbans

Several kinds of mangroves thrive in the Sundarbans. Some have arching stilt-like roots, while others have roots that poke upwards from the mud like stalagmites. A rich diversity of animals live in these surroundings – all the way from the treetops to the muddy shallows.

Pencil-like roots

root-tips that reach

Some mangroves develop

upwards out of the mud

to help collect oxygen.

Scat This deep-bodied shoaling fish is a scavenger. It can tolerate changes in salt levels where fresh water from rivers flows into the coastal sea.

#### Needlefish .

The long toothy jaws of a needlefish are perfect for grabbing small animals, such as shrimps.



#### Rhesus macaque

hunt for fish.

comes down to the mudflats to

**Bengal tiger** 

The mangroves provide good cover for the largest predator in Asia. This stealthy tiger ambushes pigs and monkeys in the thickets.

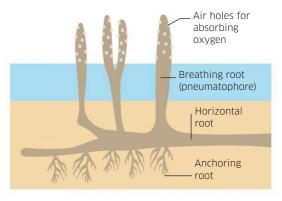
#### **Surviving high salt**

Mangroves are exposed to large amounts of salt. They deal with this by filtering it out, and by expelling it through leaves as white salty grains. Sometimes they will concentrate all the salt into an old, yellowed leaf and shed this part of the plant.



#### **Coping with low oxygen**

Not much oxygen penetrates soft sticky mud, and what little there is is used up by bacteria breaking down rotting material. To get the amounts they need, some mangroves have upwards-pointing roots that stick out from the mud. These can absorb oxygen straight from the air at low tide and then channel this to the rest of the plant.



#### **Growing seedlings**

Instead of scattering their seeds, mangroves hold onto them so they grow into seedlings attached to the parent tree. By the time they drop, they are big enough to survive drifting on the water, and eventually settle on the mud to complete their germination.



This relative of flat-bodied rays has a long saw-edged snout, which it uses to slash through shoals of fish prey.



#### **Fiddler crab**

Emerging from his mud-burrow, a male fiddler crab waves his oversized colourful claw as a signal to others - telling other males to keep away, or enticing females to join him.

#### **Stilt-like roots**

Certain kinds of mangroves spread their weight over a large area, which helps to keep them stable on the soft mud.

# Mudflat

In some coastal areas, usually where rivers meet the ocean, low tides reveal banks of mud known as mudflats. Full of gooey, smelly muck, they are a treasure trove of life.

Mudflats develop when tiny particles, carried by a river or on the tide, separate from the water and fall to the bottom. If the area is sheltered from waves, these deposits build up, year upon year, creating a thick mud layer. When the tide is in, creatures emerge from the mud to feed on nutrients brought in by the tide. When the tide is out, these creatures may in turn become food for foraging birds, unless they hide deep in the mud.

#### **Dinner in the mud**

Mudflats exist across the world. In the UK, worms and bivalve molluscs are among the most common species in mudflats, though many groups of invertebrates are expert at finding food in the nutrient-rich sediments. The sheer number of invertebrates found here makes these habitats an important food source for shorebirds.

Common shore crab These shore crabs match the colour and patterns of the mud they live in for better camouflage. Their prey include worms, clams, and shrimp.



**Mud shrimp** Tiny mud shrimp use their sturdy antennae to burrow in the mud and to "rake" microscopic organisms into their burrows to feed on them.

#### Capitella worm

This worm burrows through muddy sand, feeding on microscopic organisms and dead organic material.

#### Cordgrass

This tough grass can tolerate salt and grows on mudflats. Its roots help stabilize the mud, preventing land erosion.

#### Razor clam foot \_\_\_\_

**Razor clam** 

Razor clams have a long, soft body encased in a hinged shell which is open at both ends. They bury themselves in the mud using their

muscular foot. They feed by drawing

muddy, nutritious water through a

siphon down to their mouth which

sits deep within the shell.

#### Burrowing lugworm

Lugworms live in U-shaped burrows that they make by swallowing sand. As they feed on nutrients in the sand, they eject undigested waste sand into piles outside their burrows.

# **100,000** The number of mud shrimps found in 1sqm (10<sup>3</sup>/<sub>4</sub>sqft) of a mudflat.

#### Salt marsh

These low-lying, sea-soaked marshes help prevent coastal erosion and provide a rich habitat for crabs, shorebirds, and plants.

#### Mudflat

No plants grow in the lowest parts of the intertidal zone.

#### Oystercatcher

These shorebirds use their long, strong orange bills to burrow after worms in the mud and force open shells.

#### Salt marshes

\*\*\*\*\*\*\*\*

amelian

**Highest tide line** 

the highest tides

Salt marshes

of the year.

are flooded on

When enough mud builds up to keep a mudflat out of the water during all but the highest tides, salttolerant plants such as cordgrass can begin to grow. They help mud accumulate even faster. Eventually a salt marsh forms and other plants, such as sea lavender, take root.

Changing tides Incoming tides regularly cover the mudflat.

#### **Common mussel**

Live mussels attach themselves to hard surfaces in the intertidal zone. This one has been picked up, prised open, and eaten by the oystercatcher.

#### Baltic clam

Like cockles and razor clams, this clam is a type of mollusc known as a bivalve; it has two shells held together by a strong muscle. Baltic clams vary in colour from white to yellow, orange, and pink.



**Laver spire shell** Often called mudsnails, these tiny molluscs rarely reach more than 5 mm (<sup>3</sup>/<sub>16</sub> in) in length. They thrive in salty, or partly salty, habitats.

#### Common cockle

A favourite food of oystercatchers and shore crabs, common cockles extend tube-like siphons to the surface of the mud to filter food when the tide is in.

#### Ragworm

Ragworms wriggle through the mud, feeding on both plant and animal matter, but often fall prey to mud-probing birds.

# Estuary

Where rivers meet the ocean, partially enclosed areas may form where fresh water and saltwater mix. These are known as estuaries.

This satellite photo shows the estuary of the Geba river, in Guinea-Bissau, West Africa, rich in mangroves, marine life, and large flocks of shorebirds. Tides bring salty Atlantic water, while the river carries sand and other sediments, showing up as streaks of white. The sediments that settle out at the mouth of the river have created vast sandbanks and low-lying wetlands as well as the 88 islands dotted across the estuary, home to manatees and sea turtles.



# 130 seashores • SEABIRD COLONY

5-6 weeks - the time puffin chicks spend in the burrow before setting out to sea on their own.



Nesting kittiwakes. Male and female black-legged kittiwakes work together to build a small nest made of mud, grass, and seaweed. **Common murre** Laying its single egg in cramped conditions, straight onto the hard rock ledge, the common murre needs to be an extra careful parent. The pointy eggs come in many colours, from cream to turquoise.

# Seabird colony

Seabirds return to land during the breeding season to find a mate and raise their young. Coastal cliffs are an ideal location - fish can be found nearby but land predators can't get close. Hundreds of thousands of birds may make up a single colony, with different species occupying slightly different areas of the cliff depending on their nesting requirements. Although safe from most predators except those that fly, cliff living can be risky. Balancing on ledges, these birds and their young are exposed to high winds and wave spray when storms roll in. Fights break out over space, and eggs and chicks may fall or get picked off. Despite this, noisy colonies thrive all over the world.



Black guillemots lay their eggs in narrow crevices. About one month after hatching, chicks fly out to sea, independent of their parents.

**Black guillemot chicks** 

Circling around the edge of the colony, northern gannets make spectacular dives for mackerel and herring in the water deep below.

Northern gannet

**Kittiwake dinne** 

**32,000** km (20,000 miles) - the distance of the round trip some sanderlings make between summer and winter habitats.

## PELAGIC CORMORANT

0

*Phalacrocorax pelagicus* **Location:** Northern Pacific **Length:** Up to 76 cm (30 in)

The small, solitary pelagic cormorant dives down into the sea as deep as 36.5 m (120 ft) to find food, such as small fish, shrimp, and worms. It nests in small colonies or alone, building structures out of seaweed, grass, and moss. Sometimes these nests are lodged on steep cliffs.



Pelecanus thagus Location: Chile, Peru Length: Up to 1.5 m (5 ft)

With their 2.2 m (7<sup>1</sup>/<sub>4</sub>ft) wingspan, these large birds can glide for great distances. They usually search for prey while swimming, dipping their beak below the surface to catch fish, but sometimes they dive from a low height to make a catch. Often living in small groups, Peruvian pelicans nest on the ground.



BELTE Megace Locatio Length:



Megaceryle alcyon Location: North America Length: Up to 33cm (13in)



emales have

rust-coloured feathers

a band of

Belted kingfishers perch on branches overhanging rivers or streams to look for fish. They hover until just the right moment, then plunge into the water to catch their prey, which includes trout, crayfish, and frogs. On the coast, these shaggy-crested birds are often found near estuaries.

SANDERLING Calidris alba Location: Worldwide Length: Up to 21cm (8<sup>1</sup>/<sub>4</sub>in)

Sanderlings are small wading birds that are often found in groups running up and down the beach as waves lap the shore. When the waves retreat, the birds search out crabs and other invertebrates in the sand or mud. After summertime breeding in the Arctic, they migrate to beaches around the world.

# **Coastal birds**

Many different species of birds live along coasts, getting their food from the shore or the nearby ocean. Many have evolved to live in and around water, with special features such as waterproof feathers and body shapes suited to swimming and diving.

Several of these birds, including kingfishers and ospreys, are at home on the coast but also live near lakes and rivers. Others, such as cormorants, spend a lot of time at sea. True shorebirds walk along the seashore, probing the sand for food, and many have long legs, enabling them to wade through shallow water, and long beaks that are ideal for stabbing into sand or mud.

#### **Throat pouch** Flexible skin attached to the beak expands to hold fish scooped up from the water.

A THE A CALL AND A LAKEN

#### 0 **OSPREY**

Pandion haliaetus Location: All continents except Antarctica Length: Up to  $58 \text{ cm} (22^3/4 \text{ in})$ 



Unlike diving birds, which usually dive head first, the osprey plummets feet-first into water to grasp prey. Its outer toes can be swung backwards to help it grip slippery fish.

**BLACK HERON** 

0

Egretta ardesiaca Location: Sub-Saharan Africa, Madagascar Length: Up to 66 cm (26 in)

These waders occasionally feed on mudflats, but have a unique method for fishing in ponds. Standing in water, they spread their wings to create shade, tricking any fish that is seeking cover from predators above. With the fish schooling below its wings, the heron has easy pickings.

**AMERICAN AVOCET** 

Recurvirostra americana

Location: USA, Mexico,

The graceful, web-footed

American avocet lives

in inland lakes but may

spend winters and breed

It uses its long, upturned

bill to gather up worms, crustaceans, and molluscs

from the mud.

in estuaries and tidal flats.

southern Canada

#### **Clever trick**

The wings swing around to form a shading "umbrella" that attracts fish.

**Bright feet** Adults have yellow feet at the end of their long dark-grey legs.

**EURASIAN CURLEW** Numenius arquata Location: Eurasia, Africa **Length:** Up to 60 cm (23<sup>5</sup>/<sub>8</sub> in)



One of the largest waders, the long-legged Eurasian curlew spends winters on coastal mudflats and estuaries. It uses its extremely long, curved bill to probe deep into the mud to pull out clams, crabs, and worms.

> Probing tool The highly sensitive bill tip detects hidden prey.

## **BLACK-WINGED STILT**

Himantopus himantopus Location: Worldwide **Length:** Up to  $40 \text{ cm} (15^{3}/_{4} \text{ in})$ 

Red, stilt-like legs are a striking feature of this bird. It prefers estuaries where it can probe muddy or sandy shores with its long bill, looking for small invertebrates or fish. When it's time to breed, it moves inland.



# 133

#### LAUGHING GULL

Larus atricilla Location: North America, Caribbean, South America Length: Up to 46 cm (18 in)

This gull gets its name from its loud call, which sounds like "ha ha ha". Its diet consists of crustaceans, insects, and fish. It sometimes steals food from brown pelicans, landing on a pelican's head to snatch food straight from its throat pouch.

> Grev wings Laughing gulls have much darker grey wings than most small gulls.

## **BLACK SKIMMER**

0

Rynchops niger Location: North and South America Length: Up to 46 cm (18 in)

Black skimmers fly low over the surface of lagoons, lakes, and salt marshes as they look

for food. Placing the lower part of their bill in water, they skim the water's surface for fish and insects. When the bills touch prey, they snap shut.



# **FUEGIAN STEAMER DUCK** Tachyeres pteneres Location: South America

Length: Up to 84 cm (33 in)

This sturdy duck has too small a wingspan for it to lift off the ground and fly. Instead, it

uses its wings to paddle across the water's surface when it wants to move at speed. It eats molluscs, crustaceans, and small fish, and lives in pairs or family groups.













# **POLAR OCEANS**

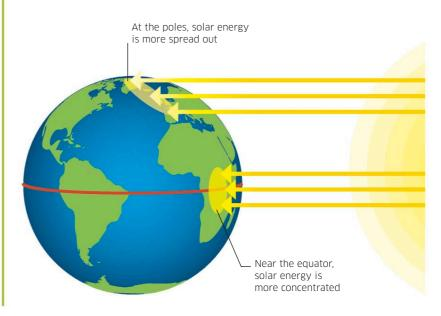
Bitterly cold, windswept, and covered with floating ice, polar oceans can seem like some of the most hostile regions on the planet. But in fact their icy waters teem with life, ranging from clouds of microscopic algae to seals, penguins, and gigantic whales.

# ICY WATERS

The polar oceans are the smallest and coldest of the world's oceans. In winter they freeze at the surface, turning open water into vast tracts of ice. Some polar waters are frozen throughout the year. Despite this they are not as cold as some places on land. Even at the North Pole, the sea ice is only a few degrees below freezing because it is floating on relatively warm liquid water. This means that, in winter, polar oceans are far less hostile than windswept polar shores, and in fact they are rich habitats for life throughout the year.

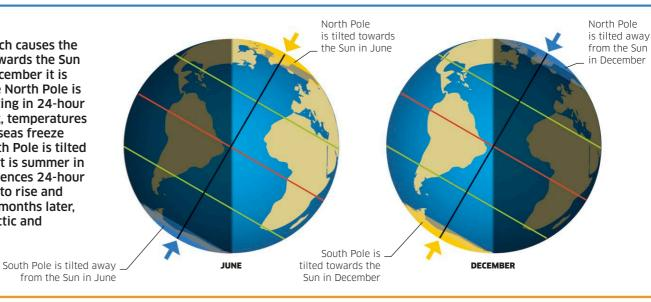
# SOLAR ENERGY

The regions around Earth's North and South poles have a cold climate throughout the year. This is because the Sun's energy is dispersed over a wider area compared with regions nearer the equator, so its heating effect is less intense.



## 💿 POLAR SEASONS

Earth spins on a tilted axis, which causes the North and South poles to tilt towards the Sun at different times of year. In December it is winter in the Arctic because the North Pole is tilted away from the Sun, resulting in 24-hour darkness. With no solar heating, temperatures fall to extreme lows and Arctic seas freeze over. At the same time, the South Pole is tilted towards the Sun, which means it is summer in the Antarctic. The region experiences 24-hour daylight, causing temperatures to rise and most of the sea ice to melt. Six months later, in June, it's winter in the Antarctic and summer in the Arctic.



## **FROZEN SEAS**

In winter, when the poles are in constant darkness, extremely low temperatures cause sea ice to form and spread, covering the majority of polar waters. In summer much of the ice melts, but the weak sunshine in these regions ensures that some survives throughout the year. These two images show the extent of sea ice in the polar oceans in winter when the ice levels are at their greatest.



ANTARCTIC IN WINTER

#### Spreading ice

In the Antarctic, the cold Southern Ocean surrounds a frozen continent that is covered by permanent ice sheets up to 2,000 m (6,600 ft) thick. Antarctic sea ice spreads out from Antarctica to cover the Southern Ocean.



**ARCTIC IN WINTER** 

**Connecting continents** In the Arctic, the winter waters form a frozen polar ocean surrounded by land. Sea ice spreads out from the region around the North Pole to cover most of the Arctic Ocean, Baffin Bay, and Hudson Bay.

# TEEMING SEAS

Despite their near-freezing temperatures, polar waters are full of life. In the warm summer months, massive clouds of phytoplankton – microscopic, single-celled algae such as diatoms – bloom in many polar oceans, such as the Barents Sea (pictured). Cold, saltier water sinks, forcing deeper nutrient-rich water to the surface, providing an essential food source for the phytoplankton.



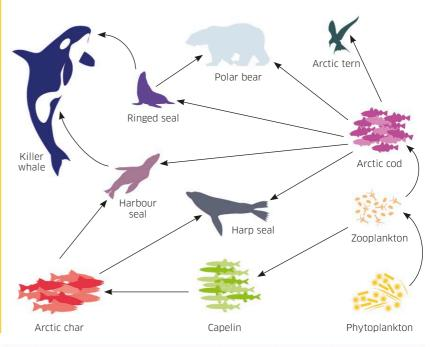
## **COASTAL COLONIES**

The land surrounding – or surrounded by – polar oceans is much colder than the frozen seawater in winter. But when the Sun rises above the horizon in spring, it melts some of the snow to reveal bare rock and sand, and even some vegetation. This provides a vital habitat for animals that feed at sea but cannot breed there. These are mostly seals, and seabirds such as penguins and albatrosses. In order to have easy access to food, these king penguins on South Georgia breed close to the shore in colonies of more than 100,000 penguins.



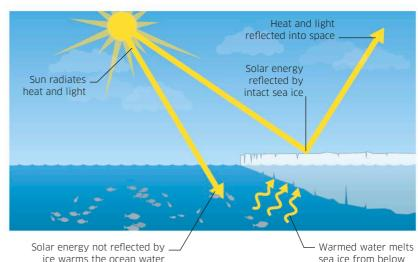
# ARCTIC FOOD WEB

At the bottom of the Arctic food web are phytoplankton, producers that make their own food through photosynthesis. The dense phytoplankton in the Arctic Ocean support swarms of zooplankton, including tiny copepods and larger, shrimp-like krill. These are eaten by large shoals of filter-feeding fish. Krill and fish support seals and seabirds, such as Arctic terns. Many of these animals are preyed upon by hunters such as orcas and polar bears.



# 🛇 MELTING AWAY

The impacts of climate change are more extreme in the polar regions than anywhere else. Polar oceans are warming twice as fast as temperate and tropical waters. This is because while sea ice reflects heat from the Sun like a mirror, the denser seawater absorbs it and warms up, melting the ice. As more sea ice melts to reveal more seawater, the rise in temperature increases. The warming water is already affecting polar marine ecosystems, and the melting ice will have catastrophic consequences for ice-breeding seals. It will also make survival very difficult for polar bears, which are adapted for hunting on sea ice.



#### **Ice shelves**

All around Antarctica, parts of the continental ice sheet spill out over the sea as floating ice shelves. Some of these are colossal: the Ross Ice Shelf is the size of France, and ends in an ice cliff more than 600km (370 miles) long. An ice shelf behaves like a giant tidewater glacier, creeping downhill and out to sea where vast slabs of ice break off and drift away as huge, tabular (flat-topped) icebergs.



#### Frozen plates

Each plate of pancake ice has a raised lip around the edge. Pancake ice is created by waves. If conditions are calm, frazil ice can instead form a sheet known as nilas ice.

# Sea ice

Fragile sheets Sheets of thickening pancake ice can be thick enough to stand on, but break up easily.

As winter grips the polar regions, bitterly cold winds chill the ocean surface and make it freeze. Little by little, open water is transformed into a solid layer of sea ice.

At first, the ice is no more than a slush of separate crystals floating near the surface. As the temperature drops, the ice crystals are welded into solid sheets. Storm waves break them up, but they freeze together again, creating vast expanses of thick, floating pack ice that drifts with the currents. Some Arctic sea ice drifting over the North Pole can survive for several years (this is known as multi-year ice), but a lot of sea ice melts away each summer. However, as the planet gets warmer, the area of ocean that freezes over again each winter is shrinking.

> **Thick ice** Pack ice can be more than 1.2 m (4 ft) thick, especially if it is more than a year old.

Pressure ridge Ocean currents can crush the pack ice together to form heaps of upended ice floes.

#### Crystal sea

Crystals of frazil ice form a soft surface layer, which is moved by wind and waves, and readily pushed aside by small boats.

#### **Freezing over**

Sea ice starts to form wherever the air temperature is lowest. In the far south, as shown here, icy winds blowing off Antarctica make the sea start freezing over nearest the shore, and the ice extends gradually out over the Southern Ocean. In the north, the ice expands from a core of multi-year sea ice near the North Pole.

#### **Frazil ice** Plunging temperatures cool the sea below its freezing point of -2°C (28.4°F). Tiny ice crystals form near the surface, giving the water a greasy look.

#### **Tidewater glacier**

In polar regions, glaciers flow right down to the sea and out over the water.

#### Birth of an iceberg

Big chunks of ice break off the floating ends of glaciers and drift out to sea as icebergs

#### Iceberg

An iceberg floats with 90 per cent of its mass below the surface.

The ice that forms glaciers is made of compacted snow.

#### Fast ice

**5** Fast Ice Ice that freezes to the shore is called fast ice. As the tide rises and falls, the floating edge of this fast ice rises and falls too, and pieces break off.

#### Shear zone

The rift between the fast ice and the drifting pack ice creates a zone of open water dotted with ice floes called the shear zone.

#### Pancake ice

The ice crystals group to form rounded, pancake-like plates. As they are bumped together by waves, their edges are crumpled.



#### Thickening ice

together and grows thicker as more frazil crystals grow, and longer crystals - known as columnar ice - form underneath.

#### The pancake ice rafts

#### Icebreaker

pack ice.

Pack ice As more water freezes, the ice gets

thicker and more rigid.

Waves break it up into

smaller slabs called ice

together again in tumbled

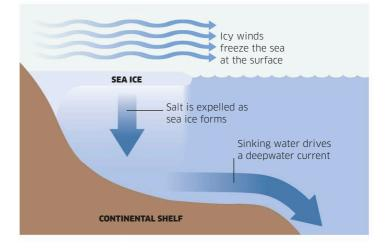
masses of thick, drifting

floes, which freeze

Ships with specially reinforced hulls, known as icebreakers, are able to force a passage through pack ice.



When sea ice is forming on freezing polar oceans, salt is expelled. This makes the water below the ice more salty. The water is also very cold, and the combination makes it denser and heavier, so it sinks. The sinking of this cold, salty water drives powerful deepwater currents that flow around the globe. Surface water is also drawn towards the sinking zone to replace the sinking water, helping to drive surface currents.



# **Under the ice**

Seas freeze over in the polar winter, but life goes on beneath the floating ice. There is even life within the ice itself, waiting to burst into action when it is flooded with sunlight in spring.


Sunlight in the Antarctic makes the ice glow blue and triggers the growth of microscopic algae – a vital food source for other sea creatures – that live on the underside of the ice. Meanwhile cold, salty water seeping from the ice sinks through the water below, and freezes it to form icy brinicles that often extend to the seabed. Bright spots lead hunting Weddell seals to gaps in the ice, which they enlarge with their teeth to make breathing holes.

seabed, searching for

anything edible.

#### An icy meal

Food is often scarce under the Antarctic sea ice, so the scent of a seal carcass attracts scavengers from far and wide. Creeping over the seabed, starfish and long-legged sea spiders compete with giant isopods and squirming ribbon worms for the rich pickings. But some cannot move fast enough to avoid being frozen to death by the brinicles growing down through the water from the ice above.



These marine relatives

Antarctic scavengers.

of woodlice are common

Drifting jellies Antarctic jellyfish swim slowly through the cold water, snaring small prey.

#### **Grazing krill**

Living inside the sea ice are diatoms – single-celled algae that are a major food source for Antarctic krill. The krill use their front legs to scrape the algae off the ice. When the ice melts, the algae multiply in the water and trigger a population explosion of krill. The krill form huge swarms in the water, supporting penguins, seals, and filter-feeding whales.



#### Ice anemone

The sea anemone *Edwardsiella andrillae* lives on the underside of Antarctic sea ice. It lodges its body in the ice, without freezing solid, and extends its long, delicate tentacles into the water to snare tiny drifting food particles. It was first seen beneath the immensely thick Ross Ice Shelf, where no one had expected to find any life at all.





Tiny, salty channels within the sea ice house diatoms - microscopic algae - which are a vital source of food for Antarctic krill.

> Antarctic toothfish These big, perchlike fish are among the favourite prey of Weddell seals.

#### Slithering scavengers Ribbon worms up to 100 cm (40 in) long converge on the remains of a dead Weddell seal.

#### Brinicles

Extra-salty water (brine) sinking from the freezing ice above is so cold that it freezes the water around it.

#### **Creeping killer**

Deadly ice extends over the seabed from the tip of a brinicle, freezing any creatures that get caught in its path. Icy fate

This unlucky Antarctic starfish has been frozen to the seabed by brinicle ice.

sq km (174 sq miles) - the area covered by the largest swarm of Antarctic krill.

0

## **BLACK-FINNED ICEFISH**

Chaenocephalus aceratus Location: Southern Ocean Length: Up to 72cm (28<sup>3</sup>/<sub>8</sub>in)

0



Icefish blood is colourless. It has no red haemoglobin, which in other fish carries most of the oxygen that their gills absorb from the water. Because its blood contains a lower amount of oxygen, the icefish has a large heart that pumps a high volume of blood to provide it with enough oxygen.

## **GIANT ANTARCTIC ISOPOD**

*Glyptonotus antarcticus* Location: Southern Ocean **Length:** Up to 9cm  $(3^{1/2}in)$ 

This crustacean, a relative of land-living woodlice, lives in shallow coastal seas around Antarctica. It is larger than most isopods and preys on bottomliving animals, often scavenging dead remains.



#### **GIANT VOLCANO SPONGE**

Anoxycalyx joubini Location: Southern Ocean **Length:** Up to  $2 \text{ m} (6^{1/2} \text{ ft})$ 



Like all sponges this simple animal lives by straining food particles from seawater drawn through the pores in its vase-like body. It grows very slowly in the cold water, and some scientists think it can live for 1,000 years or more.

**Polar giant** This sponge can grow large enough to fit a fully grown human inside

Bottom crawler The isopod crawls on strong legs.

# Life in the cold

The cold polar seas contain far more oxygen and often more nutrients than warm seas. This allows fish and marine invertebrates to flourish in vast numbers, despite the near-freezing water.

These animals are cold-blooded, so they cannot generate heat of their own to combat the cold. Many survive because their body fluids contain antifreeze proteins, preventing the growth of ice crystals that would destroy their vital organs and kill them.

0

# **GIANT WARTY SOUID**

**Ambush hunter** Icefish lurk near the

seabed, waiting to snap up small prey.

Kondakovia longimana Location: Southern Ocean **Length:** Up to 2.3 m (7<sup>1</sup>/<sub>2</sub> ft)

6

Armed with long feeding tentacles bristling with sharp hooks for seizing prey, this big, powerful squid hunts in the open ocean all around Antarctica.

## EMERALD ROCKCOD

Trematomus bernacchii Location: Southern Ocean Length: Up to 35 cm (13<sup>3</sup>/<sub>4</sub>in)

crustaceans, and algae.

beneath the sea ice of the Southern Ocean,

the emerald rockcod lives mainly on the

seabed where it feeds on worms, snails,



ANTARCTIC KRILL Euphausia superba Location: Southern Ocean **Length:** Up to 6.2 cm (2<sup>1</sup>/<sub>2</sub>in)



Shrimp-like Antarctic krill feed on microscopic plant-like plankton, and multiply to form vast swarms that drift with the currents. They are the main food of many much bigger Antarctic animals including Adélie penguins, crabeater seals, and the colossal blue whale

> Filter feeder Feathery front legs form a strainer that filters plankton from the water.

#### 0 **ARCTIC CHARR**

Salvelinus alpinus Location: Arctic waters Length: Up to 61cm (24in)



0

Closely related to salmon, Arctic charr can live in Arctic rivers, lakes, or coastal seas. They breed in fresh water, so charr that live at sea must migrate upriver to spawn, then return to the sea. They repeat the journey many times in their lives.

## LION'S MANE JELLYFISH

Cyanea capillata **Location:** Arctic waters Bell length: Up to 2.4 m (8 ft)



This gigantic jellyfish lives in cold seas as far north as the Arctic Ocean. As it drifts with the ocean currents its stinging tentacles trail behind it through the water to snare prey such as fish and other, smaller jellyfish.

Pulsing bell

The jellyfish pulsates its bell-shaped body to push itself through the water.

## **GREENLAND SHARK**

Somniosus microcephalus Location: Arctic waters Length: Up to 6.4 m (21 ft)

This shark deals with the near-freezing water of its habitat by living in slow motion. It attacks fish, seals, and seabirds, creeping up on them so slowly that it catches them by surprise.

> Huge shark grows just 1 cm (3/8 in) per year

# **SNOW CRAB**

Chionoecetes opilio Location: Sub-Arctic waters Carapace width: Up to 15 cm (6 in)

This big, leggy crab lives around the fringes of the Arctic in the cold seas off Alaska, Canada, Greenland, Russia, and Siberia. It preys on other seabed animals including clams and starfish, but also scavenges for edible scraps such as the bodies of dead fish.

# **ARCTIC COPEPOD**

Calanus hyperboreus Location: Arctic waters **Length:** Up to  $7 \text{ mm} (\frac{1}{4} \text{ in})$ 

0

Billions of these tiny crustaceans live in the oceans, forming part of the zooplankton that drift near the surface feeding on microscopic algae. This species is so numerous that it is a vital food for Arctic fish, seabirds, and even giant whales.

Venomous trap Each tentacle is peppered with thousands of microscopic stinging cells.

#### Mobile antennae The copepod swims by using its strong

antennae as oars.

Swimming "wing" A pteropod "flies" through the water.

## PTEROPOD

0

Clione limacina Location: Arctic waters Length: Up to 5 cm (2 in)

Pteropods are sea slugs that live in open water, swimming by beating short wing-like extensions of their bodies. This pteropod preys on smaller species, seizing them with tentacles unfurled from its mouth.



99 per cent - the reduction in blue whale numbers caused by whaling since 1900.

# **Blue** whale

Despite being the biggest animal that has ever lived, the blue whale is specialized for catching and eating some of the smallest animals in the sea.

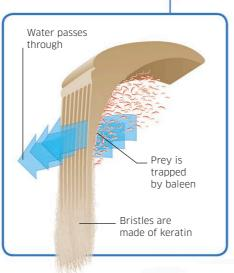
The blue whale belongs to a group called the baleen whales, which feed by straining seawater through a filter of bristly plates called baleen. This whale targets the shrimp-like krill found in oceans worldwide, especially the vast swarms of Antarctic krill in the plankton-rich Southern Ocean around Antarctica. Almost wiped out by hunting over the past 200 years, the blue whale has been very slowly recovering since commercial whaling was banned in 1986.

#### Lunge feeder

Like several other species of baleen whales, the blue whale uses a dynamic feeding technique. It lunges into a krill swarm with its mouth open, forcing a vast volume of water and food into its expandable, pleated throat cavity. Swarming prey Billions of tiny krill form a huge pink cloud, which the whale gulps in.

> Upper jaw The blue whale's broad, flat upper jaw carries the baleen plates.

Baleen filter In place of teeth, the whale's mouth is lined with bristly plates of baleen. Made of keratin, the same material as human fingernails, the baleen plates fray at the edges to form a mesh of fibres.



#### Huge mouthful \_\_ In just one mouthful,

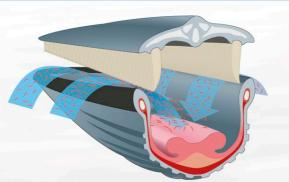
the whale scoops up its own weight in water.

#### Powerful tongue \_

A blue whale's tongue weighs about 3 tonnes (3.3 tons) – as much as an elephant.

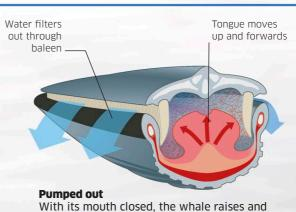
#### Inside a whale's mouth

A whale's throat, which extends far down its body, has amazing capacity, expanding like a balloon as food-rich water flows in through the mouth. As the whale closes its mouth, the tongue moves up and forwards, forcing the water through the baleen. A baleen whale burns up a lot of energy capturing a meal in this way, but is rewarded by each huge mouthful of food.



#### Sucked in

After drawing in a mouthful of water and krill, the whale starts to close its mouth. Its huge throat stretches to capacity, and the whale's normally streamlined shape expands.



With its mouth closed, the whale raises and pushes forward its tongue and the pleated throat contracts, forcing out water through the baleen and trapping the krill. .

8)

J. 100

### **Flippers** A pair of slender

flippers near the whale's head help it manoeuvre in the water.

Pleated throat The pleats allow the throat to stretch and hold a colossal volume of water.



### **Migrating to breed**

In summer, blue whales feed intensively in the cold Southern Ocean or in cold waters around the Arctic. As the sea freezes over they migrate to warmer, but less food-rich waters to breed. Each female has a single calf that lives on her milk for six months before it can feed itself.

### MAMMAL BLUE WHALE

Balaenoptera musculus Location: All oceans except High Arctic Length: Up to 32.6 m (107 ft) Diet: Mainly krill

## 146 polar oceans • NARWHAL

10 million - the number of sensitive nerve endings in a narwhal's tusk.

Melon

Many whales, including narwhals, use echolocation

to sense prey (see p.149).

The forehead contains a fatty

melon" that focuses the

echolocation calls.

Sensitive tusk

nerves

highly sensistive

The tusk is filled with

### **Coming up for air**

In winter, narwhals hunt in family groups under the ice for fish such as Arctic cod. They keep in contact using a variety of chirps, whistles, and squeaks, and rely on finding gaps in the ice where they can surface to breathe. Sometimes this can be dangerous for narwhals as very cold winds can make the sea freeze over rapidly, trapping the narwhals below the ice where they run out of air.



# Narwhal

Small eye \_

### Uniquely equipped with a long, spiral tusk rooted in its upper jaw, the spectacular narwhal is a marine predator specialized for hunting below the Arctic pack ice.

The narwhal is a species of whale and in general only the male has a tusk. Its main function is still not known, but since female narwhals manage perfectly well without one, the tusk cannot be vital for catching food. It is likely that males use them to display to females or rivals, with the most magnificently tusked male winning the contest. But the tusk is also highly sensitive, so it may be used to sense temperature or the saltiness of the water.

### Blowhole

Like other whales, the narwhal breathes through a blowhole in the top of its head.

### Flippers

A narwhal drives itself through the water with its powerful tail, and uses its front flippers for steering and manoeuvring close to fish and other prey.

### Tuskless female

Very rarely, a female may grow a tusk, but most females are tuskless.

### MAMMAL NARWHAL

Monodon monoceros Location: Arctic seas Body length: Up to 5 m (16<sup>1</sup>/<sub>3</sub> ft) Diet: Fish and squid

Skull

The narwhal's tusk is rooted in the jaw. Some males have been found

with two tusks - one

on each side.

### **Sparring males**

Narwhals spend most of their time under thick Arctic ice, so little is known about their behaviour, but males are often observed above the surface gently crossing tusks. This may be a way of communicating or to assess each other's strength.

### **Extended tooth**

The male's tusk can be up to 3 m (10 ft)long, but usually grows to about 2 m( $6^{1/2}$  ft). It is a modified canine tooth, which nearly always projects from the left side of the narwhal's upper jaw through the upper lip.

### Toothless mouth

Apart from its tusk, the narwhal has no teeth. It probably feeds by creeping up on prey, sucking it into its mouth, and swallowing it whole.

> White with age As a narwhal ages, its skin gets whiter, especially on its underside. The oldest narwhals

may be almost entirely white.

### \_ Warm streamlining

A thick blubber layer under the skin stops the narwhal losing vital body heat, and gives it a streamlined shape. Spy-hopping

The orcas check the location of a seal on the ice by "spy-hopping" – swimming vertically to raise their heads above the surface for a better view.

Ice floe Small, isolated slabs of floating pack ice are known as ice floes.

### Diving in formation

Swimming in perfect unison, the three orcas dive beneath the surface. Their combined forward thrust pushes up a wave that surges towards the ice.

### Wave movement

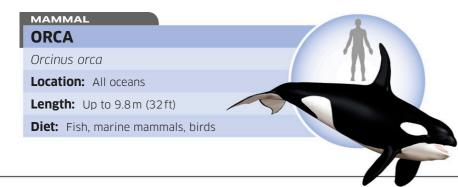
The waves increase in size as the orcas build momentum.

**Countershading** The orca's pale belly makes it less visible to fish swimming below, while the black skin on its back hides the orca from the seal.

# Orca

The biggest of all the dolphins, the orca is the most powerful, deadly hunter in the polar seas. It is also the most intelligent, often using pack tactics to outwit its prey.

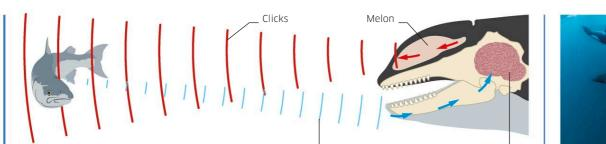
Also known as killer whales, orcas are armed with stout, pointed teeth ideal for seizing large animals such as sharks, seals, and even other whales. They live in small family groups that hunt together, ranging widely through the world's oceans from the Antarctic pack ice to the fringes of the Arctic. Each local population has developed specialized techniques for catching different types of prey.



### Wave hunting

Antarctic orcas hunting in the pack ice often join forces to capture seals resting on ice floes. After pinpointing their target they swim in formation beneath the ice to push up a wave; this sweeps over the ice floe, washing the seal into the water where the orcas can seize it.

On the shores of Patagonia, orcas swim right up onto the beach to seize young sea lions.



### **Echolocation**

An orca targets some prey – especially fish – by echolocation. It sends out a stream of clicks, focused into a beam by the "melon" in its forehead, and listens for any echoes.



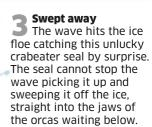
jaw to its ears.

Decoding The ear sends nerve signals to the brain to form a "sound image" of the prey.



### Communication

Orca family groups often travel with related families in larger groups called pods. Each pod has its own distinctive language of clicks, whistles, and other calls.



### Local variations

Each local population of orcas has its own distinctive pattern of black and white markings.

### No escape

Strong, sharp-pointed teeth and muscular jaws allow the orca to grip struggling, often slippery prey. The walrus's scientific name means "tooth-walking sea-horse".

500 m (1,640 ft) - the deepest walrus dive recorded.



### **Powerful swimmer**

Although it has strong front flippers, the walrus swims using the same technique as a true seal, flexing its body and hind flippers to propel itself through the water like a fish. If it needs to, a walrus can swim at speeds of up to 35 km/h (22 mph), but it usually moves at a far more leisurely pace.



### **Singing males**

A walrus has a big air sac in its throat that it can inflate to keep its head above water; the walrus may even sleep like this. Males also use the air sac to add resonance to their calls when competing with rivals or displaying to females. They call with clicks, whistles, and haunting bell-like tones.

# Walrus

Renowned for its magnificent tusks, the walrus is a big, thickskinned relative of seals and sea lions. It hunts in shallow seas around the Arctic Ocean, diving to the seabed beneath the pack ice to find its prey.

Walruses feed mainly on clams and similar shellfish, which they locate in the cloudy, often dark water by feeling for them with their luxuriant, highly sensitive whiskers. A walrus often uses its mouth to blast jets of water into soft sand to expose any hidden animals. When it finds a clam, it seals its lips to the shell and pulls back its tongue to suck out the soft meat.

### MAMMAL WALRUS

Odobenus rosmarus

Location: Arctic Ocean

**Length:** Up to 3.5 m (11<sup>1</sup>/<sub>2</sub> ft)

Diet: Seabed animals

### **Clambering onto ice**

Adult males use their tusks to show off to rivals or fight, but both male and female walruses also employ their tusks in more peaceful ways. When swimming below pack ice, they use their tusks to stop ice forming over vital breathing holes. And by jabbing the strong tusks into the ice they can use them like grappling hooks to haul their bulky bodies out of the water.

### Thick skin

Tough, wrinkled skin covers a thick layer of insulating fat. Adult males have extra-thick skin to protect them from serious injury during fights with rival males.

Strong forelimbs help the walrus steer in the water and also support the walrus's great weight on the ice.

# Skull and tusks **Skull and tusks** Tusks are massively enlarged canine teeth that grow from the upper jaw. Since the walrus does not chew its food its other teeth are quite small, and there are not many of them. These teeth are sometimes used to crush food.



### Mobile eyes

A walrus's eyes protrude from its skull in such a way that it can look straight up as well as forward, giving the walrus a good all-round view of its surroundings.

Self-sealing nostrils As with all seals, the walrus's nostrils close automatically to keep water out when the walrus is submerged. Special muscles open them when it has to take a breath.

**Spectacular tusks** The tusks of adult males are longer than those of females, growing to 100cm (40in) or more. The male with the most impressive tusks usually outranks all the other males.

Sensitive whiskers More than 400 highly sensitive whiskers on the walrus's snout enable it to locate prey by feel, mapping the exact shape and size of anything they touch.

### $\bigcirc$ **RIBBON SEAL**

**RINGED SEAL** 

Pusa hispida

Location: Arctic

**Length:** Up to 1.6 m (5<sup>1</sup>/<sub>4</sub>ft)

Widespread throughout the Arctic and nearby seas,

the ringed seal owes its name to the pattern of

silver-grey rings on its dark fur. Females breed

in isolated, snow-covered lairs amid tumbled

ice floes on the pack ice, entered from the

water below. These lairs are targeted

by prowling polar bears, which

can detect them by smell.

Histriophoca fasciata Location: North Pacific and Arctic **Length:** Up to 1.75m (5<sup>3</sup>/<sub>4</sub>ft)

Instantly recognizable by its dramatic coat pattern, the ribbon seal breeds on Arctic pack ice around Alaska and eastern Siberia. It is specialized for movement over slippery ice, using the claws on its flippers, and is almost helpless on land.

# Seals

Highly insulated with thick fat or dense fur to keep them warm underwater, seals and sea lions are well adapted for life in the icv polar regions. Many of them spend their entire lives at sea, either hunting in the near-freezing water or hauled out on the drifting pack ice.

Most polar species are true seals with backward-pointing hind limbs, which they use to drive themselves through the water. Conversely, fur seals and sea lions can rotate their hind limbs, helping their mobility on land. True seals move clumsily on land, so many breed on floating ice where they are less vulnerable to attack – although this does not deter hungry polar bears or orcas. Many ice-breeding seals are at risk from climate change, which is reducing the area covered by sea ice.

### White stripes

Both males and females have a striped pattern but the male's colours are particularly striking.

### $\bigcirc$ **BEARDED SEAL**

Erignathus barbatus Location: Arctic Length: Up to 2.5 m (8<sup>1</sup>/<sub>4</sub> ft)




Like the walrus, this Arctic seal feeds mainly on bottom-living animals, which it detects with its very long, sensitive whiskers. It lives all around the Arctic, breeding on ice floes where many fall prey to orcas and polar bears.



Cystophora cristata Location: N. Atlantic and Arctic **Length:** Up to 2.7 m (8<sup>5</sup>/<sub>6</sub> ft)



Found in the icy seas around Greenland, the hooded seal is named for the inflatable black "hood" of the adult male, used to display to females and rivals. For maximum impact, it can also inflate the lining of one nostril like a pink balloon.



Newborn pup

### 0 HARP SEAL

Pagophilus groenlandicus Location: N. Atlantic and Arctic Length: Up to 1.7 m (5<sup>7</sup>/<sub>12</sub>ft)

Harp seals breed in big colonies on the sea ice of eastern Canada, the Greenland Sea, and the Russian Barents Sea. Notoriously, the white-coated pups were once targeted by seal hunters, but this is now outlawed in Canada. Harp seals spend most of their lives at sea, hunting fish and shrimp-like krill.



Ring pattern

**Length:** Up to 2.4 m (7<sup>5</sup>/<sub>6</sub>ft)



Restricted to the icy fringes of Antarctica, the Ross seal has very big eyes to help it locate squid and fish in the deep, dark water below the ice.

It is a solitary, elusive animal, and its preference for thick pack ice means that it is rarely seen except by research scientists or the crews of Antarctic icebreakers.



0

**ROSS SEAL** Ommatophoca rossii **Location:** Antarctic

Crabeater seals are one of the most abundant large mammals in the world.

### 0-**ANTARCTIC FUR SEAL**

Arctocephalus gazella Location: Mainly sub-Antarctic **Length:** Up to  $2 \text{ m} (6^{1/2} \text{ ft})$ 

Unlike true seals, the fur seals and sea lions swim using powerful strokes of their long front flippers. They also use these as legs, giving them much more mobility on land. The Antarctic fur seal ranges further south than most, hunting krill, fish, and squid in the Southern Ocean. But it avoids the iciest waters, breeding in colonies 0 on rocky islands such as South Georgia.

# Up to 6 million

Antarctic fur seals breed on South Georgia islands.

 $\bigcirc$ 

WEDDELL SEAL Leptonychotes weddellii **Location:** Antarctic Length: Up to 3.3 m (10<sup>5</sup>/<sub>6</sub> ft)

Weddell seals live all around Antarctica on the coastal sea ice, breeding on fast ice attached to the shore. They hunt fish and other animals in the water below the ice, using their teeth to make and enlarge vital breathing holes.



Woolly coat A layer of dense fur beneath its outer coat keeps the seal warm.

### 0 **CRABEATER SEAL** Lobodon carcinophaga

Location: Antarctic Length: Up to 2.6 m (8<sup>1</sup>/<sub>2</sub>ft)

Despite its name the crabeater seal does not eat crabs, instead it feeds on krill. The elaborately shaped, interlocking teeth of this seal form a sieve to strain mouthfuls of krill from icy Antarctic seas. Millions of crabeater seals live on drifting pack ice, where they are a prey of leopard seals.

## **LEOPARD SEAL** Hydrurga leptonyx **Location:** Antarctic



This is the only seal that regularly preys on other warm-blooded animals. Found all around Antarctica, it lurks in the water near and below ice floes, waiting to ambush penguins and smaller seals as they slip into the sea.



Male

Leopard spots

## SOUTHERN ELEPHANT SEAL Mirounga leonina

Elephant seals are named for the male's massive size, as well as the trunk-like extension of its nose that amplifies its roaring calls. Rival males fight to mate with as many females as possible, inflicting deep gashes on opponents with their teeth.

Location: Antarctic **Length:** Up to  $5 \text{ m} (16^{1/3} \text{ ft})$ 



**Enormous male** A male southern elephant seal can weigh as much as a small truck.

> The female can weigh five times less than the male



## **STELLER'S SEA LION**

 $\bigcirc$ 

Eumetopias jubatus **Location:** Far north Pacific Length: Up to 3.3 m (10<sup>5</sup>/<sub>6</sub>ft)



One of six species of sea lion, this is the only species that lives in near-Arctic waters. It gathers on remote northern shores to breed, each big male claiming a territory and hoping to mate with any female that enters the area.



Length: Up to 3.4 m (11<sup>1</sup>/<sub>6</sub>ft)

Multi-cusped teeth



# **Ice hunters**

As the sea ice starts to form and thicken off the coast of Alaska in autumn, a mother polar bear ventures out onto the edge of the ice, followed by her two young.

After orcas, polar bears are the most powerful Arctic predators. They hunt almost exclusively on the sea ice, using their acute sense of smell to detect seals from up to 1 km (0.6 mile) away. A bear can crouch for hours by a seal's breathing hole, waiting to scoop it from the water and kill it with a single bite. If sea ice fails to form because of climate change, the bears will be unable to hunt and may starve.

### **EMPEROR PENGUIN**

 $\bigcirc$ 

Aptenodytes forsteri Location: Antarctic shores and seas Height: Up to 1.2m (4ft)



The emperor is the biggest penguin. It hunts fish and squid, diving so deeply to find them that it can stay submerged for 20 minutes. Unlike other penguins it sometimes breeds in winter on fast ice (ice attached to the shore); the males incubate the eggs on their feet to stop them freezing.

# Penguins

Often seen as clumsy and even comical when they are on land, penguins are transformed into fast, agile, highly effective hunters when they dive underwater.

Found only in the Southern Hemisphere, penguins are the most specialized of all ocean birds. Every part of a penguin's body is adapted for hunting underwater and it is as efficient a hunter as any seal. Their excellent insulation allows them to hunt in icy Antarctic seas that teem with fish and shrimp-like krill. While few species nest on the shores of Antarctica itself, others form huge breeding colonies on the bleak, rocky islands that dot the Southern Ocean.

### **Tight grip**

Fish cannot escape

due to the inwardfacing bristles

Like other penguins, an Adélie has bristlelike projections from its tongue and palate that help it grip slippery prey in its beak. The direction of the bristles stops the prey from wriggling out and pushes it towards the penguin's throat.

**KING PENGUIN** *Aptenodytes patagonicus* 

0

**Location:** Sub-Antarctic **Height:** Up to 95 cm (37<sup>3</sup>/<sub>8</sub> in)

Although the king penguin looks very like the emperor penguin, it has a different way of life. It hunts in open water at the fringes of the Southern Ocean, and forms huge breeding colonies in spring on sub-Antarctic islands such as South Georgia.

> Chicks have – brown down feathers

0

## MACARONI PENGUIN

Eudyptes chrysolophus Location: Antarctic and sub-Antarctic Height: Up to 71cm (28in)

> This is one of seven species of crested penguins, all adorned with flamboyant yellow feathers on their heads. It is one of the most common penguins, with millions of pairs nesting on the Antarctic Peninsula and sub-Antarctic islands. It mainly eats krill, plus small fish and squid.

### Adélie penguin

Living further south than most penguin species, the Adélie breeds on ice-free Antarctic shores in summer and spends the rest of the year at sea. It preys mainly on krill, seizing them one by one with its sharp bill, and when it has caught enough it rests on drifting pack ice and icebergs.

### **Torpedo shape** Thick, warm feathers slicked back against its

slicked back against its body give the penguin a streamlined shape.

*Pygoscelis papua* **Location:** Antarctic and

sub-Antarctic **Height:** Up to 81cm (32in)

**GENTOO PENGUIN** 

Found in the seas and islands around Antarctica, the gentoo has an unusually long tail. It can swim faster than any other penguin, and uses its speed to catch a variety of prey. It has a loud trumpeting call, given with its head thrown back and beak pointing skywards.



0

 $\bigcirc$ 

### CHINSTRAP PENGUIN

Pygoscelis antarcticus Location: Antarctic and sub-Antarctic Height: Up to 77 cm (30<sup>3</sup>/<sub>8</sub> in)



157

A million pairs of chinstrap penguins nest on volcanic Zavodovski Island in the far south of the Atlantic. Here, the heat of the active volcano melts the snow, helping to incubate their eggs in the chilly sub-Antarctic climate. Another three million pairs breed on ice-free shores and islands all around Antarctica.

### **ROCKHOPPER PENGUIN**

*Eudyptes chrysocome* **Location:** Sub-Antarctic islands and seas **Height:** Up to 62 cm (24<sup>3</sup>/<sub>8</sub> in)



Vital protection

A white breast makes the Adélie hard to spot against the pale sky, when viewed from below by predators such as the leopard seal.

### BIRD ADÉLIE PENGUIN

Pygoscelis adeliae

Location: Antarctic shores and seas

Length: Up to 71cm (28 in)

Diet: Krill, fish, and squid

### Underwater flight

Penguins use their short, densely feathered wings to "fly" through the water.

These small, yellow-crested sub-Antarctic penguins nest on rocky coasts where they must leap from rock to rock to reach the sea. There are two very similar species, which

breed on remote shores and islands as far north as Tristan da Cunha in the Atlantic.

### polar oceans • POLAR SEABIRDS 158

### **Light and dark**

The plumage is very variable, ranging from dark brown on its tail and wings to almost white on its head.

### SOUTHERN GIANT PETREL

Macronectes giganteus Location: Southern Ocean Length: Up to 99cm (39in)

Although they are closely related to the albatrosses, and look similar, the giant petrels have many behavioural differences. Giant petrels are mainly scavengers that live on scraps picked up from the breeding colonies of seals and penguins. They also prey upon helpless young, and kill and eat any injured adults they find. If threatened, they spray foul-smelling oil at their enemies.

 $\bigcirc$ SOUTH POLAR SKUA Catharacta maccormicki Location: Antarctic Length: Up to 55 cm (21<sup>5</sup>/8 in)

A notorious pirate, the south polar skua harasses other seabirds as they return to their breeding sites and steals their fish. It nests on Antarctic shores in summer, but when winter closes in it leaves for the north Atlantic and north Pacific.

> White flash This mainly brown skua has distinctive white wing patches.

## **BLACK-BROWED ALBATROSS**

Thalassarche melanophris Location: Southern Ocean **Length:** Up to 93 cm (36<sup>5</sup>/<sub>8</sub> in)

Widespread throughout the Southern Hemisphere, the black-browed albatross is smaller than some other albatrosses, but is just as skilled at soaring for hours over the waves with barely a wingbeat. It nests in colonies on remote islands, each pair raising a single chick.

Downy chick

distinct plates, with tubular nostrils lying along the top. This gives these birds the name "tubenose".

**SNOW PETREL** Pagodroma nivea Location: Antarctic **Length:** Up to 40 cm (15<sup>3</sup>/<sub>4</sub> in)

This beautiful petrel is well named, not only because it is pure white, but because it breeds mainly on the snowy continent of Antarctica. It ranges further south than any other bird, and has even been seen over the frozen wastes of the South Pole. At sea it feeds mainly among the pack ice, resting on icebergs.

Snow white feathers

### WILSON'S STORM PETREL

Oceanites oceanicus Location: Oceans worldwide Length: Up to 20 cm (8 in)

0

No bigger than a songbird, this fragile-looking petrel lives on some of the wildest, windiest seas on the planet. Despite this it is hugely successful, with millions nesting on rocky islets around Antarctica. It has a curious habit of pattering its feet on the ocean surface as it gathers the small planktonic animals that form its food.

Tubenose As with all petrels, the bill is formed of nine


### WHITE-CHINNED PETREL

Procellaria aequinoctialis Location: Southern Ocean **Length:** Up to 58 cm (22<sup>3</sup>/<sub>4</sub>in)

0



Mainly black, but often with a white patch beneath its bill, the white-chinned petrel hunts at sea for krill, small fish, and squid, which it seizes from just below the surface of the salty seawater. In the process it swallows a lot of salt, and like other petrels it expels the excess from a special salt gland connected to its tubular nostrils.



## Wilson's storm petrel could be one of the most numerous seabirds on Earth.

### **Fluttering wings**

A storm petrel has a distinctive fluttering, hovering flight as it searches the ocean for food.

### O KING EIDER

Somateria spectabilis Location: Arctic shores Length: Up to 63cm (24<sup>3</sup>/<sub>4</sub>in)



Camouflaged

female

Wintering on coastal waters all around the Arctic Ocean, the king eider is a diving sea duck that feeds on bottom-living animals such as crabs and clams. In spring it moves onto land, nesting around the lakes that form when the winter snow melts.

# **Polar seabirds**

In the polar regions, and especially around the frozen desert of Antarctica, the seas contain far more food than the land. A wide variety of seabirds come to prey upon the teeming animal life.

Many of these birds remain at sea for much of the year, but return to the fringes of the land in spring to nest, lay eggs, and rear their young. Most of them hunt marine life, but others are scavengers or even pirates that ambush other birds and steal their food.

### O LONG-TAILED SKUA

Stercorarius longicaudus Location: Arctic, sub-Antarctic Length: Up to 53 cm (20<sup>3</sup>/<sub>4</sub> in)

Also known as the long-tailed jaeger, this is a predator and pirate, like most other skuas, often stealing the prey of other seabirds as they return from hunting at sea. But unlike many skuas it is a slender, elegant bird, with slim, pointed wings and long, whippy tail streamers. It breeds all around the High Arctic, but spends the northern winter over warmer oceans south of the equator.

## THICK-BILLED MURRE

Uria lomvia Location: Arctic, N. Atlantic, and N. Pacific

Length: Up to 43cm (17in)

Auks are the northern counterparts of penguins,

hunting at sea in the same way by using their wings to swim underwater – although unlike penguins they are able to fly. The thick-billed murre is the largest living species of auk; it nests in dense colonies on sheer cliffs facing Arctic seas.

> Unique adaptation The spotted eggs have pointed ends and vary from white to blue in colour

 Whip tail Both sexes have long tail feathers when fully adult.

LITTLE AUK Alle alle Location: Arctic, N. Atlantic, and N. Pacific

Length: Up to 20 cm (8 in)

A tiny relative of the thick-billed murre, this hunts underwater in the same way, and flies low over the sea with fast whirring wingbeats. It breeds in colonies on the shores of Arctic islands, each pair nesting in a rocky crevice or beneath a boulder.



breeding male

Colourful

ARCTIC TERN Sterna paradisaea Location: Arctic and Antarctic Length: Up to 36 cm (14<sup>1</sup>/<sub>8</sub> in)

This graceful seabird breeds in the Arctic, but spends the northern winter feeding in the oceans around Antarctica. This epic migration means that the Arctic tern travels further each year than any other animal.

IVORY GULL Pagophila eburnea Location: Arctic Length: Up to 48cm (19in)

0

The ivory gull is the only gull with pure white plumage. It is rarely seen south of icy Arctic seas, hunting at the edge of the pack ice in winter and breeding on ice-free Arctic shores in summer. As well as taking fish and other animals, it scavenges the remains of polar bear kills.

Pure white

Adult ivory gulls are white, but as young birds they have black spots.



# Sleek swimmer

Swooping up from the depths towards a gap in the Antarctic sea ice, an emperor penguin displays its effortless mastery of the underwater world.

Able to dive to 550 m (1,800 ft) or more below the floating ice in search of fish, squid, and other prey, the emperor penguin holds the record for the deepest-diving seabird. Special adaptations allow it to conserve oxygen in its body, enabling it to stay submerged for an incredibly long time. Dives of more than 20 minutes have been observed.



# **OCEANS AND US**

Beautiful and bountiful, the world's oceans provide people with many vital sources of food, energy, and recreation. However, these vast yet vulnerable expanses are under serious threat from climate change, high levels of pollution, and other forms of harmful human impact.

# HUMAN IMPACT

Earth's oceans are an essential part of human life. Not only do oceans help to regulate Earth's climates, they are also vital for food, transport, trade, and energy. Although the oceans may appear to be a limitless resource, they are not. Marine life is being killed off by pollution, and overfishing has reduced some fish species to near extinction. Scientists are striving to understand more about the oceans so that we are better placed to protect marine life in the future world.

## OCEAN RESOURCES

The oceans contain a wealth of resources that we rely on each day. Offshore oil and gas fuel our cars and heat our homes, and metals are used in industry. Marine life not only provides us with food, but also ingredients for medicines, skin care, and other products.

### **Minerals and metals**

For centuries, people have evaporated seawater to obtain salt, such as the sea salt harvested in this Thai lagoon. The seas are also rich in other resources, which we are only just beginning to exploit. Sand, gravel, and limestone are essential supplies for the construction industry, and gold and diamonds are also extracted from the seabed. Still untouched are manganese nodules and black smokers on the seafloor, which contain copper, nickel, titanium, and other metals. Deep-ocean muds offer a future source of some rare metals used for mobile phones and computers.




## **COASTAL COMMUNITIES**

The oceans provided convenient transport and trade routes for early civilizations. This gave rise to settlements along the coast, from small fishing villages to important trading posts. Today, one-third of the world's population lives along shores, and this proportion is rising. Eight out of 10 of the world's largest cities, from New York to Shanghai (below), are on the coast.



### **Fishing**

Our early ancestors gathered seaweed and shellfish from shores, caught fish, and hunted seals for food. Later they fished from boats and began simple freshwater fish-farming. Today, 3.2 billion people rely on seafood for 20 per cent of their animal protein intake, and marine fish-farming is growing. Commercial fishing now amounts to over 79 million tonnes (87 million tons) a year, and people across the world are eating more seafood than ever before.



AVERAGE ANNUAL FISH CONSUMPTION PER PERSON

### **Energy sources**

Modern oil exploration began on land more than 100 years ago. but rapidly moved offshore into shallow coastal waters. More than half of current oil and gas discoveries are beneath the deep oceans, with drilling in water depths of up to 2,000 m (6,600 ft) and reaching as far as 7,000 m (23.000 ft) below the seafloor. Over 60 per cent of commercial energy still comes from oil and gas, but sustainable sources, such as offshore wind farms (right). are steadily increasing, and power from tides and waves is also being harnessed across the world.



## **SEA CARGO**

The oceans have provided vital trade routes for more than 2,000 years. Today, more than 50,000 cargo ships carry everything from cars to toys and oil to clothes, docking at ports across the world. Supertankers and giant container ships are amongst the largest vessels ever built for the high seas.



## **UNDERWATER CABLES**

0

The first transatlantic telegraph cable was laid in 1858. Now parts of the oceans are a busy network of communications cables, oil and gas pipelines, and other seafloor installations. Today 99 per cent of all internet data is transmitted by submarine cables that stretch across oceans, laid as deep as Mount Everest is high. Special ships are used to lay cables, while remotely operated submarine vehicles are used to check for any problems.



## **LEISURE AT SEA**

One of the world's largest industries is tourism, which accounts for 10 per cent of world trade. Many tourists seek sun-drenched beaches, water sports, and sailing marinas. Remote ocean islands and colourful coral reefs are prized destinations for snorkelling and diving. Ocean-going cruise ships – the largest carrying over 6,000 passengers – reach some of the remotest parts of the ocean, from around Antarctica to the islands of the South Pacific.



## **OCEANS IN DANGER**

A fast-growing world population, crowded coastlines, extraction of oil and metals, global trade, and a booming tourist industry are all having a profound impact on the world's oceans. Tonnes of waste, sewage, and plastics are dumped into the seas each year. The oceans are warming, losing oxygen, and becoming more acidic. Marine ecosystems are fragile, coral reefs are dying, and resources are limited – the oceans are under threat as never before.

### Pollution

0

Semi-enclosed seas, like the Baltic, Mediterranean, and Black Sea, and those closest to megacities and industry, such as the Yellow and East China seas, are most at risk from pollution. Some are so polluted with sewage (right), oil, toxic chemicals, and fertilizer run-off that their marine life is largely dead or dying. Inland seas, such as the Caspian, and the Great Lakes of North America will find it hard to ever recover from more than a hundred years of pollution.



### **Habitat loss**

The two sea habitats that are suffering extreme loss are coral reefs and mangrove wetlands. Together they are home to around one-third of all marine species. More than 30 per cent of these habitats has already gone and another 50 per cent is at risk.



### **Climate change**


The effects of global warming on the oceans are dramatic. Warmer waters contribute to the loss of coral reefs and lead to more extreme weather. As glaciers and ice sheets melt, sea levels rise, impacting on low-lying islands and nations.



## **ONSERVATION**

The negative human impact on the oceans can be managed if action is taken fast. There are thousands of Marine Protected Areas, such as the Channel Islands off California, USA, (right), for the conservation of life and resources – but more are urgently needed. Oil-slick dispersal projects, plastic waste retrieval, and beach clean-up operations are all helping to protect the world's seas.






166

per cent of oil and gas discoveries in the

The average number of oil rigs 1,600



# Wind power

A cleaner, safer, and sustainable alternative to fossil fuels, such as coal, is to harness the energy of the winds that blow across the oceans.

A wind power station, or wind farm, is a group of tall steel towers topped with rotating blades like those of a windmill. As the blades spin in the wind, they turn a generator, which converts this mechanical energy into electricity. Offshore wind farms are more efficient than onshore ones, as sea winds are stronger and steadier than winds on land.

### Windfarm

Offshore wind farms, such as the one seen here, are sited in fairly shallow water no more than 30km (19miles) from the coast. The largest have more than a hundred turbines, the bases of which are sunk into the seafloor. An offshore electrical substation transfers the power to the grid on the mainland.



Jack-up vessel These specialized turbineinstallation vessels have metal "legs" that lower and attach to the seafloor. It takes the onboard engineers less than two days to install a turbine. Then the legs are jacked back up, and the vessel moves on to place the next turbine in position.

> Power cable \_ A cable sends the electrical power generated at each turbine to the windfarm substation.

### Underwater base

A steel foundation called a monopile is driven deep into the seabed and wedged in with concrete to secure the turbine.

### \_ Rotor blades

Up to 81 m (266 ft) long, each blade equals the wingspan of an Airbus A380 - the world's largest passenger plane.

Main tower

The tower is made from tubular steel and stands up to 100 m (328 ft) high.

Access ladder . This allows workers arriving by boat access for inspection and maintenance. \_ Nacelle

This sits on top of the tower and houses the generator that turns the motion of the rotor blades into electricity.

Crane \_ A huge crane carried on the jack-up boat lifts the components of a turbine into place.

Towers ready for installation —

Moving water is also used to generate electricity. Tides are a huge potential source of renewable energy. Large, low-lying dams called tidal barrages (pictured) generate electricity from the power of tides. However, turbines placed in a fast-flowing body of water, or tidal stream, are more widely used.



### **Wave power**

Harnessing the power of waves to generate electricity is still underdeveloped. In 2000, the first small-scale project was launched off the coast of Scotland. This uses floating cylinders (pictured) containing motors that are activated by wave motion. The motors power a generator that produces electrical energy.



### \_ Substation

This structure collects electrical power generated by the turbines and feeds it directly to a conversion station.

**Conversion station** 

The station converts the electrical current into the most efficient form for transmission to an onshore station.

Giant rotor blades spin this shaft

 Generator converts the motion of the spinning shaft into electrical energy

### Inside the nacelle

The nacelle is the heart of the turbine, where wind is harnessed to create electricity. This structure contains the mechanisms that are set in motion by the turning rotor blades. A nacelle can be large enough to have a helipad on top.

Mechanism turns the rotor blades to face into the wind

**28.7** million tonnes (31.6 million tons) - the amount of fish produced each year by marine fish farms for human food.

# **Fish farming**

Wild fish

Buoy holds circular net in place

Around the world, people are eating more fish than ever before. Just under half of the fish we eat is reared in farms, rather than caught in the wild.

Also known as aquaculture, fish farming is one of the fastestgrowing food industries in the world. Many fish farms are located inland and rear freshwater species, but about 35 per cent of all farmed fish comes from marine or coastal fish farms. In addition to fish, large numbers of shellfish, such as oysters and mussels, and seaweed are grown for human consumption.

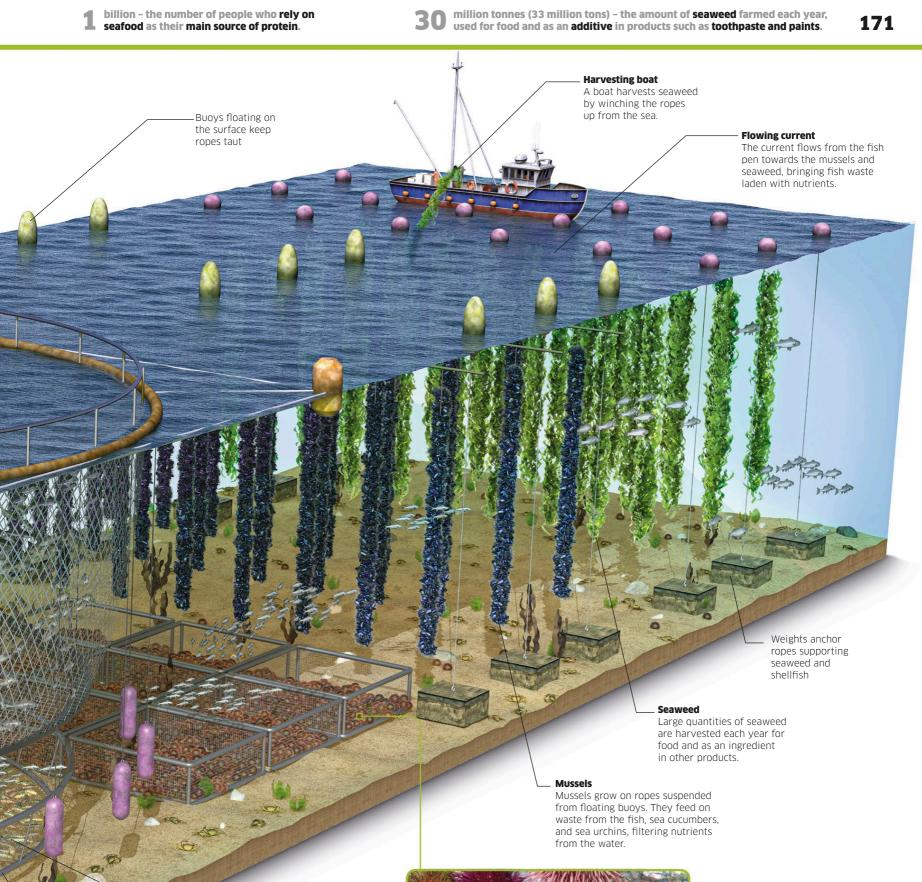


### Farmed fish

The fish in this farm are European sea bass. Other widely farmed marine fish are amberjacks and yellowtails. Fed on nutrient-rich pellets, these fish thrive in farm conditions.

### **Multi-species farm**

Most fish farms rear only one species at a time, but this modern farm in the Mediterranean is cultivating several types of marine life at once. Fish are reared in a net enclosure close to the shore and the waste they produce provides nutrients for sea urchins and mussels growing nearby. Strings of seaweed help to maintain healthy, oxygen-rich water.



### Sea cucumbers

Sea cucumbers on the seabed feed on fish waste that floats down from above. This keeps the enclosure clean, and the sea cucumbers can be harvested for food.


### Net enclosure

The net is suspended from a floating frame, keeping the fish enclosed in one small area.



### Sea urchins

Sea urchins are invertebrates with a spiny outer case. Their soft bodies inside are considered a delicacy in many parts of the world. Over-harvested in the wild, they are often cultivated in farms.



### **Factory freezer trawler**

This ocean-going fishing trawler hauls a large catch in its net and unloads it into the ship's hull. Different-sized nets are towed at different depths to catch particular fish species. Below decks, the fish are cut, processed, boxed, and frozen all whilst out at sea.

### Radar

Radar navigation equipment helps the ship avoid other vessels in foggy conditions.

### Sleeping quarters

Beds and storage lockers are provided for the 30-50-strong crew, who may be at sea for up to six weeks at a time.

# **Fishing trawler**

Braving stormy seas and long ocean voyages, sturdy trawler ships drag large nets through the water. Thousands of fish can be caught by a single sweep of a net.

In 2018, 79.3 million tonnes (87.4 million tons) of fish were caught in the world's oceans. The boats that helped to land this catch range from small, simple vessels to large ocean-going factory ships, which process and freeze their catches on board so they can stay at sea for weeks on end.

\_ Wheelhouse The wheelhouse is where the crew navigate and check weather and sea forecasts.

> Mess room The crew eat and relax in the mess room.



Filleting and skinning The skin and major bones of the fish are removed to produce ready-to-sell fish fillets. Some types of fish are kept whole with just the head removed.



Storing boxed fish . Within hours of being caught, packaged fish are stored in freezer compartments deep in the ship's hull. This preserves the catch until the ship

returns to dock.

More than one-third of all fish stocks **are now overfished** – taken more quickly than the fish can reproduce so numbers cannot recover.

# Stilt fishing

Perched precariously on wooden sticks bound together by twine, Sri Lankan fishermen work above the waters for hours at a time using simple rods and lines.

This unique style of fishing began after the Second World War, when food shortages and overfishing in the most popular areas prompted some fishermen to seek out new spots. They first stood on shipwrecks, but later erected stilts to raise themselves above the water so as not to disturb the small herring and mackerel they hoped to catch.



km/h (75 mph) - the fastest speed sailing record, set by the racing yacht Vestas Sailrocket 2 in 2012.

# **Ships**

People may have taken to the seas as long as 60,000 years ago, perhaps on primitive rafts. Today, the oceans carry all types of vessel, from tugs to tankers and sailing boats to submarines.

Over half the world's 100,000-strong fleet are merchant ships carrying trade goods, while about 10 per cent are naval vessels. Cruise ships and fishing boats make up most of the rest. Vessels such as oil tankers and container ships, which are some of the largest ships on the ocean, are the most efficient way of transporting bulk fuel and heavy goods around the world.



# 0

SPEED BOAT **Speed:** Up to 160 km/h (100 mph)

Length: Up to 15m (50ft)

Small, high-powered motor boats are popular for cruising and sports such as fishing and racing. The world water speed record was set in 1978 by a boat called the Spirit of Australia, which reached 511.1 km/h (317.6 mph) powered by turbo-jet propulsion. Many modern speed boats can easily average 160 km/h (100 mph) over calm seas.

Propulsion is provided by an outboard moto

## **RACING YACHT**

Speed: Up to 120 km/h (75 mph) Length: Up to 15 m (50 ft)

A racing yacht is a medium-sized sailing boat with a lightweight hull and a tall mast to carry large sails. From weekend regattas to Olympic events, yacht racing is highly popular. The Ocean Race, contested over 72,000 km (39,000 miles), is one of the sport's greatest challenges.

> Large sail called a spinnaker catches the wind

# TUGBOAT

Speed: Up to 27 km/h (17 mph) Length: Up to 30m (98ft)

Powerful and sturdily built, tugboats are the work-horses of harbours and river estuaries. They are built to manoeuvre other vessels by pushing, pulling, and towing, often working in teams around the largest ships.

Tugs carry equipment such as towlines and lifting gea

### SEARCH AND RESCUE BOAT **Speed:** Up to 74 km/h (46 mph)

Length: Up to 35 m (115 ft)

Maritime search and rescue teams operate a range of vessels for coastal and deep-sea missions. The boats are fast, robust, highly manoeuvrable, and can withstand very rough seas. Many even right themselves if they are overturned by freak waves.

Powerful searchlight HOVERCRAFT Speed: Up to 137 km/h (85 mph) Length: Up to 58m (190 ft)

These vessels skim on a cushion of air over water, land, mudflats, beaches, and ice floes. The air currents that lift them are blown beneath the craft by fans. Hovercraft were once common as commercial ferries, but are now mostly used for military and leisure purposes.

Skirt prevents air escaping

The true giants of the seas, container ships transport bulk cargoes of loose products, such as construction materials and coal, and carry all kinds of non-perishable items in huge steel containers. These ships need specialized ports and take nearly 10 km (6 miles) to slow down and stop.



### **AIRCRAFT CARRIER**

**Speed:** 72 km/h (45 mph) **Length:** Up to 342 m (1.122 ft)

This vessel is the largest warship and usually the most important ship in a naval fleet. It is a floating airbase with a huge flight deck for take-offs and landings. Aircraft carriers can hold war planes, such as bombers and fighters, as well as helicopters and reconnaissance planes.

Angled deck assists take off

### O CRUISE SHIP

**Speed:** Up to 56 km/h (35 mph) **Length:** Up to 362 m (1,188 ft)

Cruise liners offer luxury holidays, taking tourists to exotic locations such as the islands of the Caribbean or the Indian Ocean, the Norwegian fjords, or the icy seas off Antarctica. Some cruise liners rank amongst the largest ships ever built, carrying more than 6,000 passengers and 2,000 crew.



### RESEARCH SHIP Speed: Up to 37km/h (23mph) Length: Up to 210m (689ft)

Many ocean research expeditions have taken place over the past 250 years. Modern research ships are equipped with laboratories and specialized instruments, and some carry small self-guiding vessels for underwater investigations.



# TALL SHIP

**Speed:** Up to 27 km/h (17 mph) **Length:** Up to 111m (364 ft)

High-masted, wooden-hulled sailing ships plied the seas for exploration, trade, warfare, and scientific discovery for more than four centuries. They were slowly replaced by steelhulled steam ships in the mid-1800s, but some are still built today for tourism and racing.

A fully \_\_ rigged tall ship carries square sails on two or three masts SUBMARINE Speed: 37 km/h (23 mph) Length: Up to 175 m (574 ft)

A submarine can patrol underwater for months at a time, adjusting its air- or water-filled ballast tanks to dive lower or rise to the surface. Submarines have been essential to naval warfare since World War I. Today, they may be heavily armed with nuclear missiles.

### Conning tower

This structure rising from the hull houses the sub's navigation and communication equipment.

. .

OIL TANKER Speed: 37 km/h (23 mph) Length: Up to 458 m (1504 ft)

Tankers come in all sizes, and include the biggest ships ever built. Some are longer than New York's Empire State Building is tall: roughly four football pitches end-to-end. These supertankers are designed to transport liquids and have the capacity to carry more than four million barrels of crude oil.

# Pollution

Every year, human activities expose the planet's vulnerable oceans to increasing amounts of pollution. Harmful substances and materials enter ocean waters, threatening marine life and upsetting the delicate balance of ocean ecosystems.

This pollution takes many forms, from air pollution, some of which falls back to Earth, to plastic waste. Some pollutants disperse more easily than others, but in large amounts all damage the oceans. Oil is toxic to life, but small amounts from natural seeps degrade faster than harmful major spills. Raw sewage and run-off farm waste release excess nutrients, which make algae grow, and disease-causing Washed-up waste germs into the water. Toxic chemicals Waves frequently draw from pesticides and industrial ocean pollutants and waste can enter the food chain waste back to shore, contaminating coastlines as they build up in the bodies of living creatures.

### **Pollution hotspots**

Human impact along densely populated coasts can produce a wide range of different ocean pollutants. Whether it's washed, blown, dumped, or the result of an accident, much of the pollution reaching the ocean was produced originally on land.

Effluent Raw sewage can lead to the rapid growth of algae, which can release

poisons into the water.

### Factories

Greenhouse gas emissions contribute to global warming and ocean acidification, while waste water run-off may contain toxic chemicals.

### Sewage pipes \_

In some places, underground pipes pump untreated sewage directly into the sea, polluting the water and harming life.

### **Gold mining**

Toxic compounds of yanide and arsenic, used to extract gold from ore, can enter water sources and reach the sea.

### **Crop dusting**

Harmful pesticides may be blown by winds out to sea, and fertilizer run-off can trigger harmful algal blooms.



### **Rubbish islands**

Plastic waste and other rubbish dumped on land and washed into rivers can flow out to sea. There, circulating currents known as gyres may cause it to congregate, forming large, floating islands of rubbish such as this waste mass engulfing Roatán Island in the Caribbean Sea. With typical lifetimes of up to 500 years before they biodegrade, waste plastics pose major problems for ocean life. They trap and kill marine animals and stop sunlight reaching phytoplankton that rely on light to produce food. In addition, this plastic debris breaks down into microplastics – tiny particles of plastic – which can then enter the food chain.

### Oil spills

If wrecked, an oil tanker can discharge tens of thousands of litres of oil into the sea.



### **Ghost fishing**

Thousands of fishing nets are lost or dumped in the oceans every year. These entangle, suffocate, and kill tens of thousands of turtles, fish, seals, and other marine life.

### Nuclear waste

Low-level radioactive waste has been dumped at more than 50 sites in the Atlantic and Pacific oceans.

### Wrecked aeroplane

The fuel from wrecks of ships and planes disperses rapidly, and the sunken vessels can become artificial reefs for marine life. Up to 2,000 shipping containers holding a range of contaminants are lost overboard every year.

### \_\_\_ Gas pipeline

Underwater pipes transfer gas from place to place. Damage or corrosion to pipes can lead to liquefied natural gas contaminating the seawater.

### Ferry boat

Marine pollution is worst in seas that are partially enclosed by land, such as the Mediterranean, and near coasts, where busy shipping lanes and ferry routes are streaked with oil and diesel.



### Eating plastic waste

Lots of plastic waste ends up in the sea and washes up on beaches. Seabirds often mistake the coloured plastics for food. It can lodge in their throat or gut, killing them. Around one million seabirds and 100,000 marine animals die this way each year.

### Fur, feathers, and oil

Oil destroys the ability of fur and feathers to repel water and so keep sea mammals and birds warm. It can also kill if swallowed. Vast amounts of oil enter the ocean every year from leaks, spills, and natural seepage. In 2010, the Deepwater Horizon oil well spilt more than 4 million barrels (636 million litres) of oil, forming a 149,000-sq-km (57,500-sq-mile) slick in the Gulf of Mexico, devastating marine life.



# **Plastic pollution**

In the rubbish-strewn waters of Verde Island Passage in the Philippines, a crab struggles to escape from a single-use plastic cup.

This expanse of water is one of the most biodiverse regions of marine life in the world, with dozens of new species discovered there every year. Sadly, many of the sea creatures are under threat from the rising tide of plastic waste that is dumped or washed into the ocean, which traps, entangles, or chokes helpless animals. These floating rubbish tips also impact more than two million people in the region, who depend on the waters for their livelihood.



# Climate change

Even though the oceans are vast, the changes that humans are making to the planet and its climate are having a devastating impact beneath the waves.

As we cut down forests and burn fossil fuels, such as coal and oil, levels of carbon dioxide in the atmosphere are rising. Carbon dioxide is known as a greenhouse gas because it traps the Sun's heat. More of it traps more heat, warming up the world and its seas, and even turning the oceans acidic. Not only does climate change threaten to flood coastlines and change weather patterns, but many kinds of marine life are less likely to survive - including spectacular reef-building corals.

#### Every day, the world's oceans absorb 20 million tonnes (22 million tons) of carbon dioxide.

A forested world High levels of tree cover on land help to absorb carbon dioxide, reducing the amount entering the atmosphere and reaching the oceans.

#### **Colourful corals**

**Rich reefs** Coral reefs support rich and abundant marine life, including vivid clownfish, damselfish, and butterflyfish.

Brightly coloured corals thrive in low-acidity water, extracting readily available minerals from the water to strengthen their structures.

#### **Ocean acidification**

Seawater is far more acidic todav than it was before industrialization began. This is because excess carbon dioxide - from clearing forests and burning fossil fuels for energy, transport, and industry - dissolves in the water, making it more acidic. Acid in the oceans reacts with minerals in the shells of marine creatures, releasing the minerals into the water, leaving the shells thinner and more fragile, and making it harder for the creatures to rebuild them.

#### Deforestation

As land is cleared of trees for farming, industry, and urban growth, less carbon dioxide is absorbed from the atmosphere and more is released into it.

#### **Body building**

Shellfish such as crabs and sea urchins extract the minerals they need from water to build their hard shells, or exoskeletons.

#### **Healthy seas**

Before the widespread burning of coal, oil, and gas, lower levels of carbon dioxide in the atmosphere and oceans meant that seawater was far less acidic. In this environment, coral and other forms of marine life were able to build and maintain their skeletons and other hard structures, and fish flourished.

#### Mutual benefit

Corals protect and get some nourishment from algae living in them, which - like trees use light energy to make food from carbon dioxide

#### Present day

Warmer oceans carry less oxygen, making it harder for certain animals to thrive. Migration patterns may be affected as changes in temperature disrupt ocean currents. More acidic water weakens shells and rocky corals, and stops the eggs of ocean creatures - such as fish - from developing properly.

per cent of all marine species live in and around coral reefs.

#### **Climate disruption**

The oceans help to control climates. They absorb carbon dioxide, reducing its greenhouse effect, and their currents circulate warm tropical waters with cold polar ones, preventing extremes. Warmer waters make devastating storms such as Hurricane Dorian (pictured right) likely and could disrupt the climate.



#### **Rising seas**

Many low-lying islands. coastal towns, and cities around the world could become uninhabitable if sea levels continue to rise. This is a result of melting ice caps and glaciers, and of seawater expanding as it gets warmer. Here, a boy rides his bike through floodwaters on the Pacific island of Tuvalu.



#### Factories

Industries, homes, and transport burn fossil fuels, such as oil and coal, for power. When this happens, the fuel reacts with oxygen in the air to create carbon dioxide. A growing human population and rising demand may see industries maintain or even increase emissions despite the known threats.

#### Emptier oceans

Plankton and fish populations may be affected, while numbers of some kinds of jellyfish that are tolerant of more acidic and warmer waters may rise.

#### **Growing grasses**

Seagrasses absorb carbon dioxide, so may help to combat ocean acidification.

#### **Broken reefs**

Coral reefs may be damaged beyond repair by bleaching and acidification. This makes them unable to build their skeletons, meaning that they can no longer support such a rich abundance of life.

#### **Dying corals**

Warmer waters cause coral bleaching, as stressed corals expel the tiny algae that live in them and give them their vibrant colours. Without the algae to help feed them, corals may die.

#### Weakened shells

The shells and hard skeletons of sea urchins and other creatures are weakened and made more vulnerable to injury by the more acidic water.

**3** Looking ahead If fossil fuel burning continues and carbon dioxide emission rates are not lowered, the oceans could become 150 per cent more acidic by 2100. Corals, shellfish, and other hard-shelled marine species may struggle to survive. However, some soft-bodied animals, such as jellyfish, may actually thrive.

# **Ocean watch**

The oceans are under threat from pollution, climate change, and overfishing. One of the ways we can conserve the oceans for future generations is by first studying them.

The major challenge of monitoring the world's oceans is their sheer scale. Oceans cover 71 per cent of the planet's surface and can reach depths of more than 10,900 m (35,760 ft). To cover this range, researchers are increasingly turning to technology for assistance. This allows experts to collect large amounts of data from different areas and depths in the ocean and then compare this information over time to assess what changes are occurring and why.

Tower next to the tide house

monitors winds and air temperature

#### Monitoring the oceans

In order to protect and conserve the ocean, scientists are using a range of devices to gather vital information about the oceans – from anchored buoys and tide gauges to unmanned vehicles that can roam thousands of kilometres per mission. Some instruments measure the water's temperature and chemistry, whilst underwater robots monitor marine life at close hand.

#### SoFi

This soft-bodied robot that resembles a fish passes through coral reefs without disturbing the marine life. Its sensors and high-definition video cameras film and monitor the condition of shallow-water coral.

#### Tide gauge station

These scientific stations measure and record the height of the surrounding water, producing accurate records of sea levels and high and low tides. Some stations also contain sensors that measure wind and air temperature.

Side-mounted fins alter their \_\_\_\_\_ angle to help SoFi rise or fall

#### **Beach clean-ups**

Scientists are not the only people monitoring oceans and coastal communities. There are worldwide efforts to tidy up beaches, as seen by these students who are removing waste – much of it plastic bottles and shopping bags – from a beach in the Indonesian village of Ujong Blang.

#### **Shark tagging**

Individual creatures, such as this young blacktip reef shark, can be monitored by fitting a tag to their body. Tags communicate with satellites to track the location, direction, and depth of the shark so that researchers can learn more about its migrating, feeding, and breeding habits.




#### Satellite sensing

Satellites are used to monitor the ocean surface. They measure the heat energy emitted from the ocean, and this data can be gathered to build up global sea surface temperature maps that are useful in climate change research.

#### Argo float

Thousands of these temperature and salinity (salt) measuring devices form a global network. In a 10-day cycle, each float descends to a depth of up of 2,000 m (6,600 ft). When it resurfaces, it transmits its data via satellite to researchers on land.



EN LE

19



Guided by motion sensors and using sonar to detect obstacles in its path, Boeing's Echo Voyager is an unmanned underwater vehicle (UUV). Scientists deploy it to patrol and monitor the condition of seabeds in deep waters.





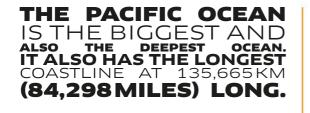


# **OCEAN MAPS**

Humans have always explored and mapped the world's oceans, but recent technology has allowed us to see and understand these vast regions as never before. From the tropical Pacific to the chilly Arctic, each of the five oceans is home to unique geographical features, habitats, and creatures.

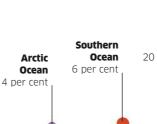
The world's oceans are one vast expanse of water stretching around the globe, divided into five main areas: the Arctic, the Atlantic, the Indian, the Pacific, and the Southern oceans. Near coastlines, parts of these can be grouped into smaller seas – bodies of water usually partially surrounded by land.



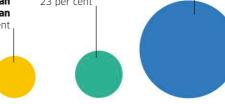


#### **Ocean areas**

Stretching from east Asia to the west coast of the Americas, the Pacific Ocean takes up the majority of the ocean surface. The other oceans cover smaller areas.







**Pacific Ocean** 

ocean surface

47 per cent of the



# **190** Ocean maps • ARCTIC OCEAN




# Arctic Ocean

North

Lving around the North Pole and virtually surrounded by the continents of North America and Eurasia, the Arctic Ocean is the smallest of the world's oceans. In winter it freezes over to create a vast sheet of floating ice.

> The ocean floor is expanding at the Gakkel Ridge, near the North Pole, where tectonic plates are pulling apart. The ridge is flanked by deep ocean, surrounded by shallow shelves extending from the continents, which are dotted with islands. Most of these islands are connected by sea ice in winter, but the ice melts away in summer to leave a relatively small - and shrinking - area of ice around the North Pole.



Lena Delta Six huge rivers pour fresh water into the Arctic Ocean - the Mackenzie, Yukon, Ob, Yenisei, Kolvma, and the Lena (seen here from space as it flows into the Laptev sea). These rivers make the Arctic the least salty of the world's oceans.

Arctic islands The ocean is dotted with islands such as Novava Zemlva. Svalbard, the Queen Elizabeth Islands, Baffin Island, and Greenland (left). Rocky and icebound, vegetation on these

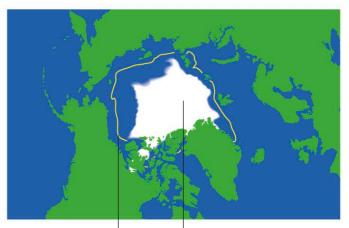
islands is sparse.

#### Icebergs

Off Greenland, icebergs are formed from glaciers that have flowed from the land to the coast. In Baffin Bay icebergs drift south with the Labrador Current, down the Davis Strait and into the North Atlantic where they are a threat to shipping.

#### **Shrinking ice**

Climate change has raised the annual average air temperature over the Arctic Ocean by 3°C (5.4°F) since 1970. This is making winter sea ice thinner and less likely to form at all. In summer it melts faster, leaving a smaller area of ice in the far north. It may not be long before all the Arctic sea ice melts away in summer, leaving open water at the North Pole.



A colder past Sea ice once extended this far in summer.

**Melting** away The white area shows the sea ice in September 2019.

Top of the world



In 1958, the nuclear submarine USS Nautilus made the first voyage across the North Pole underneath the pack ice. More recently, similar nuclear submarines have been able to surface through the ice at the pole.

#### **Moving waters**

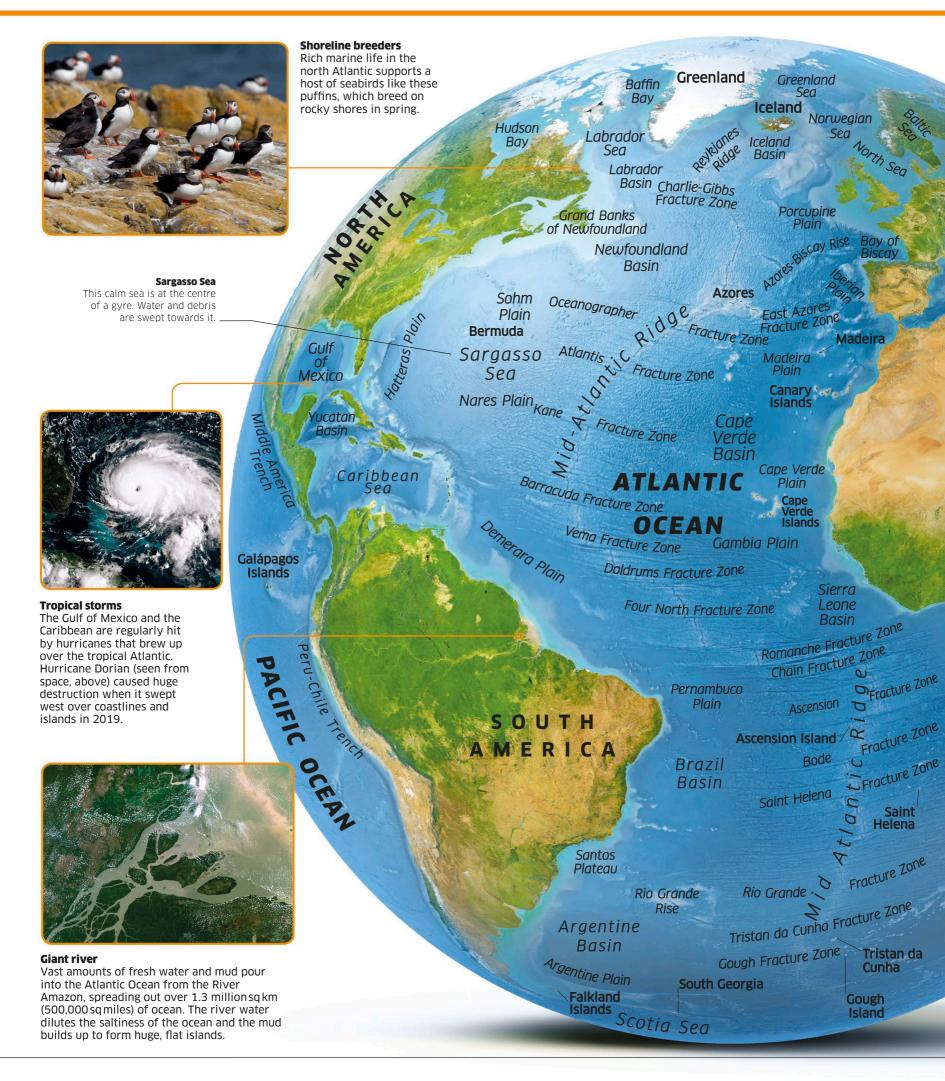
Polar winds blowing from the east drive an ocean current clockwise around the central Arctic Ocean, as well as the cold Transpolar Drift current that diverges around Greenland. Currents also flow in the opposite direction along continental shores. The currents carry sea ice across the North Pole and south to warmer waters where it melts.

Cold current



# **192** Ocean maps • ATLANTIC OCEAN

**16,000** km (10,000 miles) - the length of the Mid-Atlantic Ridge, the longest mountain range on Earth.



#### **ATLANTIC OCEAN**

Black

Area: 106,400,000 sq km (41,100,000 sq miles)

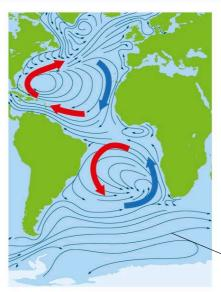
Average depth: 3,300 m (10,830 ft)

Deepest point: 8,605 m (28,230 ft)

# Atlantic Ocean

Extending from the icy fringes of the Arctic to the Southern Ocean around Antarctica, the vast Atlantic is the world's second-biggest ocean – and it is getting bigger every year.

The Atlantic Ocean originated as a rift that opened up through an ancient supercontinent some 180 million years ago, during the age of the dinosaurs. The ocean floor is still expanding from the rift, steadily pushing the Americas further away from Europe and Africa. Molten rock from below Earth's crust has risen up through the rift to form the volcanic Mid-Atlantic Ridge, which snakes north to south through the entire ocean.




#### **Swirling gyres**

Ocean water swirls around the north and south Atlantic in huge current systems called "gyres" that flow clockwise in the north and anticlockwise in the south. They drive westward-flowing currents that carry warm water away from the tropics. Cold parts of gyres (shown here in blue) help to cool the tropics, while warm parts of gyres (red) carry heat to cooler regions. Water and floating debris are pushed towards the calm centres of the gyres.

 The narrow arrows indicate the direction of individual currents

#### **Puerto Rico Trench**

There are only a few areas where the ocean floor of the Atlantic is being destroyed in deep ocean trenches. The main site is the Puerto Rico Trench, where the ocean floor grinds beneath the edge of the Caribbean Plate. This activity has fuelled the eruption of volcanoes, which have formed the islands of the Lesser Antilles, such as Montserrat (right).



**Oceanic Iceland** 

The Mid-Atlantic Ridge is made up of a chain of volcanoes under the water. In the far north an unusually active section called the Reykjanes Ridge breaks the ocean surface to form Iceland. The ridge passes through the middle of Iceland, dotting the landscape with active volcanoes. As a result, much of Iceland's landscape (left) is formed from dark basalt, a type of volcanic rock.



EUROPE

# AFRICA

Guinea Gulf Basin Guinea Gulf of Guinea The shape of the gulf is similar to the corresponding coastline of South America – evidence of the ancient

continental rift.

Mediterranean Sea One of six seas linked

to the Atlantic, the

Mediterranean is

almost completely

surrounded by land

Angola Basin

walvis Rido

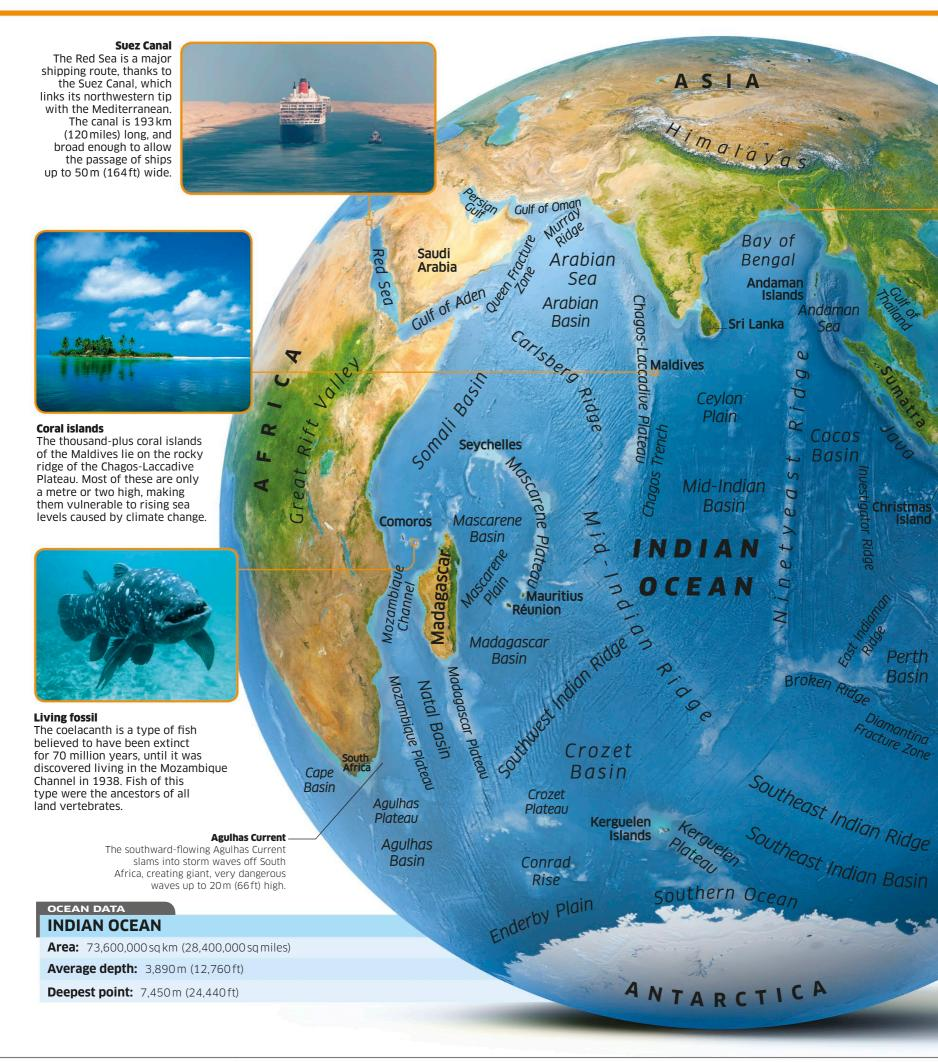


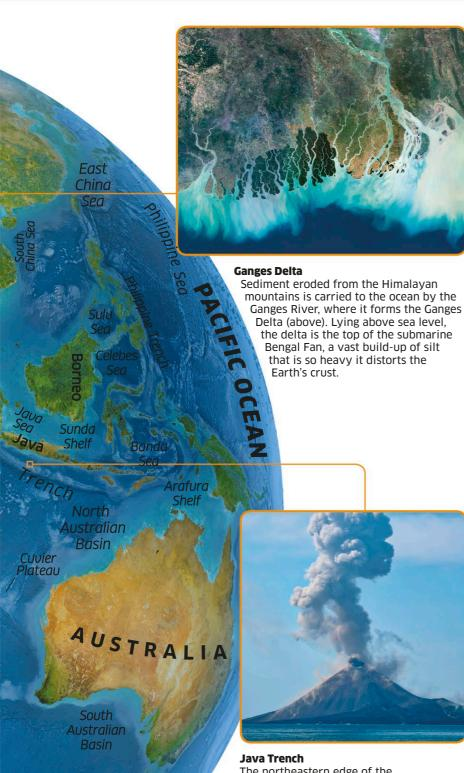
#### Skeleton Coast

The cold Benguela Current in the Atlantic flows north past southwest Africa, chilling the air over the ocean. This causes fogs that strip the air of moisture, creating the coastal Namib Desert and the barren shores of what is called the Skeleton Coast. Here, the wrecks of ships that have run into rocks in the fog are strewn along the coast.

## **194** Ocean maps • INDIAN OCEAN

million sq km (386,000 sq miles) - the area of ocean floor covered by the gigantic Bengal Fan, to the south of the Ganges Delta.

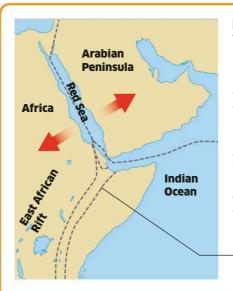




# Indian Ocean

Lying to the south of Asia, the Indian Ocean is the warmest of the world's five oceans. Its temperature has dramatic effects on the climates of nearby countries.

The open waters of tropical oceans usually have relatively little marine life, because the warm surface water does not mix with the nutrient-rich water below. But strong monsoon winds in the northern Indian Ocean drive currents that drag nutrients to the surface, fuelling the growth of plankton that support a wealth of fish and other life. River water flowing out of Asia also carries vast amounts of mineral-rich sediment into the Bay of Bengal, creating a rich marine ecosystem.



#### **Expanding seas**

The floor of the Indian Ocean is expanding where tectonic plates in the Earth's crust are pulling apart. Along the line of the rift a mid-ocean ridge has formed. This ridge extends north into the Red Sea, where it is pushing Arabia away from Africa, making the Red Sea grow wider every year. The Red Sea Rift is also linked to the East African Rift, which is ripping Africa apart.

The dotted line shows the location of the rifts

#### **Monsoon rain**

In summer, hot, dry air over the lands of Asia draws moist air from the Indian Ocean. Huge rain clouds form, spilling torrential rain over the land that often causes flooding (pictured right). In winter, cool air sinks over Asia and pushes dry air southwards, reversing the wind system and causing droughts.





The low-lying Ganges Delta is vulnerable to storm surges driven by tropical cyclones that sweep north up the funnel-shaped Bay of Bengal. In 2008, Cyclone Nargis caused catastrophic flooding in this way.

**Cyclone chaos** 

The northeastern edge of the ocean floor is grinding beneath Asia, creating the deep Java Trench. This is one of the world's most active volcanic and earthquake zones, creating volcanoes like Krakatoa (pictured above) and triggering the catastrophic 2004 Asian tsunami.

#### **Cold frontier**

The cold waters of the Antarctic Circumpolar Current – the largest current that swirls around Antarctica – mark the southern boundary of the Indian Ocean. **1.6** million sq km (600,000 sq miles) – the size of the Great Pacific Garbage Patch, a patch of floating debris that is almost three times the size of France.



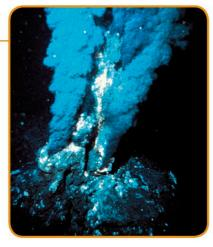






#### **Galápagos Islands**

Although these volcanic islands lie on the equator, they are swept by the cold waters of the Peru Current. These waters are rich in nutrients that support plankton, fish, seabirds, and other wildlife such as this seaweedeating Galápagos marine iguana.



#### **Black smoker**

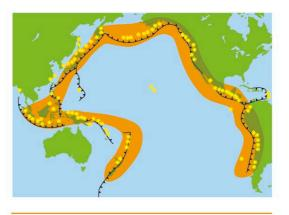
The East Pacific Rise is a fast-spreading mid-ocean ridge dotted with underwater hot springs known as black smokers (see pp.64–65), which gush superheated, mineral-rich water into the cold, dark ocean depths. The smokers support amazing communities of organisms that get all their energy from the chemicals in the water, instead of from sunlight.

#### Kelp forests

Extensive submerged forests of giant kelp – a type of seaweed (see pp.74-75) – line the cooler coastal waters of North and South America, which are rich in nutrients. With fronds growing up to 50 m (164 ft) from the seabed to the surface, they are home to a wide variety of animals, including fish, sea lions, and sea otters.

#### **Pacific Ring of Fire**

The Pacific is shrinking because the ocean floor is being destroyed at the edges, where it is slipping beneath other plates making up Earth's crust. This process – called subduction – has created a ring of deep ocean trenches all around the outer edges of the Pacific from New Zealand to Chile. Along these subduction zones are at least 450 volcanoes, which surround the ocean and form the "Pacific Ring of Fire".



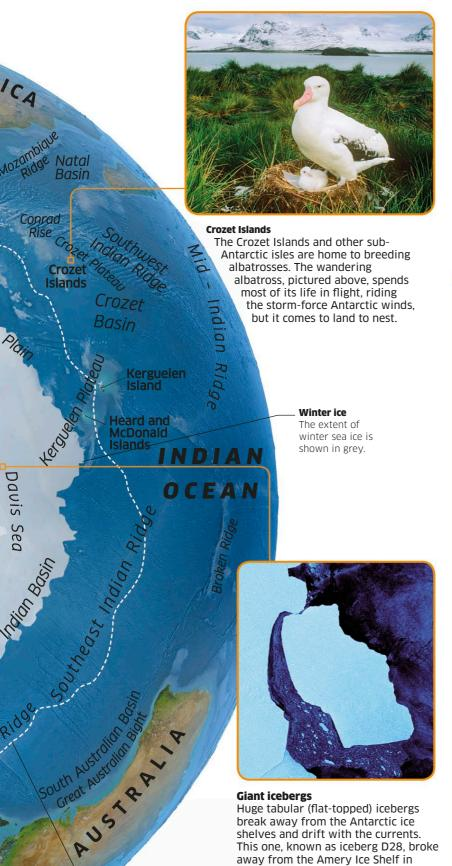
#### **Hotspot volcanoes**

Most volcanoes occur near plate boundaries. However, the ocean floor of the Pacific is also dotted with isolated volcanoes that have erupted over hotspots beneath Earth's crust. Hotspots are fixed spots in the mantle where magma is especially hot. Movement of the crust over these hotspots creates chains of volcanic islands and submerged seamounts. The longest, the Emperor Seamount Chain, which includes the Hawaiian Islands, stretches 6,000 km (3,730 miles).



0 million cubic km (7.2 million cubic miles) - the volume of water contained in the Antarctic ice sheet.





break away from the Antarctic ice shelves and drift with the currents. This one, known as iceberg D28, broke away from the Amery Ice Shelf in 2019. Seen here from space, it had an area of 1,632 sq km (630 sq miles).

#### Antarctic Convergence

The white dotted line marks the boundary of the ocean at the Antarctic Convergence.

# Southern Ocean

The Southern Ocean. which surrounds the frozen Antarctic continent, is the stormiest, iciest, most hostile ocean on Earth. vet it abounds with marine life.

Apart from the shores of Antarctica, the Southern Ocean has no obvious boundaries. Its northern frontier is the Antarctic Convergence, where the cold Antarctic Circumpolar Current sinks beneath the warmer waters of the south Pacific, south Atlantic, and south Indian oceans. The boundary is not visible, but it is obvious to anyone heading south on a ship, as the temperature suddenly drops from about 6°C (43°F) to near freezing point.



#### **Food-rich waters**

The Antarctic Circumpolar Current flows east around the continent. At its inner boundary, close to Antarctica itself, deep, nutrientrich water is drawn to the surface from near the ocean floor. The nutrients fuel the growth of clouds of microscopic algae. These in turn feed vast pinkish swarms of krill the staple prev of penguins. crabeater seals, and baleen whales.

#### Frozen ocean

When the air over the Southern Ocean chills down with the onset of winter, the sea starts to freeze over. By September, sea ice covers some 18 million sq km (7 million sq miles) - more than the area of Antarctica itself. In spring the sea ice starts to melt away, shrinking to less than 2.6 million sg km (1 million sg miles) in February.



Sea ice extent in September

#### **Drowned continent**

The continent of Antarctica lies beneath vast ice sheets, up to 4 km (2.5 miles) thick at their deepest parts. These continental ice sheets are made of fresh water - in fact they contain around 70 per cent of all the fresh water on Earth. Much of the bedrock beneath lies below sea level, so if there was no ice large areas of the continent would be underwater, as this map shows.



Sea ice extent in February



# Glossary

#### ABDOMEN

In crustaceans and insects, the rear part of the body.

#### **ADAPTATION**

The way an organism becomes more suited to its environment through evolution.

#### ALGAE

Plant-like organisms that usually live in water and use energy from sunlight to make their own food. The largest algae are seaweeds, while the smallest are part of the plankton.

#### ALGAL BLOOM

A large concentration of algae in one area. Algal blooms can be harmful to other life.

#### **ANAL FIN**

A fin on the belly of a fish, just in front of its tail, used for keeping the fish stable as it swims.

#### ANTENNAE

A pair of sense organs that can detect movements and chemicals in the water.

#### AQUACULTURE

The cultivation of fish and other marine species, usually for food.

#### ARTHROPOD

An invertebrate animal with an external skeleton and jointed legs.

#### ATMOSPHERE

The air that surrounds Earth, which contains gases such as oxygen and carbon dioxide.

#### ATOLL

A ring of coral reef that surrounds a lagoon.

#### BACTERIA

Microscopic organisms that are made of only one cell.

#### BAITBALL

A tightly packed ball of small fish swimming closely together as a defence against predators.

#### BALEEN

A mesh of bristly plates in the mouths of some types of whale, used for sieving and trapping tiny food particles from seawater.

#### BEAK

In marine mammals, such as some whales and dolphins, a projecting snout similar to the beak of a bird.

#### BELL

The muscular, bag-like body of a jellyfish.

#### BIODIVERSITY

The variety of all living things found on Earth or in a particular area, measured by numbers of different species.

#### BIOLUMINESCENCE

Emitting a natural light. It is seen in animals that live in the deep, dark zones of the ocean where sunlight cannot penetrate.

#### BIVALVE

A type of mollusc, such as an oyster or a mussel, that has a shell made up of two halves joined by a hinge.

#### BLOWHOLE

The nostril on the top of the head of a cetacean, through which it breathes air at the ocean surface.

#### BLUBBER

A thick layer of fat beneath the skin of some marine mammals, including whales and seals, that provides insulation in cold oceans.

#### **BONY FISH**

A fish that has a skeleton made of bone, rather than of cartilage. Around 90 per cent of all fish in the oceans are classed as bony.

#### BRIDGE

Of a ship, the area at the front from which the ship is steered.

#### BUOY

A floating marker anchored to the seabed by a chain or cable.

#### BUOYANCY

The ability to float.

#### BYCATCH

Fish and other marine life that are caught accidentally in fishing nets cast to catch other species. Bycatch is often thrown dead or dying back into the sea.

#### CALF

The young of a whale, dolphin, or manatee.

#### CAMOUFLAGE

The ability of an organism to blend in with its environment.

#### CARAPACE

The hard upper shell of a turtle or of a crustacean such as a crab.

#### **CARBON DIOXIDE**

A gas that forms a small part of the atmosphere and is found in water in dissolved form. Some living things, such as algae and plants, can use it to make food.

#### CARCASS

The dead body of an animal.

#### CARNIVORE

An animal that eats other animals.

#### CARTILAGE

A tough, springy material that in some fish, such as sharks, forms the skeleton instead of bone. These fish are known as cartilaginous fish.

#### **CAUDAL FIN**

The fin that makes up a fish's tail.

#### CAY

A low island made of coral sand.

#### CELL

The smallest unit of life. Some organisms, such as bacteria, consist of just one cell. Larger forms of life may consist of trillions of different types of cells that perform various functions.

#### CEPHALOPOD

An animal belonging to the group of marine molluscs that includes squid, octopuses, and cuttlefish.

#### CETACEAN

A whale, dolphin, or porpoise.

#### CLIMATE

The most common weather conditions in an area over a period of time.

#### **CLIMATE CHANGE**

The process of gradual change to Earth's climate due to human activity.

#### COLONY

A group of organisms living together. A colony of tiny organisms may work together to perform the functions of one creature, such as a salp or a siphonophore. These are known as colonial animals.



#### **COMPOUND EYE**

A type of eye found in some crustaceans and most insects that is made up of many separate units, each with its own lens.

#### CONSUMER

An animal that consumes other organisms to gain energy, as opposed to producing energy itself.

#### **CONTINENTAL SHELF**

The submerged edge of a continent that lies beneath shallow coastal seas.

#### COPEPOD

Species of small crustacean, many of which are part of the ocean plankton.

#### CORE

The innermost part of a planet. Earth has a liquid outer core and a solid inner core, both made of iron and nickel.

#### CORROSION

The wearing away of an object due to substances reacting chemically.

#### COUNTERSHADING

A pattern of colouration where an animal is darker on top and lighter underneath. This means that seen from above the animal blends in with the dark water below, but seen from below it blends in with the sunlit surface.

#### CRUST

The rocky outermost layer of Earth.

#### CRUSTACEAN

An animal with a hard external skeleton and paired, jointed legs, such as a crab or shrimp.

#### CURRENT

A continually flowing path of water, usually generated by the wind.

#### CYCLONE

Also known as a hurricane or typhoon, a weather phenomenon over the oceans where high-speed winds spin round and produce heavy rain.

#### DELTA

The fan-shaped area at the mouth of a river where it meets the sea. The shape is formed by sediments carried and deposited by the river.

#### DENTICLES

Tiny scales, shaped like teeth, covering the skin of a shark. Denticles reduce the drag of water, allowing the shark to swim fast and silently.

#### DIATOM

A type of algae made of a single cell, belonging to the phytoplankton.

#### **DORSAL FIN**

A fin on a marine animal's back.

#### EARTHQUAKE

A violent shaking of the Earth produced by two tectonic plates sliding against each other at a fault.

#### **ECHOLOCATION**

A way of locating nearby objects by sending out sounds and receiving the echoes. Used by dolphins and other marine animals, and by land animals such as bats.

#### ECOSYSTEM

A community of living organisms that interact with each other and with their environment.

#### EGG

The female reproductive cell. Also the objects laid by birds, fish, and insects, which contain a developing embryo.

#### ENERGY

What all living things need to live and grow. Most gain this by either eating other organisms or from a source such as sunlight.

#### EQUATOR

The imaginary circle around the middle of Earth, dividing the planet into the Northern and Southern hemispheres (halves).

#### **EROSION**

When particles of sediment produced by eroded rock get carried away, for example by water or wind.

#### **ESTUARY**

The place where a river meets the sea.

#### **EVOLUTION**

The gradual process of change in living things between generations over millions of years.

#### EXOSKELETON

The hard external skeleton of a crustacean or insect.

#### EXTINCTION

The disappearance from Earth of the last living representative of a species.

#### FAST ICE

Sea ice that is frozen to the shore.

#### FAULT

A crack in Earth's surface where the rocks on either side have shifted in relation to each other, either upwards, downwards, or sideways. This movement can cause earthquakes.

#### FILTER-FEEDING

A method used by some whales in which they strain seawater through fringed plates in their mouths to trap small prey.

#### FISH

A large group of animals that breathe through gills and usually have bodies designed for swimming. There are three main classes of fish: bony fish, cartilaginous fish (sharks and rays), and jawless fish (lampreys).

#### FLUKE

The tail fin of a cetacean.

#### **FOOD CHAIN**

The order in which organisms, from microscopic lifeforms to top predators, pass on to each other the energy they obtain from food.

#### FOSSIL

The preserved remains or traces of once-living animals and plants. The most common fossils are bones that have been buried and changed into stone over millions of years.

#### **FOSSIL FUEL**

A substance formed from the remains of ancient organisms that burns easily to release energy. Coal, oil, and gas are fossil fuels.

#### FRACTURE ZONE

A long valley in the ocean floor, which cuts through an undersea mountain ridge where the rocks are at different depths. **FRY** Young fish.

#### GASTROPOD

One of a group of molluscs that includes snails and slugs.

#### GENERATOR

A machine that converts motion into electrical energy.

201

#### GEOLOGY

The study of Earth's rocks and their history.

#### **GILL RAKERS**

Projections from the gills of a fish, used for trapping food particles.

#### GILLS

The organs used by fish and other animals for breathing underwater.

#### GLACIER

A moving mass of ice, formed from accumulated snow. Some glaciers flow like rivers. Others are vast ice sheets such as those covering Antarctica.

#### GRAVITY

The force that attracts one object to another and prevents things floating off into space.

#### **GYRE**

A circular pattern of ocean currents.

#### HABITAT

The area where an organism naturally makes its home.

#### HAEMOGLOBIN

The oxygen-carrying substance found inside red blood cells.

#### HERBIVORE

An animal that feeds on plants.

#### HOLDFAST

The root-like structure used by seaweeds to attach themselves to a rock or the seabed.

#### HOTSPOT

A fixed point beneath Earth's surface where the mantle is particularly hot.

#### HYDRAULIC

Powered by the pressure of water.



#### HYDROTHERMAL VENT

A crack in the ocean floor from which extremely hot and chemical-rich water rises.

#### ICEBERG

A large floating fragment of ice that has broken off a glacier or ice shelf.

#### ICE FLOE

A slab of floating ice.

#### ICE SHEET

A very large mass of permanent ice that covers land.

#### **ICE SHELF**

Part of an ice sheet that extends over the ocean.

#### **INTERTIDAL ZONE**

The area on a beach between the highest and lowest points reached by the tide.

#### INVERTEBRATE

An animal without a backbone.

#### KERATIN

A tough material that makes up body parts such as the baleen plates in some whales and hair and fingernails in humans.

#### KRILL

Tiny, shrimp-like crustaceans that drift in huge numbers in the oceans and provide vital food for many marine animals.

#### LAGOON

A stretch of water almost cut off from the sea. Also refers to the shallow water inside a coral atoll.

#### LARVA

The immature form of animals that hatches from eggs.

#### LATERAL LINE

A row of sense organs running along the head and sides of a fish, which allow the fish to detect movement in the water.

#### LAVA

Molten rock from inside Earth, which is forced to the surface during a volcanic eruption.

#### LITHOSPHERE

The outer layer of Earth, made from the solid upper part of the mantle and the brittle outer crust.

#### LURE

A part of an animal's body used to attract prey, such as the luminous "fishing rod" of a deep-sea anglerfish.

#### MAGMA

Hot, liquid rock that is found beneath Earth's surface.

#### MAMMAL

One of a group of warm-blooded vertebrates, with females that feed their young with milk.

#### MANTLE

The layer of Earth between the central core and the outermost layer, the crust. Also the muscular, often cloak-like cover that protects the internal organs of a mollusc.

#### MARINE

Relating to the ocean or sea.

#### MICROPLASTICS

Very small pieces of plastic that result from the breakdown of plastic waste. These tiny particles can be very harmful to marine life.

#### MID-OCEAN RIDGE

A large chain of underwater mountains that stretches around the globe. It is longer than any mountain range on land.

#### MIGRATION

The regular, usually yearly, journey made by an animal to and from different regions to feed and breed.

#### MINERAL

A solid material occurring naturally in Earth. Most rocks are made from minerals. Minerals can be found dissolved in seawater.

#### MOLLUSC

One of a group of animals that includes slugs and snails, bivalves, and octopuses and their relatives.

#### MOLTEN

Hot and melted (in liquid form).

#### MOULT

The way an animal sheds part of its outer skin, coat, or exoskeleton. In crustaceans, the regular shedding of the hard outer skeleton (exoskeleton) to allow the animal to grow.

#### NUTRIENT

A substance essential for life to exist and grow.

#### **OCEAN BASIN**

A region lying beneath the ocean surface, which may include ridges and deep-sea trenches.

#### ORGAN

A collection of living body tissues that does a particular job. The stomach and heart are examples of organs.

#### ORGANISM

A living thing, such as a plant, animal, fungus, or bacterium.

#### OXYGEN

A gas that is present in Earth's atmosphere and is essential to life. Oxygen has no colour or smell.

#### PACK ICE

Large masses of floating sea ice not attached to the shore.

#### PARASITE

An organism that feeds on another, called the host, weakening it, and sometimes eventually killing it.

#### **PECTORAL FINS**

The front pair of fins on either side of a fish's body, which are used for steering.

#### PHOTOSYNTHESIS

The chemical process by which plants, algae, and some bacteria use carbon dioxide, water, and the energy from sunlight to make their own food.

#### PHYTOPLANKTON

Tiny organisms, for example, bacteria and plant-like algae, that drift near the surface of oceans and make their own food through photosynthesis.

#### PLANKTON

Organisms that drift in the ocean, rather than swimming against the

current. Most plankton are tiny but they exist in large numbers. They are an important source of food for bigger animals.

#### POD

A group or school of whales or dolphins.

#### **POLAR OCEANS**

The icy oceans in Earth's cold polar regions.

#### POLYP

A tiny, tube-shaped animal topped with a ring of tentacles. Many types of polyp attach themselves together in large colonies on the seabed, where they slowly form coral reefs.

#### PREDATOR

An animal that hunts other animals for food.

#### PREHISTORIC

Existing before written records.

#### PRESSURE

The force that pushes against a particular area. In the oceans, the weight of water creates strong pressure, which increases with depth.

#### **PREVAILING WIND**

Wind that blows in a particular area from a predictable direction.

#### PREY

An animal that is hunted by other animals for food.

#### PRODUCER

An organism that makes its own food using a source of energy, such as sunlight.

#### PROPULSION

The act of pushing or driving forwards.

#### REEF

A rocky ridge below the ocean made by coral, and usually found in sunlit waters near the coast.

The process by which organisms

#### REPRODUCTION

produce new offspring.

#### RESPIRATION

The chemical process within living cells that releases energy from stored food molecules. Most respiration uses oxygen, but a few organisms, such as some bacteria, can respire without using any oxygen at all.

#### RETINA

The layer of light-sensitive cells at the back of the eye.

#### RIDGE

A section of risen crust formed when two tectonic plates move away from each other.

#### RIFT

A place where two tectonic plates are pulling apart to create a crack in Earth's crust. At rifts, new crust is being created.

#### SCAVENGER

An animal that feeds on the remains of dead animals or other organic waste (waste from living organisms).

#### SCHOOL

A large number of fish that swim in a coordinated way. Also the name for a group of dolphins or porpoises.

#### SEAMOUNT

A volcano rising from the ocean floor that is not high enough to form an island.

#### SEDIMENT

Small particles of rock that are deposited by water.

#### SHOAL

A group of fish.

#### SILT

Fine particles of rock carried by water.

#### SIPHON

A fleshy tube through which a mollusc can draw in or pump out seawater. It may be used for breathing or to propel the animal along.

#### SIPHONOPHORE

A type of animal similar to a jellyfish, but made up of a drifting colony of parts working together. An example is the Portuguese man o' war.

#### SOLAR

Relating to the Sun.

#### SONAR

Short for "sound navigation and ranging". A method that uses sound waves to detect objects and measure distances underwater.

#### SPAWN

The mass of eggs and sperm released by aquatic animals such as fish when they mate.

#### SPECIES

A group of similar organisms that can interbreed and produce fertile offspring.

#### **SPERM**

Male cells of animals that fertilize female eggs, enabling them to develop into a new organism.

#### STREAMLINED

Having a shape that moves easily through water or air.

#### SUBDUCTION

When one tectonic plate moves beneath another. In areas where subduction is occurring, crust is being destroyed.

#### **SWASH**

The movement of water up the beach as a wave breaks. The movement of water back down the beach is called backwash.

#### **TECTONIC PLATE**

One of the large moving sections of Earth's uppermost layer, the lithosphere.

#### **TEMPERATE OCEAN**

Region of the ocean between the cold polar seas and the warm tropics.

#### TENTACLE

In marine animals such as jellyfish and sea anemones, a flexible extension of the body. Tentacles are used for feeling and grasping, and may contain stinging cells to stun or kill prey.

#### **TIDAL RANGE**

The difference between sea level at high and low tide.

#### TOXIN

A poisonous substance.

#### **TRANSFORM FAULT**

A zone on the seabed where two adjoining rocky plates slide past one another horizontally.

#### **TROPICAL OCEAN**

Region of the ocean around the equator. Tropical waters are warm.

#### TSUNAMI

An enormous, rapidly rising ocean wave caused by an earthquake or volcanic activity under the sea. Tsunamis travel very fast and can cause widespread devastation when they hit coastlines.

#### TURBINE

A machine turned by the force of wind or water to generate energy such as electricity.

#### UPWELLING ZONE

An area of the sea where strong currents carry cold water from the depths of the ocean to the surface.

#### VERTEBRATE

An animal with a backbone.

#### VOLCANO

An opening in Earth's crust that provides an outlet for magma (hot, molten rock) when it rises to the surface.

#### WATER VAPOUR

Water in the form of gas, produced during the natural cycle of evaporation. The vapour rises from the oceans and other water sources such as rivers, moving up into the atmosphere where it cools to form clouds and falls again as rain.

#### WEATHERING

When wind, water, or air break down rock into smaller pieces.

#### ZOOPLANKTON

Tiny animals that together with microscopic plant-like organisms make up the masses of plankton that float in the oceans.

#### ZOOXANTHELLAE

The algae that live inside the tissues of corals and some other marine organisms.

# Index

Page numbers in **bold** type refer to main entries

# A

abalone 113 abrasion 115 abyssal plain 16 acid rain 178 acidification, ocean 165, 182, 183 Agulhas current 96, 194 air pollution 178 air sacs, walrus 150 aircraft carriers 177 albatrosses 137. 199 black-browed 158 wandering **54-5** algae 36, 37, 121, 137, 199 blooms 37, 178 coral reefs 98, 99, 100, 102, 119 food chains 34 open ocean 32 polar oceans 140, 141 shallow seas 72 Amazon River 192 Amery Ice Shelf 199 ammonites 15 Amundsen, Roald 190 anchovies 35 anemone fish, Clark's 104-5 anemones 107 bubble tip 104-5 Edwardsiella andrillae 141 giant green 113 angelfish, regal 98 angler fish 90 Anomalocaris 14 Antarctic 69, 136, 138, 198-9 Antarctic Circumpolar Current 195, 199 Antarctic Convergence 199 Antarctic Peninsula 198 antifreeze proteins 142 aquaculture 170-1 arches 115 Arcophoca 15 Arctic 69, 136, 138 Arctic Ocean 13, 136, 188-9, 190-1 Atlantic Ocean 188-9, 192-3 formation of 12 widening of 13, 193 atmosphere 10, 11, 182 atolls 18, 73, 119 attrition 115 auk. little 159 autonomous underwater vehicles (AUVs) 185

avocet, American 133 axis, Earth's 136

# B

backwash 25, 111 bacteria 33, 36, 58, 64, 65, 125 Baffin Bay 136, 191 Baffin Island 191 baitballs 96-7 baleen whales 144, 199 Baltic Sea 37, 165 Barents Sea 137 barnacles 28, 29 gooseneck 113 barracuda, great 46-7 barreleye fish 59 barrier reefs 18, 73 basalt 193 battle clam 127 beaches 118-19 clean-ups 165, 184 formation 111 Bengal, Bay of 195 Bengal Fan 195 Benguela current 96, 193 benthos 33 Bering Strait 190 bills, wandering albatross 54 bioluminescence 43, **58-9**, 62 birds coastal birds 132-3 polar seabirds 137, 158-9 seabird colonies 130-1 black smokers 65, 164, 197 blooms, algal 37, 178 blowholes dolphins 50, 51 narwhal 146 blubber, narwhal 147 blue whale 144-5 boats see ships bony fish 47 booby, brown 118 Botanical Beach (Canada) 112-13 brain coral 98, 99 breakers 24, 25, 110 breathing dolphins 50, 51 narwhals 146 seals 140, 155 breeding colonies 137, 192, 198, 199 breeding grounds 56, 68, 69 brinicles 140, 141 bristlemouth, tan 63 buoys 185

burrfish, striped 103 butterfly fish, longnose 98

# C

cables, underwater 165 calcium carbonate 98, 99, 119 Cambrian Explosion 14 Cameron, James 66 camouflage 33, 59 cuttlefish 78 flowery flounder 88 canyons, submarine 16 Capitella worm 126 carapaces 121 carbon capture 76 carbon dioxide 11, 34, 64, 75, 76 climate change 182-3 cargo ships 107, 165 Caribbean 192 Caribbean Plate 193 cartilage 15, 93, 94 catshark, chain 95 caves 114 cays 118-19 cephalofoil 92 cetaceans 52-3 Chagos-Laccadive Plateau 194 Challenger Deep 66-7 charr, Arctic 143 chemicals 64, 65 toxic 178 chimaera, elephant 48 chromis 98 clams battle 127 giant white 65 razor 126 cleaner shrimp 100 cleaner wrasse 100-1 client species 100-1 cliffs erosion 114-15 seabird colonies 130-1 climate currents and 22, 193 polar regions 136 climate change 76, 138, 152, 155, 165, **182-3**, 184 polar regions 137, 191 clingfish emerald 77 rocksucker 91 clouds 9, 11, 26, 27 coastal crabs 120-1, 126 coastal defences 111 coastline

changing 111, **114-15** disappearing 111 coccolithophores 36 cockle, common 127 cod, Atlantic 91 coelacanths 194 West Indian Ocean 49 cold seeps 33 colossal squid 60-1 comb jelly, iridescent 42 communication coral reefs 73 dolphins 50 narwhal 146 orca 149 sperm whale 60 walrus 150 communications cables 165 compound eyes 83 conch, queen 76 conservation 165, **184-5** construction industry 164 container ships 165, 176-7 continental crust 16, 17, 19 continental shelf 16, 72 continents 10, 12-13 copepods 36, 137 Arctic 143 coral 73, 98, 99, 107 coral atolls 18, 73, 118 coral bleaching 99, 182 coral cays 118-19 coral islands 20, 194 coral reefs 98-9 atolls 18, 73, 118 climate change 165, 182-3 coral cays 118-19 life 12, 19, 100, 102-5 South Pacific 196 tropical seas 72 types 73 cordgrass 126, 127 core, Earth's 10 cormorants, pelagic 132 corrosion 115 counter-illumination 33, 58 countershading 33, 92, 148 courtship 38 cowrie, tiger 81 crabs Christmas Island red 120 coastal 120-1 coconut 120 common shore 126 fiddler 125 hermit 119 light-blue soldier 120 marine 84-5 painted ghost 120 purple shore 112

Sally Lightfoot 121 sand bubbler 120 sand fiddler 120 snow 143 white vent 65 Cretaceous Period 15 crocodile, saltwater 124 Crozet Islands 199 cruise ships 165, 177 crust, Earth's 10, 12, 18, 19,64 crustaceans 82-3, 84-5, 120-21 currents 22-3 Arctic Ocean 191 and climate 183 coral cays 119 ice-powered 139 Indian Ocean 194, 195 and migration patterns 96 Southern Ocean 199 cuttlefish common 78-9 flambovant 81 cyanobacteria 36, 37 cyclones, tropical 26-7, 195

# D

Davis Strait 191 deep water currents 22 Deepsea Challenger 66-7 defence bioluminescence 58 camouflage 33, 59, 78, 88 clubs 83 ink 81 spines 75, 90, 94, 99 spitting 121 stings 42 venom 99 deforestation 182 depth zones 32 diatoms 37, 137, 141 dinosaurs 15 diving 106, 107, 165 depths 66 dolphinfish, common 49 dolphins common bottlenose 52 hourglass 52 long-beaked common 96, 97 orca 148-9 short-beaked common 50-1 drilling for oil 166-7 droughts 195 duck, Fuegian steamer 133 dunes 111

205

#### Ε

Earth, formation of oceans 10-13 earthquakes 17, 26, 27, 195 East African Rift 195 East Pacific Rise 197 Echo Voyager 185 echolocation 60, 146, 149 ecosystems, pollution of 178 eels cusk 65 European 69 gulper 62 manytooth conger 90 moray 99 sharptail 76 spotted garden 90 eggs 37, 122-3 eider, king 159 electrical sensors 92, 93 electricity generation 116, 168-9 Emperor Seamount chain 197 end-of-life migrations 69 energy pyramid of food 34 sustainable 168-9 ephyra 40 erosion coastal 111, 114-17 volcanic islands 19 estuaries 128-9 Eurasian curlew 133 evaporation 9 evolution 14-15 eyes barreleye fish 59 cuttlefish 78 eve migration 88.89 flowery flounder 88, 89 giant manta ray 38 great barracuda 46 hammerhead shark 93 peacock mantis shrimp 82, 83 squid 61 walrus 151

### F

factories 178, 183 factory freezer trawlers 173 fast ice 139 faults 17 feeding coral 98, 99 filter 38, 80, 99, 144 *see also* hunting ferries 179 filefish, harlequin 103 filter feeding 38, 80, 99, 144 fish coral reefs 98-103 open ocean 48-9 polar oceans 142-3 prehistoric 14 seabed 90-1 fish farming 170-1 fishing 164 over-fishing 184 processing 173 stilt 174-5 trawling 172-3 fishing nets 179 fishing trawlers 172-3 flippers dolphins 51 manatees 77 narwhal 146 sea turtles 123 walrus 150 floods 183, 195 flowery flounder 88-9 flying fish, Atlantic 48 food chains 34-5 climate change 182 hydrothermal vents 64 polar oceans 137 pollution 178, 179 sunlit zone 72 food webs see food chains foraminiferans 37 fossil fuels 166, 182, 183 fossils 14, 15 freshwater 8, 199 frogfish, striated 91 frog, green tree 118

### G

Gakkel Ridge 191 Galápagos Islands 197 Ganges Delta 195 gannets Cape 97 northern 131 gas, natural 164, 166 gas pipelines 165, 179 Geba estuary 128-9 gill rakers 39, 94 gills giant manta ray 38, 39 great barracuda 46 great hammerhead 93 coastal crabs 121 glaciers 139, 183 global ocean conveyor 22-3 global warming 138

gliding, wandering albatross 55 gravity 28, 29 Great Barrier Reef 118, 196 green sea turtle 76, **122-3** greenhouse effect 183 greenhouse gases 182 Greenland 191 groupers Atlantic goliath 102 tomato 100 groynes 111 guillemots black 130, 131 Brünnich's 159 Guinea, Gulf of 193 Gulf stream 23 gulls ivory 159 laughing 133 silver 29 gyres 22, 23, 56, 193

# Η

habitats 12 Arctic Ocean 190 Atlantic Ocean 192 Indian Ocean 195 loss of 165 open ocean 33 Pacific Ocean 196, 197 polar oceans 136, 137 shallow seas 73 Southern Ocean 199 hadal zone 32 hagfish 34 halibut, Atlantic 91 hammerhead shark, great 92-3 Hawaiian Islands 197 headlands 114 heat mapping 9 heliotropium 118 herons black 133 blue 113 herring, Atlantic 49 holdfast 75 horseshoe crab 86-7 hotspot volcanoes 197 hotspots 18, 19 hovercraft 176 Hudson Bay 136 human impact 13, 164-5 pollution 178-9 hunting bioluminescence 58

hammerhead shark 92

narwhal 146, 147

orca 148 peacock mantis shrimp 82, 83 penguins 156 polar bear 154-5 walrus 150 hurricanes 26, 165, 183, 192, 196 *see also* cyclones hydrothermal vents 33, **64-5** hydrozoan, rocket 42

# ibis, Australian 28

ice 8. 10. 136. 165 Ice Ages 11, 190 ice caps 11, 137, 183, 191 ice floes 138, 148 ice sheets 165, 199 ice shelves 138, 198, 199 icebergs 138, 139, 191, 199 icefish 142 Iceland 193 Indian Ocean 13, 188-9, 194-5 ink, cuttlefish 78 inland seas 8 intertidal zone 28-9, 112-13, 120, 127 invertebrates coral reefs 98, 102 migration 68 open ocean 42-3 sandy shores 118 islands 16, 18-19 Arctic 191 coral 18, 20, 73, 118 estuaries 128 fragments of supercontinent 20 isopods 142 gnathiids 101 giant 62, 140

jack-up vessels 168 Java Trench 195 jaws blue whale 114 great barracuda 46 viperfish 58 jellyfish Antarctic 140 box **44-5** fried egg 42 helmet 63 lion's mane 143 purple-striped **40-1** 

# K

kelp forest 72, **74-5**, 197 keratin 123, 144 Kilauea 19 kingfisher, belted 132 kittiwake, black-legged 131 Kolyma River 191 krill 137, 144, 199 Antarctic 141, 142, 144

## L

Labrador Current 191 Lady Elliot Island, Australia 118 lagoons 19 larvae crab 37 flounder 88 jellyfish 40 lateral line 97 lava 10, 18 laver spire shell 127 Lena Delta 191 life coral reefs 12, 19, 100, 102-5 first 10, 11 mass extinction 12 ocean floor 33 polar oceans 140-3 prehistoric 14-15 tidal zones 113 lifecycle, jellyfish 40 light midnight zone 32, 62-3 open oceans 32 penetration 8 sunlit zone 32.72 twilight zone 32, 58-9 limestone 37, 115, 164 Limiting Factor, DSV 66 limpets 28, 29 lithosphere 16, 18, 19 living fossils 87, 194 lugworm 126 lunar cycles 72 lures 58, 62

# M

macaque, rhesus 125 Mackenzie River 191 mackerel 33 magma 12, 16, 17, 18, 64, 197 Maldives 194 man o'war fish 49 manatee 77 manatee grass 77 mandarinfish 103 mangrove forests 110, 124-5 manta ray, giant **38-9** mantis shrimp, peacock 82-3 mantle, Earth's 16, 17, 18, 19 mantles, molluscs 78, 79, 80 mapping, ocean 17 Mariana Trench 17, 66, 196 Marine Protected Areas 165 marine snow 33 mass extinction 12, 15 Mauna Kea 19 Mediterranean Sea 13, 193 Megalodon 15 melon 146, 149 Mesozoic Era 193 metals 164 Mexico, Gulf of 192 microplastics 178 Mid-Atlantic Ridge 193 midnight zone 32, 62-3 migration 68-9 Arctic tern 68-9, 159 beluga whale 190 blue whale 145 and climate change 182 crabs 120 end-of-life 69 green sea turtles 123 sardines 96-7 seasonal 72, 92 sharks 92, 184 whales 53, 145, 190 minerals 64, 164 mining 178 mobula rays 38 molluscs 78-9, 80-1 monitoring 184-5 monsoons 195 Monterey Bay 74-5 Moon, and tides 28, 29 mountains 16, 17 mouth, blue whale 144 movement cuttlefish 79 flowery flounder 88 Mozambigue Channel 194 mudflats 126-7 mudskipper 124 murre, common 131 mussels California 112 common 127 farming 170, 171 New Zealand green-lipped 80

# N

nacelles 168, 169 Namib Desert 193 narwhal **146-7** nautilus, Palau 81 needlefish 124 nekton 33 nests, sea turtles 122 nets. trawlers 172 noddy, black 118 North Pole 136, 138, 191 nostrils hammerhead shark 93 walrus 151 wandering albatross 54 Novaya Zemlya 191 nuclear submarines 191 nuclear waste 179 nutrients and currents 22, 23 Pacific Ocean 197 polar oceans 137, 199 pollution 178 shallow seas 72

## 0

oarfish, giant 49 Ob River 191 ocean floor 16-17 life on 33 oceanic crust 16, 17, 19 octopuses 106 dumbo 63 giant Pacific 80 glass 42 mimic 81 oil pipelines 165 oil reserves 164, 166 oil rigs 166-7 oil spillage 106, 165, 178, 179 oil tankers 166, 177 opah 49 orca 148-9 osprey 133 otter trawlers 172 Ottola 14 Outer Banks, North Carolina 106, 107 overfishing 184 oxygen climate change 182 kelp 75 mangroves 125 open oceans 32 polar seas 142 seagrass 76 shallow seas 72 oystercatcher 127 pied 28 oysters 170

## Ρ

Pacific Ocean 13, 188-9, **196-7** Pacific Ring of Fire 197 pack ice 138, 139, 146, 148, 150, 152, 191 Pangaea 12 parasites 38, 100, 101 parrotfish 98, 99, 119 pebbles 115 pelicans Australian 28 Peruvian 132 penguins 137, 156-7, 199 Adélie 156-7, 198 chinstrap 157 emperor 156, 160-1 gentoo 157 jackass 96 king 156 macaroni 156 rockhopper 157 Peru Current 197 pesticides 178 petrels giant 158 snow 158 white-chinned 158 Wilson's storm 158 photophores 59 photoreceptors 83 photosynthesis 32, 34, 36, 72, 76 phytoplankton 34, 36, 72.137 pilchards (sardines) 96-7 pipefish, alligator 91 pipelines 166 plankton 32, 33, 36-7, 68, 69.144 plankton-feeders 38 plastic pollution 165, 178, 179, 180-1, 184 pleuston 33 polar bears 137, 154-5 polar ice caps 11 polar seabirds 158-9 polar summers 68, 69 pollution 165, 178-81, 184 polyps coral 72, 73, 98, 99 jellyfish 40 porpoises Dall's 52 spectacled 52 Portuguese man o' war 33, 42 Precambrian creatures 14 prehistoric life 14-15 pressure coastal erosion 115 diving 66-7 hydrothermal vents 64 midnight zone 62 oil and gas reserves 166 open oceans 32 swim bladders 47 tropical cyclones 26, 27 pteropod 143 Puerto Rico Trench 193 puffins 130 purple-striped jellyfish 40-1 pyrosomes, giant fire 43 python, Indian 124

# Q

Queen Elizabeth Islands 190, 191

## R

radar 173 ragworm 127 rail, buff-banded 119 rain 9, 10, 195 ram feeders 38 ray, giant manta 38-9 razor clam 126 Red Sea 195 reefs artificial 107 see also coral reefs research 184-5 shins 177 Reykjanes Ridge 193 ridges, underwater 17, 193, 197 rivers 8 Arctic Ocean 191 Atlantic Ocean 192 estuaries 128-9 Roatán Island 178 robots, underwater 184, 185 rock pools 112-13 rockcod, emerald 142 rockfish 74 rockweed 112 rocky coasts 110, 114-15 rogue waves 25 roots mangrove 124, 125 seagrass 77 shrubs and trees 118 Ross Ice Shelf 138, 141, 198

# S

sailfish 34 salp. chain 43 salt 8 salt expulsion crabs 121 mangroves 125 sea ice 139 salt marshes 111, 127 sampling 67, 184-5 sand construction industry 164 coral 119 sand dunes 111 sandbanks 106, 107, 128 sanderling 132 sandy plains 73 sandy shores 110, 111, 115, 118-19 sardine run 96-7

sargassum 56 satellites 184, 185 sawfish 125 sawshark, common 95 scallop, queen 80 scat 124 scavengers coastal crabs 120, 121 open ocean 33, 34 polar seabirds 159 under the ice 140, 141 schooling 96-7 scuba divers 66 sculpin, tidepool 113 sea bass 170 sea cucumbers 171 pink swimming 43 sea devil, bearded 62 sea eagle, white-bellied 118, 124 sea fans 98 sea ice 136, 138-9, 191, 199 climate change 137 predators 154-5 sea krait, yellow-lipped 102 sea lamprey 48 sea levels 13 Antarctica 199 rising 114, 165, 183 sea lion, Steller's 153 sea otter 74, 75 sea palm 112 sea pig 63 sea sacs 112 sea slugs 80, 98 blue dragon 42 sea spider, giant 140 sea turtles 121 green 76, 122-3 prehistoric 15 sea urchins 74, 75, 99 Antarctic 141 cultivation 170, 171 purple 113 sea walls 111 seabirds see birds seadragon, leafy 90 seagrass meadows 72, 73, **76-7**, 183 seahorses 76 seals 152-3 Antarctic fur 153 bearded 152 Cape fur 96 coastal colonies 137 crabeater 153, 199 harbour 74 harp 152 hooded 152 kelp forests 74 leopard 153 ribbon 152 ringed 152 Ross 152

Sargasso Sea 56-7, 69, 192

southern elephant 153 under the ice 140 Weddell 140, 141, 153 seamounts 19 search and rescue boats 176 seasons, polar 136 seaweed 28, 29, 74 corallina 113 cultivation 170, 171 sediment 16, 72, 111, 129, 195 sewage, raw 165, 178 Seychelles 20-1 sharks 94-5 angel 95 basking 94 blacktip reef 94 bronze whaler 96 bull 94 chain catshark 95 common sawshark 95 cookiecutter 95 coral reefs 98 great hammerhead 92-3 great white 95 Greenland 143 horn 94 shipwrecks 107 tagging 184 tawny nurse 94 tiger 94 whitespotted bamboo 95 whitetip reef 99 sharksucker, slender 49 shells crustaceans 82-7 hermit crabs 119 and ocean acidification 182, 183 sea turtles 123 ships 176-7, 179 aircraft carriers 177 container ships 165, 176-7 fishing trawlers 172-3 submersibles 66-7 survey 185 shipwrecks 106-7, 179 shoals 96-7 short-beaked common dolphin 50-1 shrimps anemone 84 cleaner 100 harleguin 84 mud 126 peacock mantis 82-3 snapping 103 single-celled organisms 14, 36-7 siphonophores dandelion 64 giant 43 skates blue 48 thornback 91

Skeleton Coast 193 skimmer. black 133 skin colour-changing 78-9, 88 shark 92 skuas long-tailed 159 south polar 158 smell, sense of 54, 93, 94, 155 snail. black turban 112 snapper 29 snow 9 soft-bodied animals 42-3 soldierfish 99 sonar 17 South Pole 136 South Sandwich Trench 198 Southern Ocean 13, 136, 188-9, 198-9 speed boats 176 sperm whales 60-1 spits 111 sponges 80, 98, 107 giant volcano 142 spy-hopping 148 squid 34, 140 bigfin reef 81 colossal 61 firefly 59 giant warty 54, 142 striped pyjama 81 vampire 63 sauirrelfish 99 stacks 115 starfish 140 basket star 103 crown-of thorns 102 purple 112 red cushion 77 stargazer, Atlantic 91 stilt, black-winged 133 stilt fishing 174-5 storm surges 26, 111 storms climate change 183 coastal erosion 116 hurricanes 26, 165, 183, 192.196 tropical cyclones 26-7, 196 typhoons 26, 165, 196 subduction 16 submarines 66. 177 nuclear 191 submersibles 66-7 Suez Canal 194 Sun climate change 137 solar energy 136 and tides 29 and water cycle 9 Sundarbans 124 sunfish, ocean 37 sunlight 8, 34, 36, 72, 76, 99, 140

sunlit zone 32, 72 supercontinent 20 supertankers 165 surfing 25 survey ships 185 surveying, oceanic 167 sustainable energy 168-9 Svalbard 191 swallower. black 62 swash 25 swim bladder 47 swimming style fish movements 47 flowery flounder 88 horseshoe crab 87 symbiotic relationships 105

# Ţ

tall ships 177 tectonic plates 12, 16, 17, 19, 27.195 teeth fossils 15 great barracuda 46 hammerhead sharks 93 narwhal 147 orca 149 sperm whale 61 viperfish 58 temperate waters 9, 72 temperatures climate change 182-3 Earth's 11 hot and cold seas 9 water 22, 32, 72, 99, 137, 182, 184, 185 tentacles anemones 105 coral polyps 99 cuttlefish 79 jellyfish 40, 41 squid 60, 61 tern, Arctic 68-9, 159 Tethys Ocean 13 tidal power 169 tidal zones erosion 114-15 estuaries 128-9 life in 113, 120-3 mangrove forests 124-5 mudflats 126-7 rock pools 112-13 sandy shores 118-19 seashores 110-11 tides 28-9, 118 estuaries 128 high and low 110 monitoring 184 salt marshes 127 storm surges 26 tidal migration 68, 69 tidewater glaciers 138, 139 tiger, Bengal 125 toadfish, splendid 91

tongues, blue whale 144 toothfish, Antarctic 141 Torpedo Alley 107 tourism 165 Transpolar Drift current 191 trawlers, fishing 172-3 trenches, ocean 16-17, 32, 193, 195, 196, 198 Trieste 66 triggerfish, Picasso 103 tripod fish 63 tropical cyclones see cyclones trumpetfish, Chinese 102 tsunamis 26, 27, 195 tugboats 176 tuna, yellow-finned 49 turbines 168, 169 turnstone, ruddy 118 turtle grass 76 tusks narwhal 146. 147 walrus 150, 151 twilight zone 32, 58-9 typhoons 26, 165, 196

# U

upwellings, coastal 23, 72

### V

vegetation, polar 137, 191 venus comb 81 Verde Island Passage, Philippines 180 vertical migration 68, 69 viperfish 58 volcanic food chain 64 volcanic islands **18-19**, 73, 193, 197, 198 volcanoes 10, 16, 193, 195, 197

# W

walrus 150-1 water composition of 8 ocean 8-9 origin of Earth's 10 temperatures 72, 99, 184, 185 vapour 9, 10, 11 water cycle 8, 9 water sports 165 wave power 116, 169 waves 24-5 beaches 111, 118 breakers 24, 110 coastal erosion 114-17 storm surges 26 structure 24 tsunamis 26, 27 weather

changing patterns 182 extreme 114, 165 tropical cyclones 26-7 weathering 111 wetlands 128 whales 74 baleen 144, 199 beluga 53, 190 blue **144-5** Cuvier's beaked 53, 66 humpback 53 killer 148-9 long-finned pilot 53 North Atlantic right 53 pygmy right 53 pygmy sperm 53 sperm 60-1 whaling 144 whiskers, walrus 150, 151 wind beaches 118 coastal changes 111 coastal erosion 114 and currents 22 monitoring 184 soaring flight 55 tropical cyclones 26-7 and waves 25, 110 wind farms 164, 166, 168-9 windsurfing 25 wings penguins 157 wandering albatross 54, 55 worms arrow 36 Christmas tree 102 green bomber 43 in mudflats 126, 127 Pompeii 64 ribbon 140, 141 giant tube 65 zombie 63 wrasse Carpenter's flasher 102 cleaner 100-1 wrecks see shipwrecks

# Y

yachts, racing 176 Yenisei River 191 young blue whale 145 dolphins 50-1 flounders 88 manatees 77 nurseries 72 sea turtles 122-3 seabirds 130-1 Yukon River 191

#### Ζ

zooplankton 35, 36, 137 zooxanthellae 99

# Acknowledgements

The publisher would like to thank the following people for their assistance in the preparation of this book:

Rachael Grady and Kit Lane for design assistance; Ann Baggaley, Ashwin Khurana, Georgina Palffy, and Selina Wood for editorial assistance; DTP designer Rakesh Kumar, Jackets Editorial Coordinator Priyanka Sharma, and Managing Jackets Editor Saloni Singh; Nic Dean for picture research; Hazel Beynon for proofreading; and Helen Peters for the index. Special thanks to Clive Gifford for additional text.

#### The publisher would like to thank the following for their kind permission to reproduce their photographs:

(Key: a-above; b-below/bottom; c-centre; f-far; l-left; r-right; t-top)

1 Fotolia: Strezhnev Pavel (c/ocean background). 3 Fotolia: Strezhnev Pavel (cb/ ocean background). 15 Alamy Stock Photo: Ryan M. Bolton (tr); B Christopher (tc). 20-21 Martin Harvey Photography: (c). 25 Alamy Stock Photo: James O'Sullivan (br). naturepl. com: Philip Stephen (tr). 31 Fotolia: Strezhnev Pavel (ca/sea background). 33 Dorling Kindersley: Linda Pitkin (cr/ shark). 34 Alamy Stock Photo: Paulo Oliveira (cl). NOAA: (tc). 36 Science Photo Library: Carolina Biological Supply Co, Visuals Unlimited (cl); Steve Gschmeissner (bl). 36-37 Nat Geo Image Collection: David Liittschwager (c). 37 Alamy Stock Photo: blickwinkel (cr); Underwater (tr). ESA: (br). 38 Shutterstock: Sergev Uryadnikov (tl). 39 Doug Perrine: (br). 47 Alamy Stock Photo: RDW-Underwater (bl). 48 123RF.com: Naveen kawa (clb/ size comparison). 49 Dorling Kindersley: Professor Michael M. Mincarone (tr). 50 Alamy Stock Photo: BIOSPHOTO (bl). 53 Dorling Kindersley: Harry Taylor / Natural History Museum, London (cla/size comparison). 56-57 TandemStock.com: Christian

Vizl. 59 Science Photo

Library: Michael Ready / Visuals Unlimited, Inc. (tr). 65 Ocean Networks Canada: (tr), 69 Alamy Stock Photo: Zacarias Pereira da Mata (bc). mauritius images: Alaska Stock Doug Lindstrand (tr). Nat Geo Image **Collection:** Maria Stengel (br). naturepl.com: Nick Upton (bl). 70 Fotolia: Strezhnev Pavel (cl/sea background). 73 Alamy Stock Photo: Jane Gould (cl); Seaphotoart (tl); Rasmus Loeth Petersen (clb); Scubazoo (bl). Ambient Recording GmbH / ambient.de: (cr), naturepl. com: Georgette Douwma (bc, br). 74 Alamy Stock Photo: Arterra Picture Library (clb); pzAxe (bl); Amy Cicconi (cl); ITAR-TASS News Agency (tl). 75 Alamy Stock Photo: Richard Mittleman / Gon2Foto (tr). Getty Images: Brent Durand (br); Steven Trainoff Ph.D (cr). 77 Kevin W. Conway: (br). 78 Alamy Stock Photo: Nature Picture Library (bl). naturepl. com: Alan James (cl). 79 123RF. com: tudor antonel adrian / tonv4urban (cr). 81 Dorling Kinderslev: Linda Pitkin (tc/size comparison). 83 naturepl. com: Constantinos Petrinos (br). 84 Alamy Stock Photo: Reinhard Dirscherl (cl). Dorling Kindersley: Linda Pitkin (cla). 85 Dreamstime. com: Andrey Armyagov / Cookelma (clb/size comparison). 86-87 Alamy Stock Photo: Nature Picture Library (c). 88 Alamy Stock Photo: Ethan Daniels (br); Beth Swanson (bl). 89 Alamy Stock Photo: Dennis Sabo (br). 92 Science Photo Library: Ted Kinsman (cra). 94 Alamy Stock Photo: ImageBROKER (bl/size comparison). 95 Alamy Stock Photo: dotted zebra (bc). Dorling Kindersley: Terry Goss (cr/size comparison). 99 Alamy Stock Photo: mauritius images GmbH (br); RGB Ventures (cr). 100 Alamy Stock Photo: WaterFrame (tl). Dreamstime.com: Soren Egeberg (cl). 101 Prof. Nico J. Smit: (br). 103 123RF. com: Visarute Angkatavanich / bluehand (c). 104-105 Getty Images: Reinhard Dirscherl / ullstein bild (c). 110 Alamy

Stock Photo: Bill Brooks (ca/ both); Harold Stiver (cl); Jesse Kraft (bl). 111 Alamy Stock Photo: Arterra Picture Library (bc); maisie hill (clb); Nature Picture Library (bl); blickwinkel (cb); Nikolay Mukhorin (br). 112 naturepl.com: Visuals Unlimited (tc). 113 Getty Images: ankh-fire (cr). 116-117 Shutterstock: Eduardo Sousa (c). 118 Alamy Stock Photo: Chris Ison (tl). 119 Getty Images: apomares (cr). Shane Gross: (br). 120 Alamy Stock Photo: Nature Picture Library (br). 121 123RF.com: Marek Poplawski / mark52 (tr). Shutterstock: Michael Nolan / Splashdowndirect (bc). 123 Alamy Stock Photo: Nature Picture Library (bc); Martin Strmiska (tl). 124 Alamy Stock Photo: Henry Ausloos (cla), 125 Alamy Stock Photo: EyeEm (br). Getty Images: Home-brew Films Company (bc). naturepl. com: Pete Oxford (tr). 126 Alamy Stock Photo: blickwinkel (cl). 127 Alamy Stock Photo: blickwinkel (br). 128-129 NASA: (c). 130 Alamy Stock Photo: mark Colombus (tl). 131 Alamy Stock Photo: All Canada Photos (tr); ImageBROKER (tc). Getty Images: Education Images (bc). 133 Dorling Kindersley: E. J. Peiker (cb/size comparison). 134 Fotolia: Strezhnev Pavel (cl/sea background penguin, cr/sea background algae). 136 Dreamstime.com: Aomvector (c/3 globes). NASA: Goddard Media Studios (bc, br). 137 ESA. Getty Images: Gallo Images (bl). 138 naturepl.com: Doug Allan (tl). 139 Alamy Stock Photo: blickwinkel (bl). 141 Alamy Stock Photo: Minden Pictures (tc). Andrill Project, University of Nebraska-Lincoln: (tr). 145 naturepl. com: Mark Carwardine (br). 146 Alamy Stock Photo: Minden Pictures (tl). 148 123RF. **com:** Simone Gatterwe / Smgirly (bc). 149 Alamy Stock Photo: Nature Picture Library (tr). 150 Alamy Stock Photo: Michael S. Nolan (bl); WaterFrame (tl). Dreamstime. com: Vladimir Melnik / Zanskar (cr/size comparison). 151 Alamy Stock Photo: Arterra Picture Library (tr). 153 Alamy Stock

Photo: Gianni Marchetti (bl). Dorling Kindersley: Alan Burger (cl/size comparison, tc/ size comparison). 154-155 naturepl.com: Steven Kazlowski. 156 Dorling Kindersley: Hanne Eriksen / Jens Eriksen (clb/size comparison). Dreamstime. com: Jan Martin Will (tl/size comparison) 157 123RF. com: leksele (tr/size comparison). Dreamstime. com: Eric Chen / Heartwarmer (cr/size comparison); Jan Martin Will (bc). 158 Dorling Kindersley: Hanne Eriksen / Jens Eriksen (bl/size comparison). 159 123RF. com: jager (cr/size comparison). Dreamstime. com: Luis Leamus (crb/Arctic Tern). 160-161 Nat Geo Image Collection: Paul Nicklen (c). 164 Alamy Stock Photo: Nigel Cattlin (bl); Niels Quist 2 (br). 165 Alamv Stock Photo: agefotostock (bc); Lee Rentz (br); Justin Chevallier (cb); **Global Warming Images** (crb). Getty Images: bfk92 (cla); Mint Images (clb); cmturkmen (cra). 166 Alamy Stock Photo: STOCKFOLIO® (tc). 168 Alamy Stock Photo: Martin Lüke (cl). 169 Alamy Stock Photo: Ange (tl). kollected. com: (bc). Wave Energy Scotland: Pelamis Wave Power Ltd (tr). 170 Alamy Stock Photo: WaterFrame (tr). 171 Alamy Stock Photo: agefotostock (br). 172-173 TurboSquid: 3dshtorm / Dorling Kindersley (c). 172 naturepl.com: Jeff Rotman (tl). 173 Getty Images: Universal Image Group (bl). 174-175 Magnum Photos: Stev McCurry (c). 178 Caroline Power: (bl). 179 Alamy Stock Photo: agefotostock (br); Jens Metschurat (bc). naturepl. com: Jordi Chias (tr). 180-181 Greenpeace: Noel Guevara (c). 183 Getty Images: Mario Tama (tr). NASA: Christina Koch (tc). 184 Alamy Stock Photo: Cultura Creative Ltd (bc). Getty Images: Zikri Maulana / SOPA Images / LightRocket (bl). 186 Alamy Stock Photo: Universal Images Group North America LLC (cr). Getty Images: (cl). 190 Alamy Stock Photo: mauritius

images GmbH (cla). Getty Images: The Washington Post (bl). 191 Alamy Stock Photo: NASA (cl); US Navy Photo (cr). Getty Images: Karlheinz Irlmeier (clb); Hubert Stadler (bl). 192 Alamy Stock Photo: Susan & Allan Parker (tl). Getty Images: (cl); Universal Images Group (bl). 193 Alamy Stock Photo: Jon Arnold Images (br); Lubos Paukeje (bc). 194 Alamy Stock Photo: Stock Connection Blue (cla): Guido Vermeulen-Perdaen (tl). Science Photo Library: Peter Scoones (clb). 195 Alamy Stock Photo: Eddie Gerald (br); Universal Images Group North America LLC (tl); Tjetjep Rustandi (clb): Filip Jedraszak (crb). 196 Alamy Stock Photo: ImageBROKER (cl); NG Images (tl). 197 Alamy Stock Photo: Photo Resource Hawaii (br); Jeff Rotman (tc); Science History Images (bc). naturepl. com: Tui De Roy (c). 198 Alamy Stock Photo: Martin Almqvist (tl): Michel & Gabrielle Therin-Weise (cla); Nature Picture Library (clb). 199 Alamy Stock Photo: Juniors Bildarchiv GmbH (tl): National Geographic Image Collection (ca). ESA

Cover images: Front and Back: Dreamstime.com: Allexxandar; Front: Alamy Stock Photo: Stephen Frink Collection / Masa Ushioda cb; Dreamstime. com: Andreykuzmin t/ (Ocean surface). Richard Brooks cra. Linda Bucklin c/ (Shipwreck), Valentyna Chukhlyebova cb/ (Diver), Digitalbalance clb, Taviphoto tr; Back: 123RF. com: Mike Price / mhprice clb, Willyambradberry c; Dreamstime.com: Seadam bc; Nat Geo Image Collection: Paul Nicklen cra; Spine: Alamy Stock Photo: Stephen Frink Collection / Masa Ushioda (Turtle); Dreamstime.com: Richard Brooks (School of fish)

All other images © Dorling Kindersley For further information see: www.dkimages.com